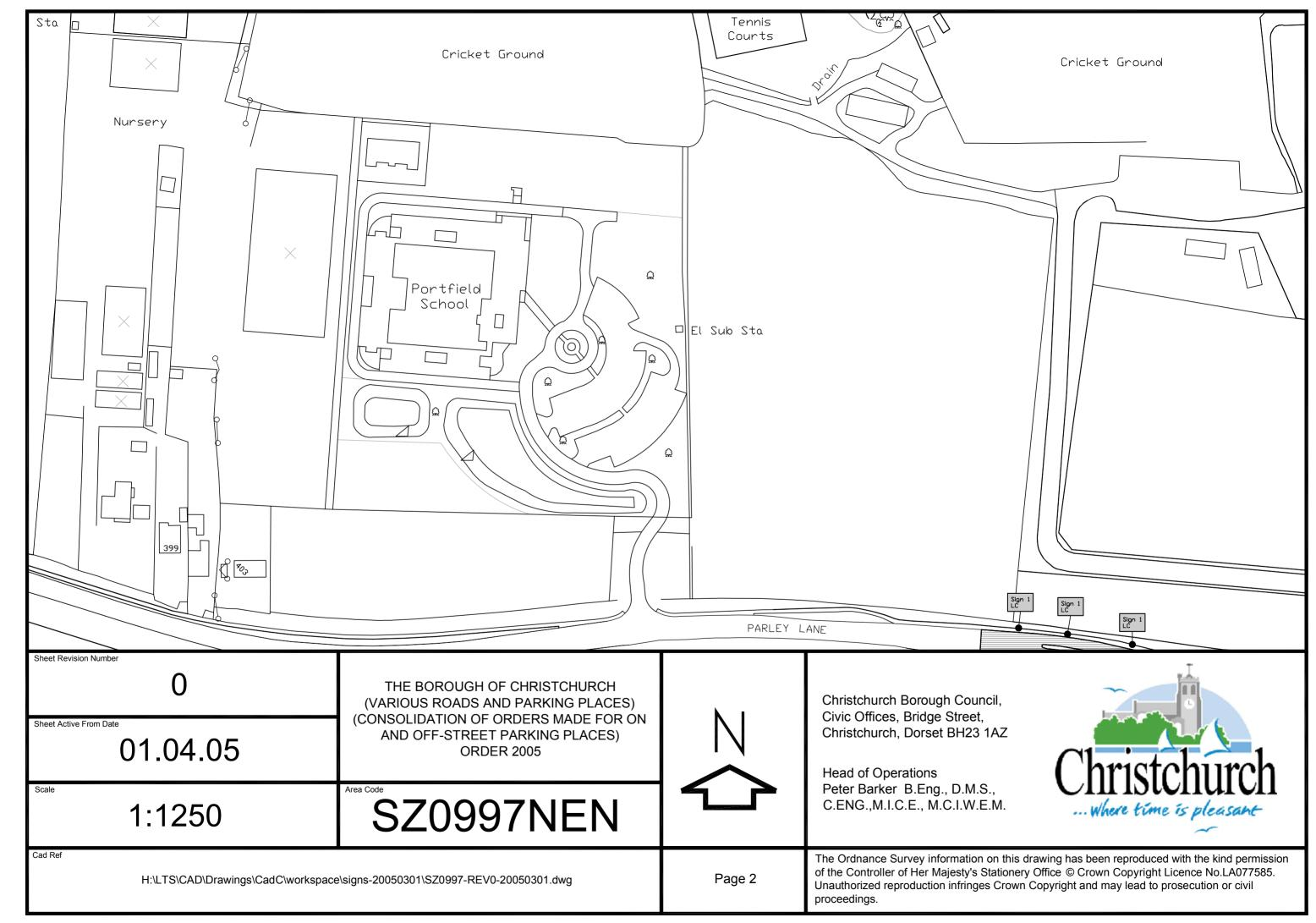
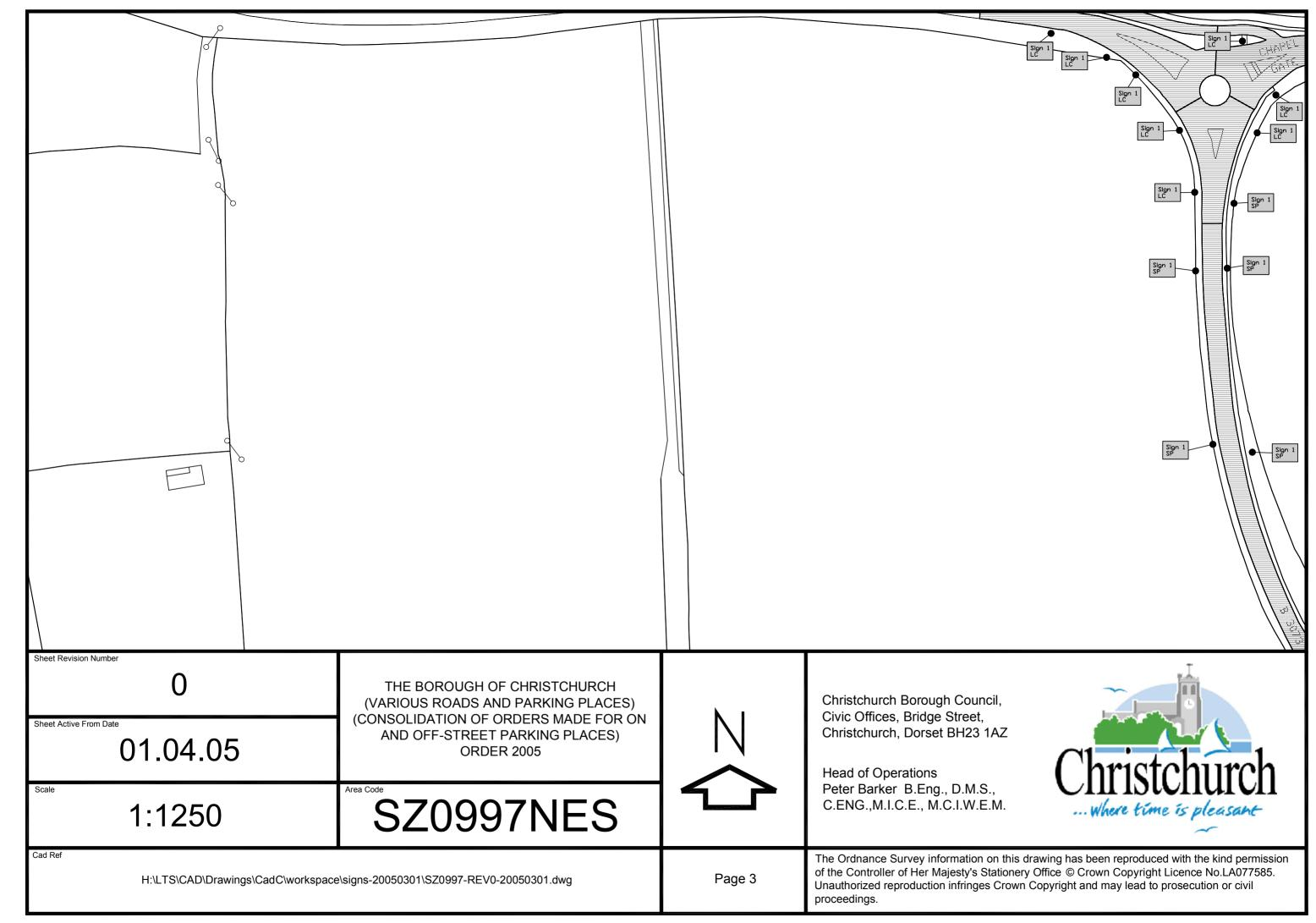
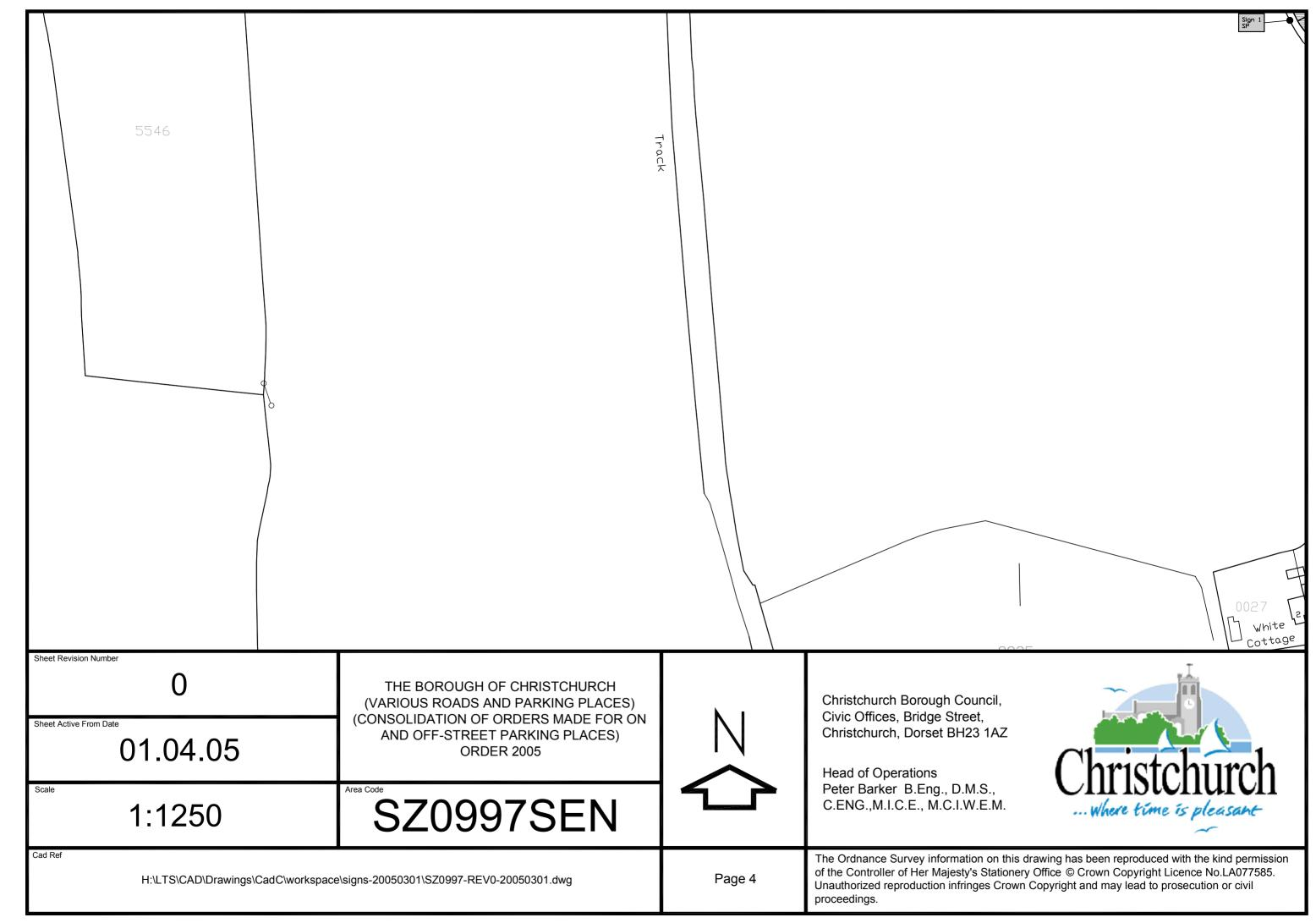


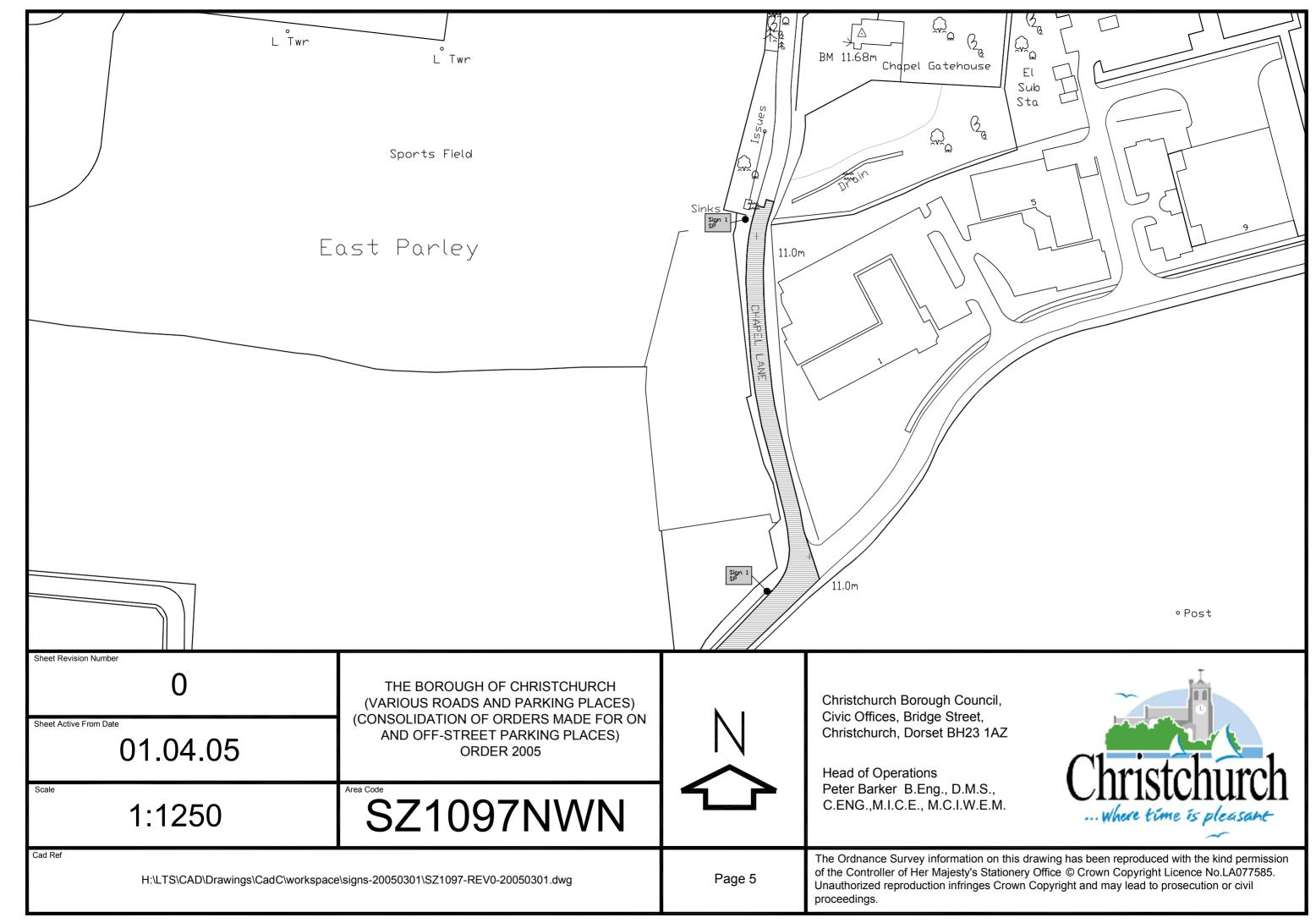
LOCATION OF WAITING RESTRICTION SIGNS

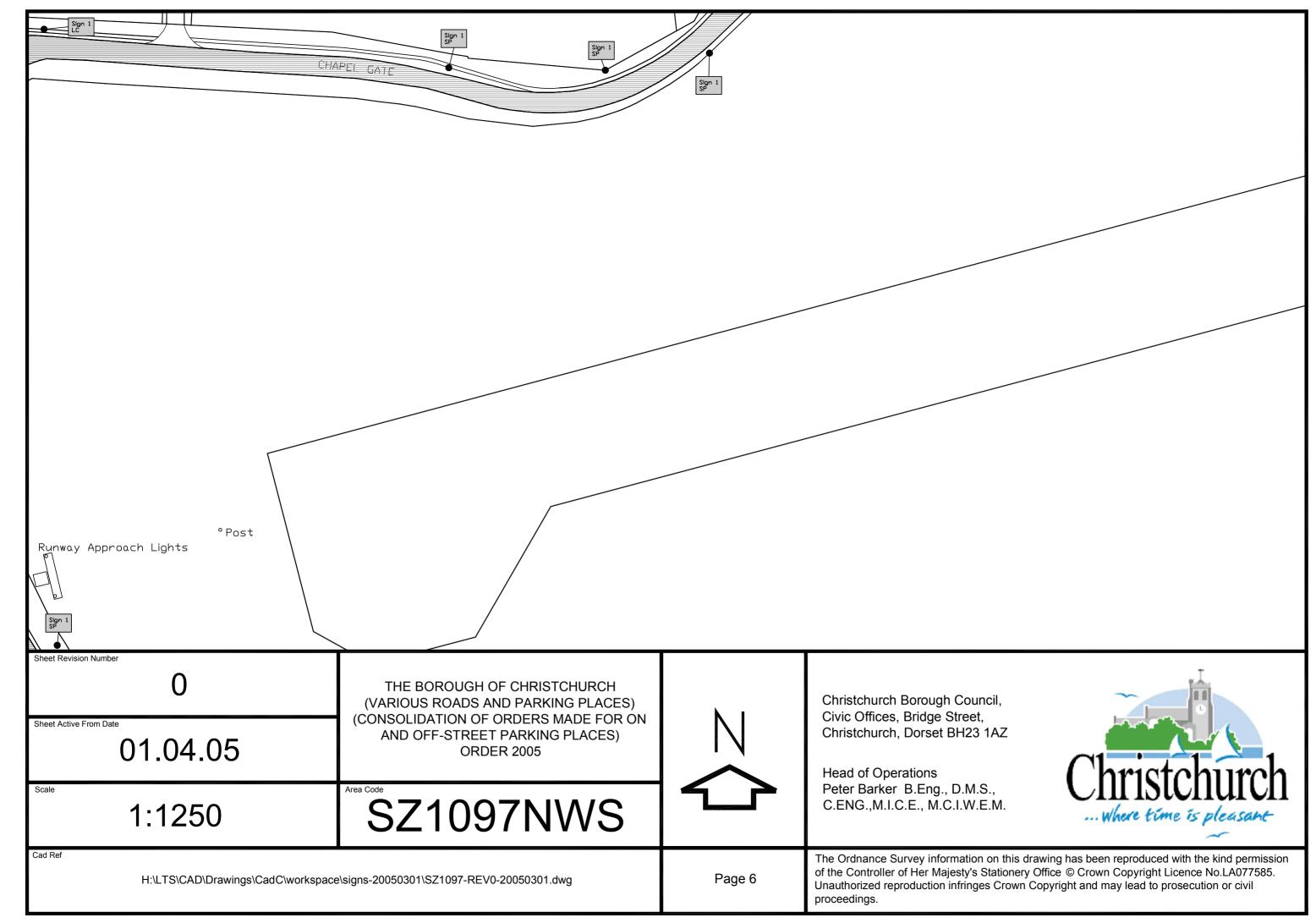
				1
	No waiting at any time			No loading
	Bus stops clearway			No waiting
	Clearway			Hackney carriage stand
	Coach Stop			Waiting limited
	Disabled parking only			Residents Only Parking
Sheet Revision Number 1 Sheet Active From Date	THE BOROUGH OF CHRISTCHURCH (VARIOUS ROADS AND PARKING PLACES) (CONSOLIDATION OF ORDERS MADE FOR ON AND OFF-STREET PARKING PLACES) ORDER 2005		Christchurch Borough Council, Civic Offices, Bridge Street, Christchurch, Dorset BH23 1AZ Head of Operations Peter Barker B.Eng., D.M.S., C.ENG.,M.I.C.E., M.C.I.W.E.M.	Christchurch Where time is pleasant
01.04.05				
n/a	KEY			
Cad Ref H:\LTS\CAD\Drawings\CadC\workspace\shadings-print-20050301.dwg		Page 1	The Ordnance Survey information on this dra of the Controller of Her Majesty's Stationery Unauthorized reproduction infringes Crown Oproceedings.	awing has been reproduced with the kind permission Office © Crown Copyright Licence No.LA077585. Copyright and may lead to prosecution or civil

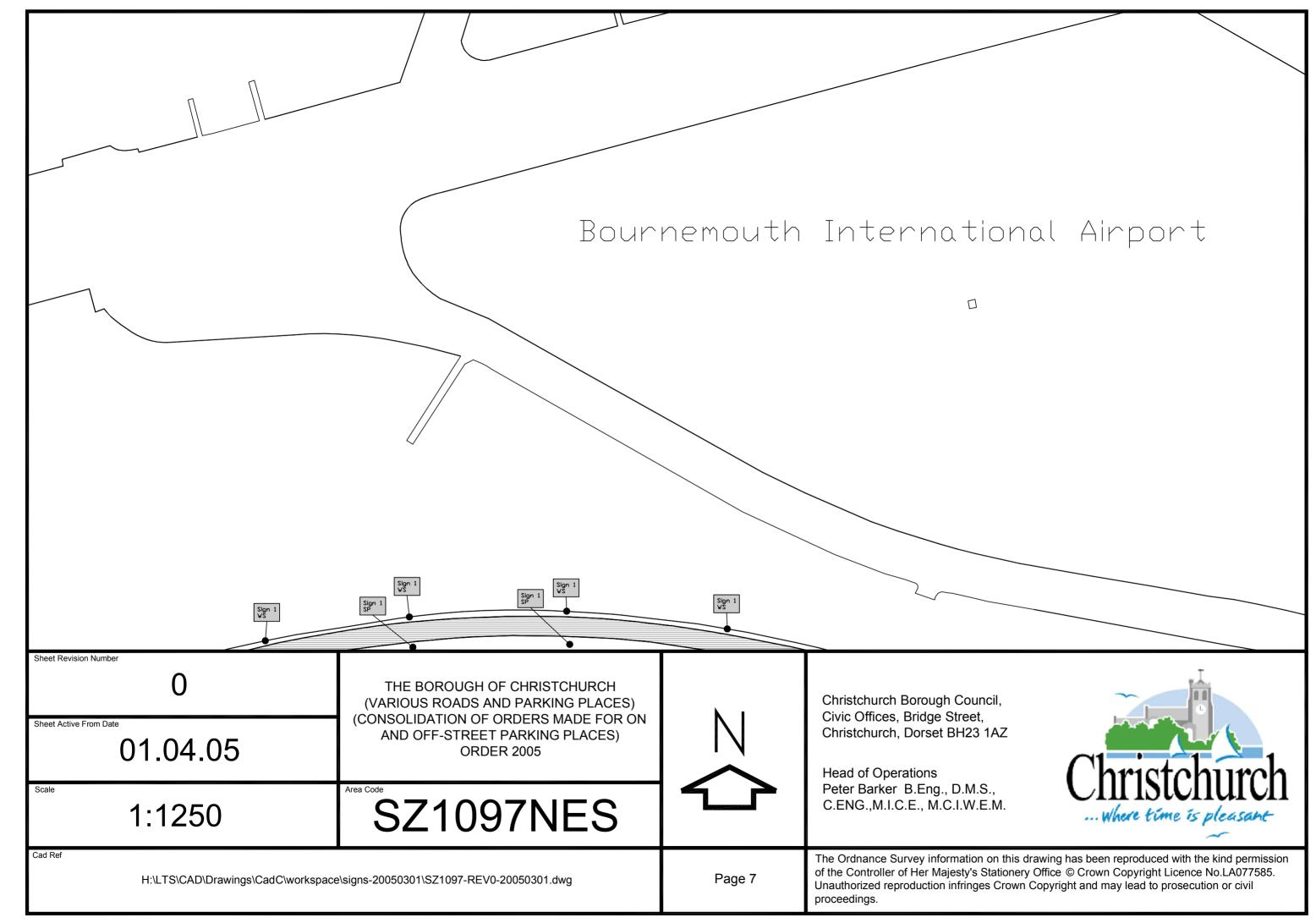


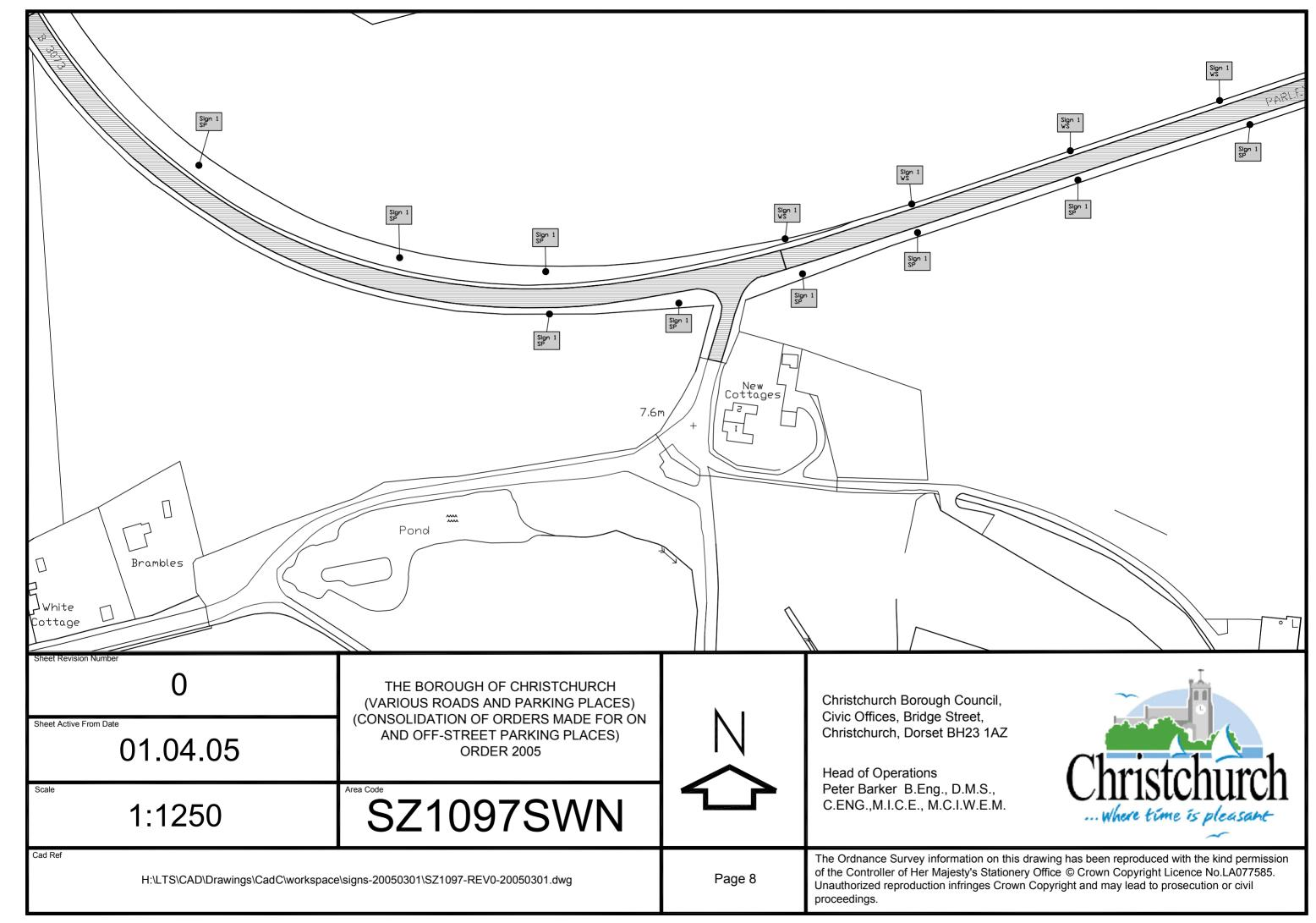


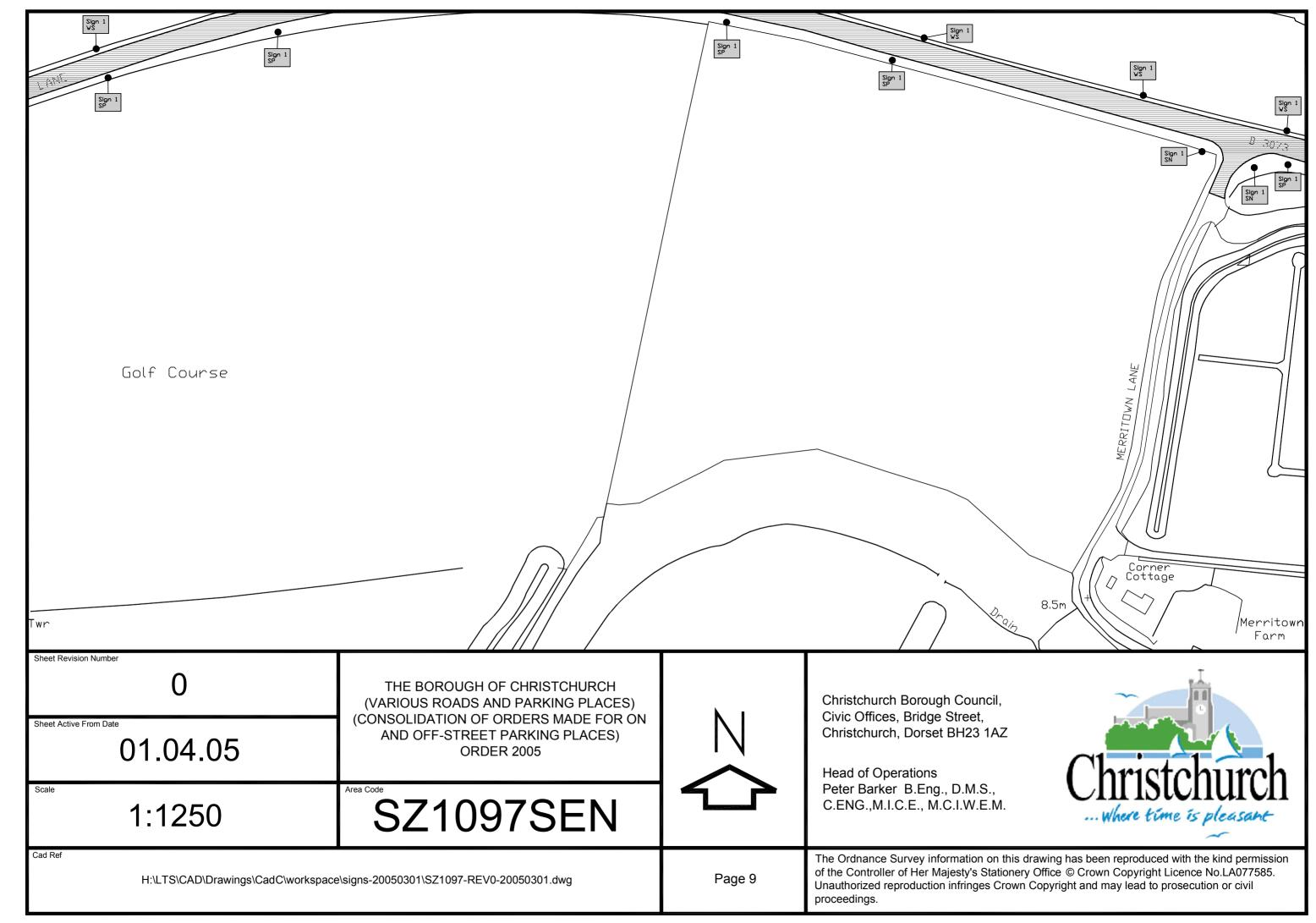


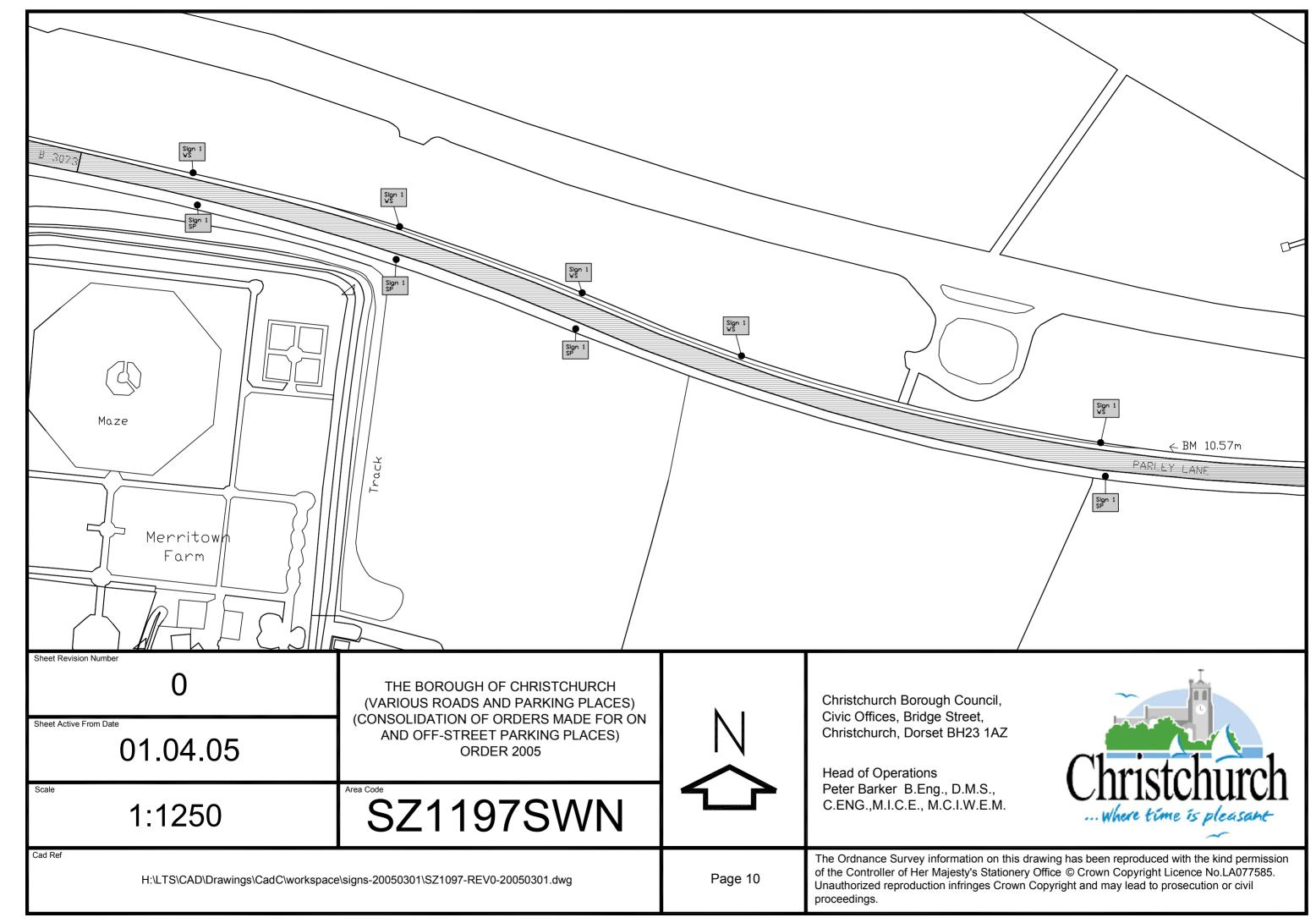


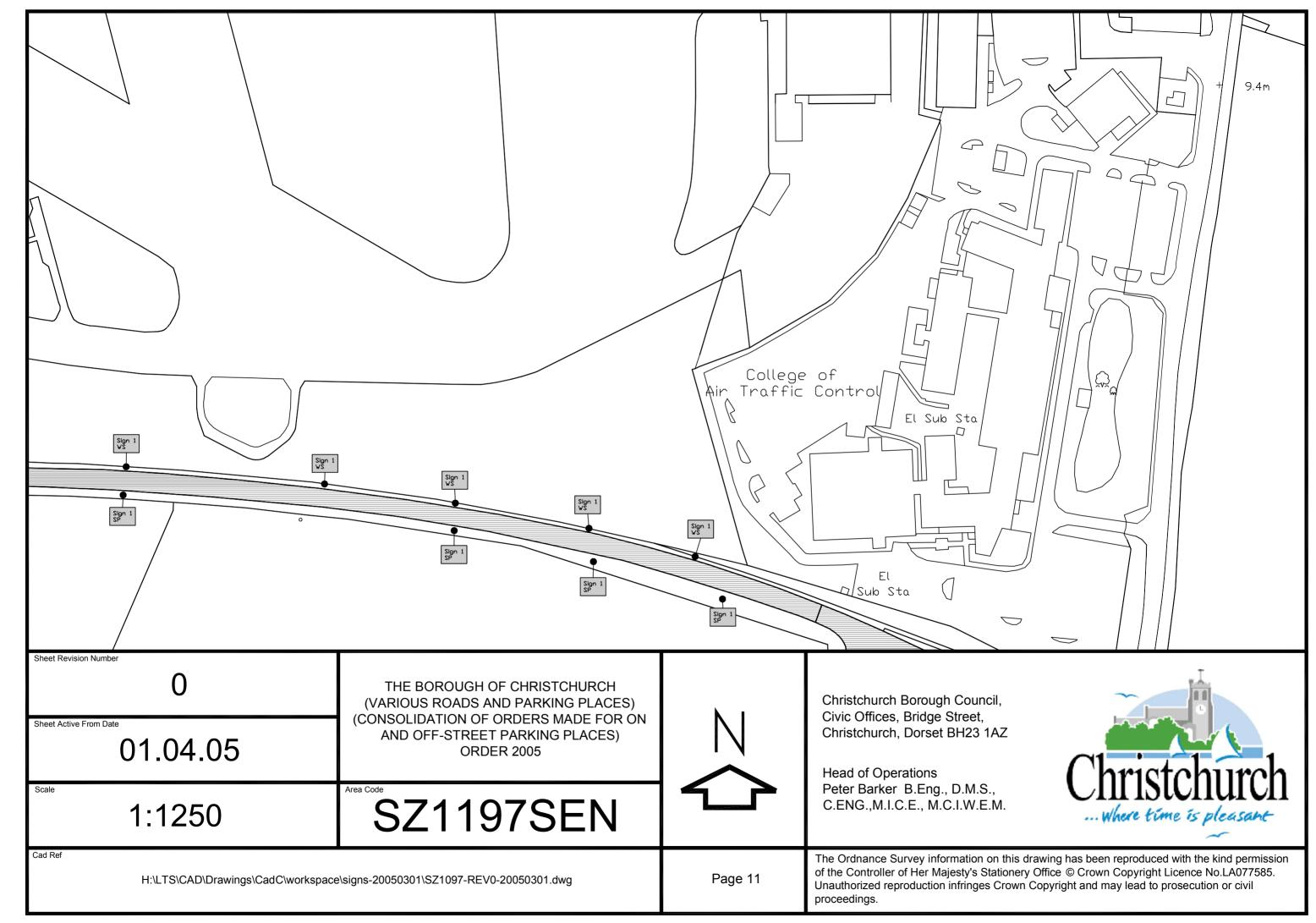


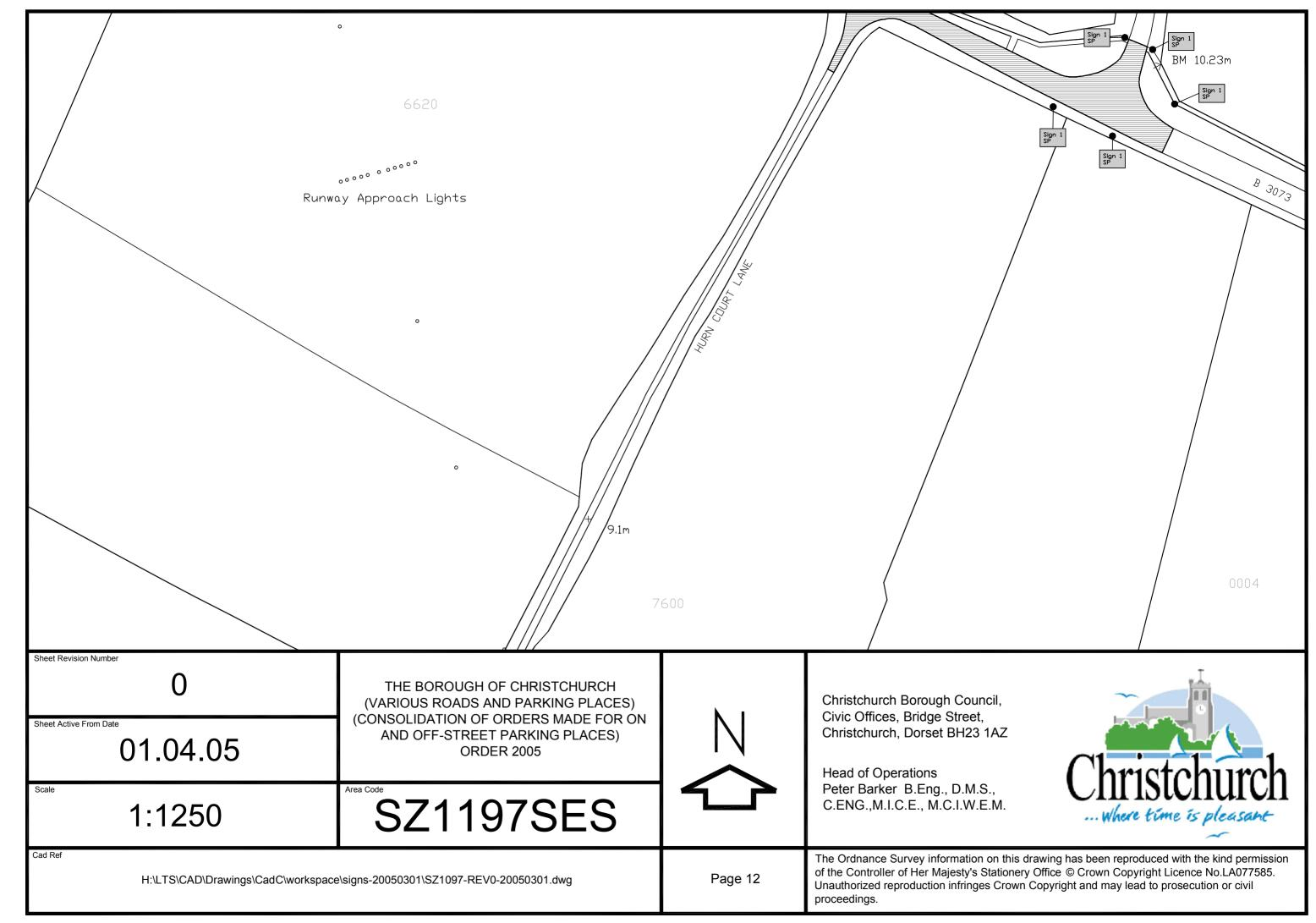


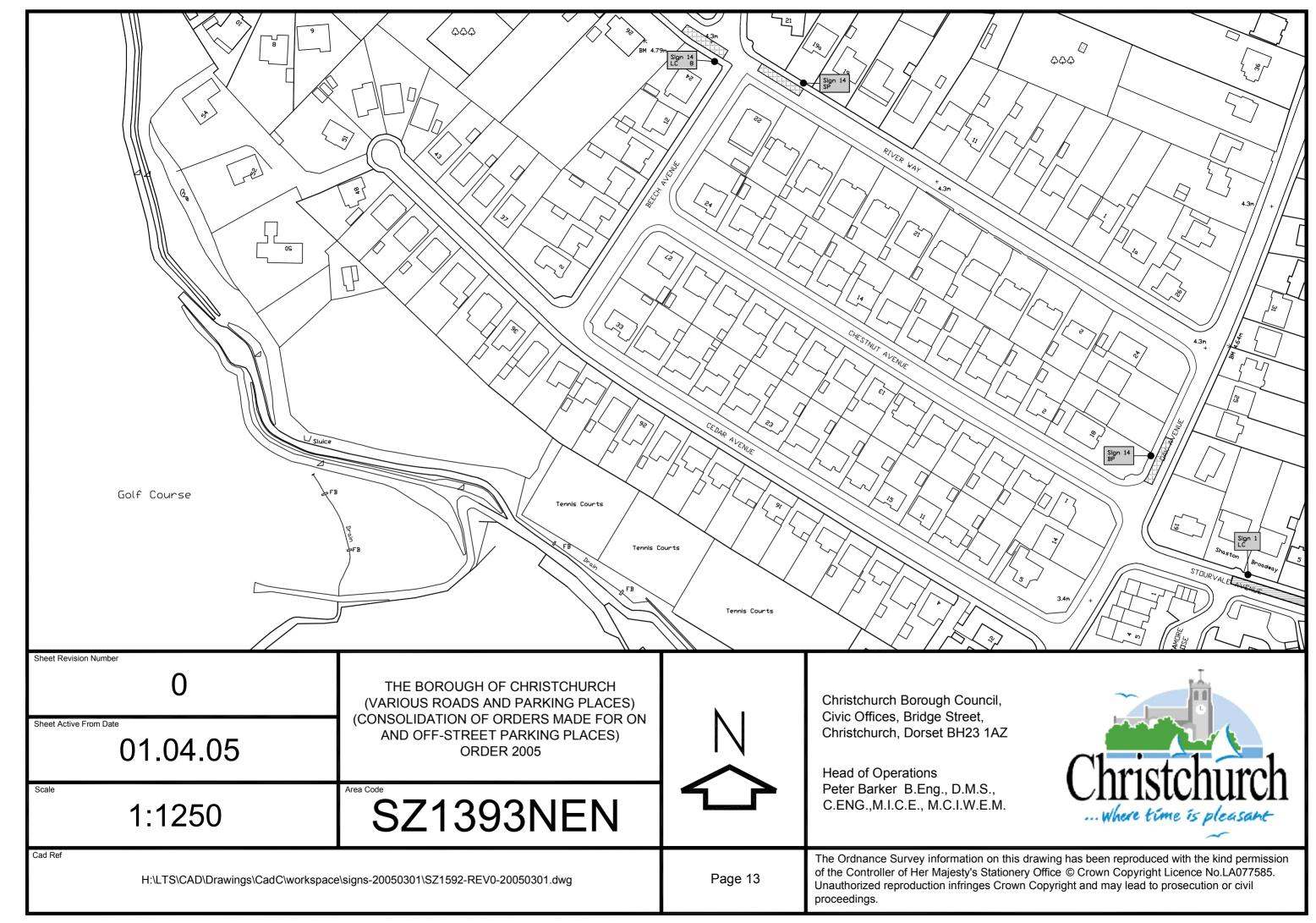


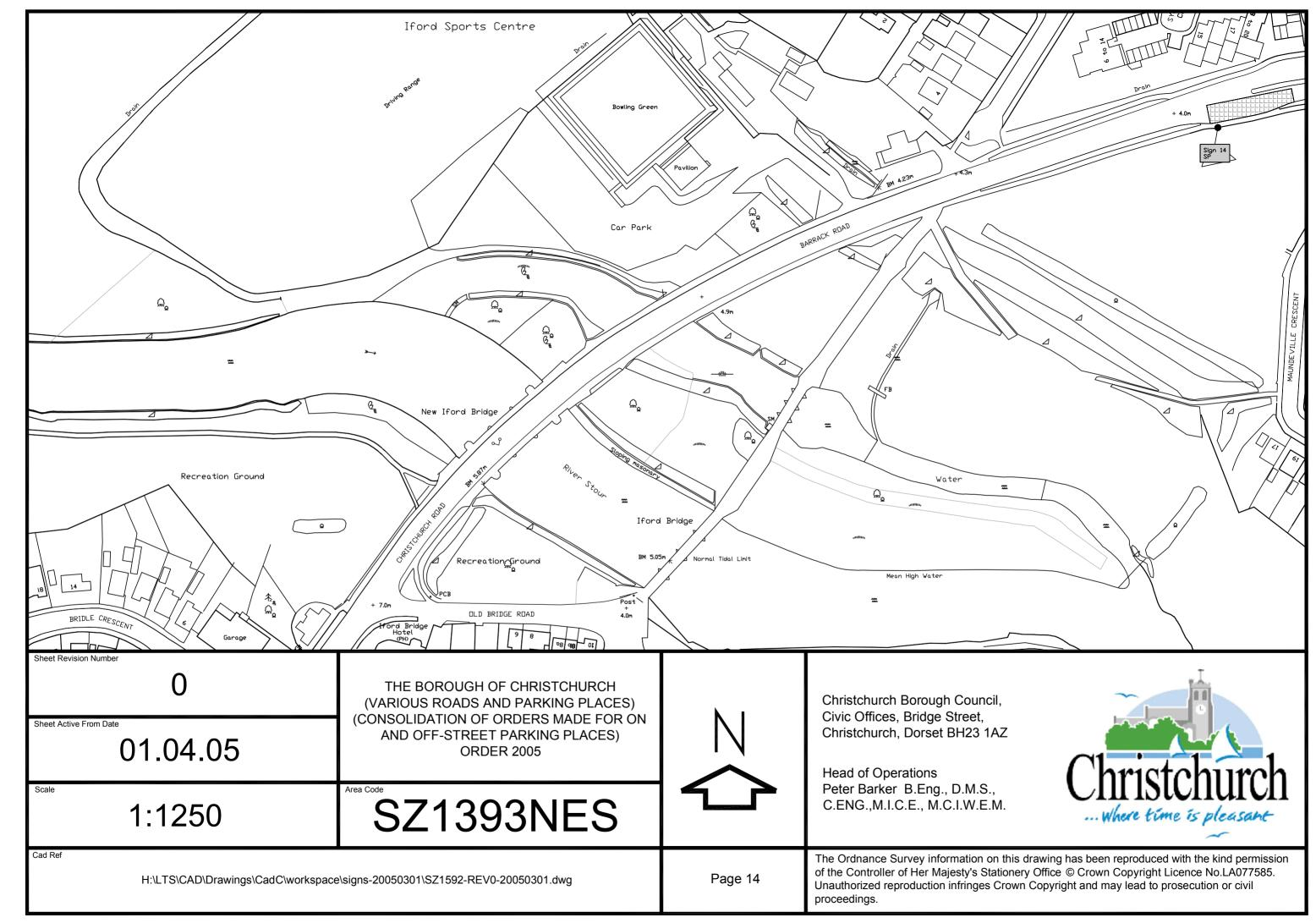


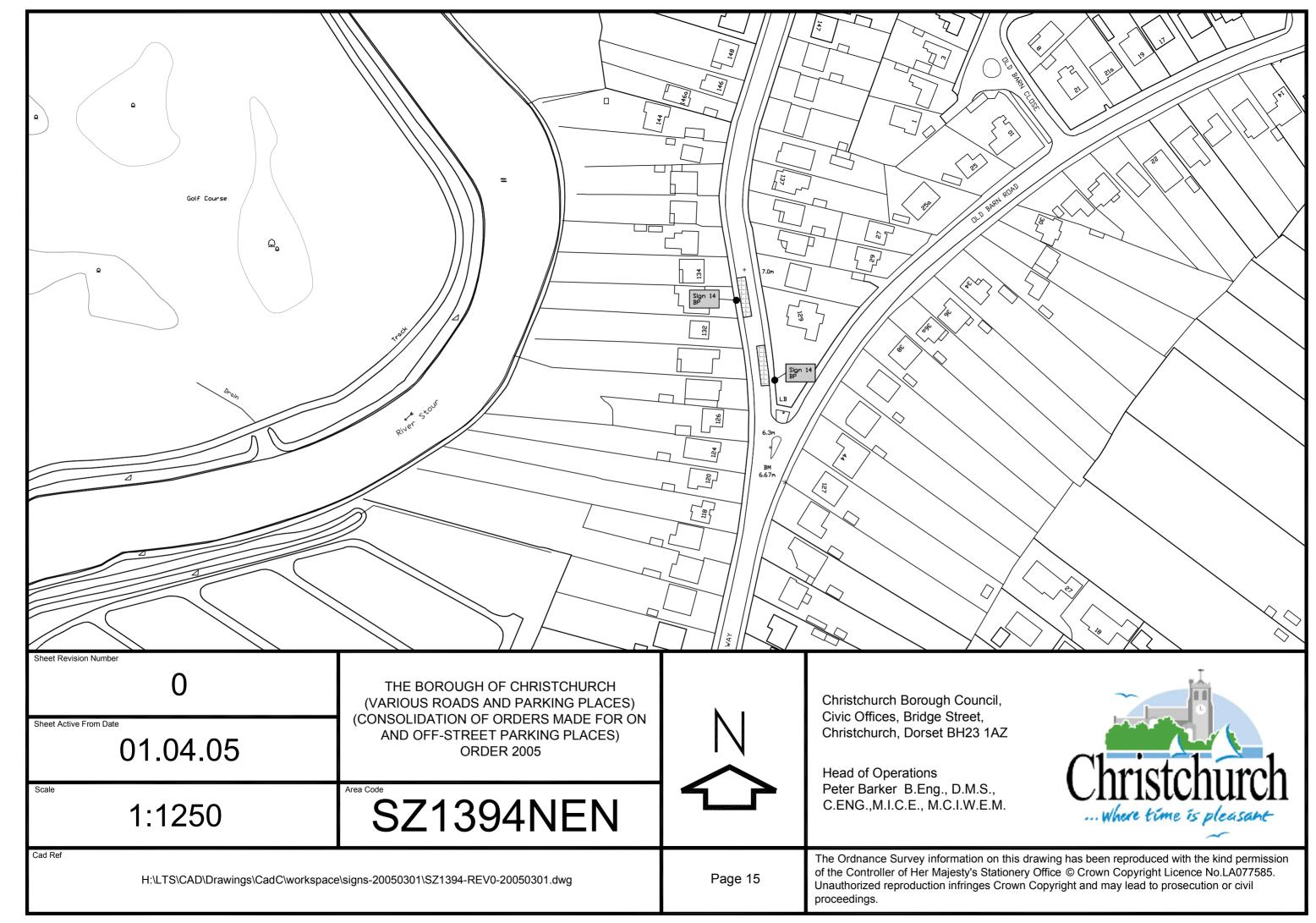


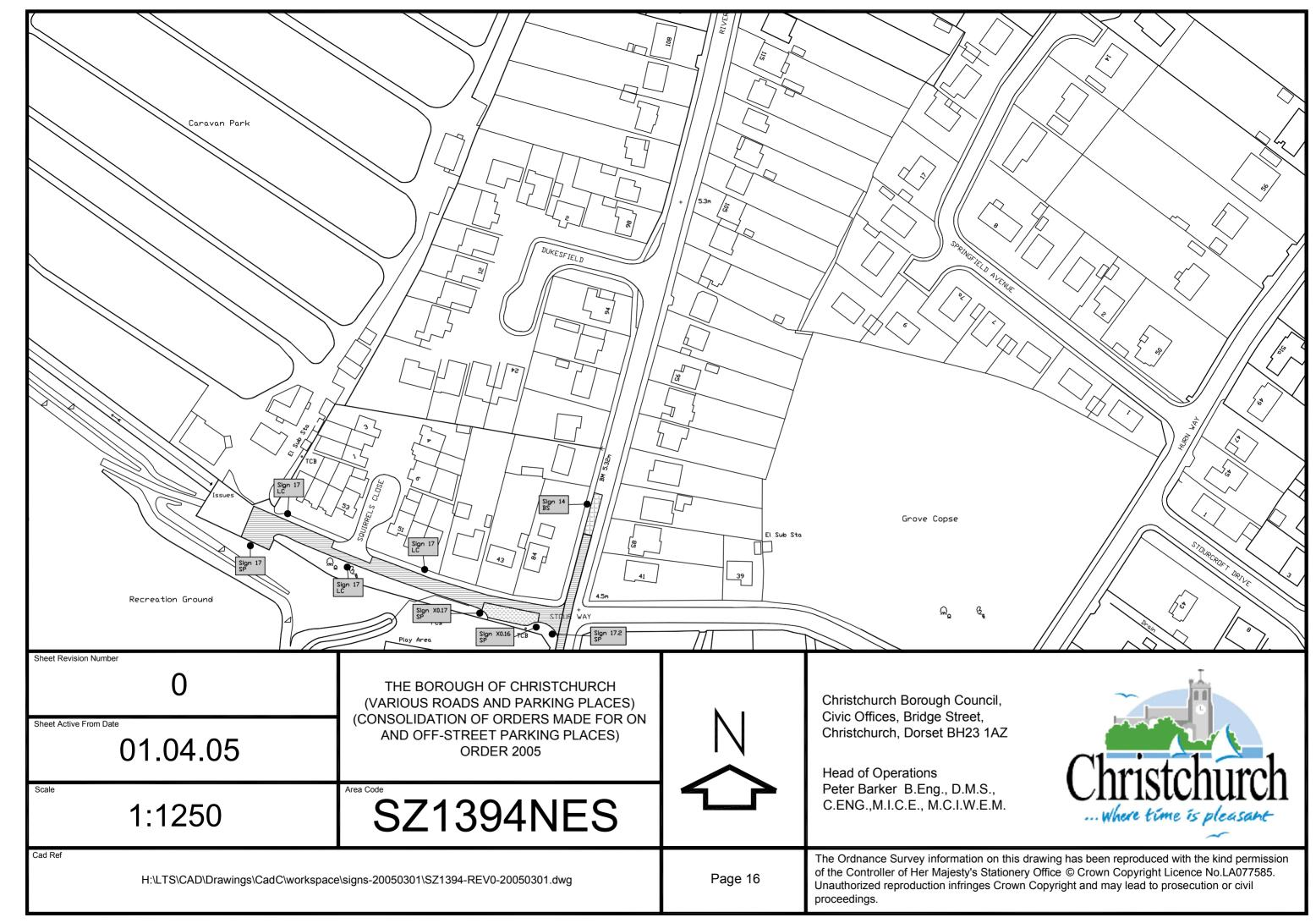


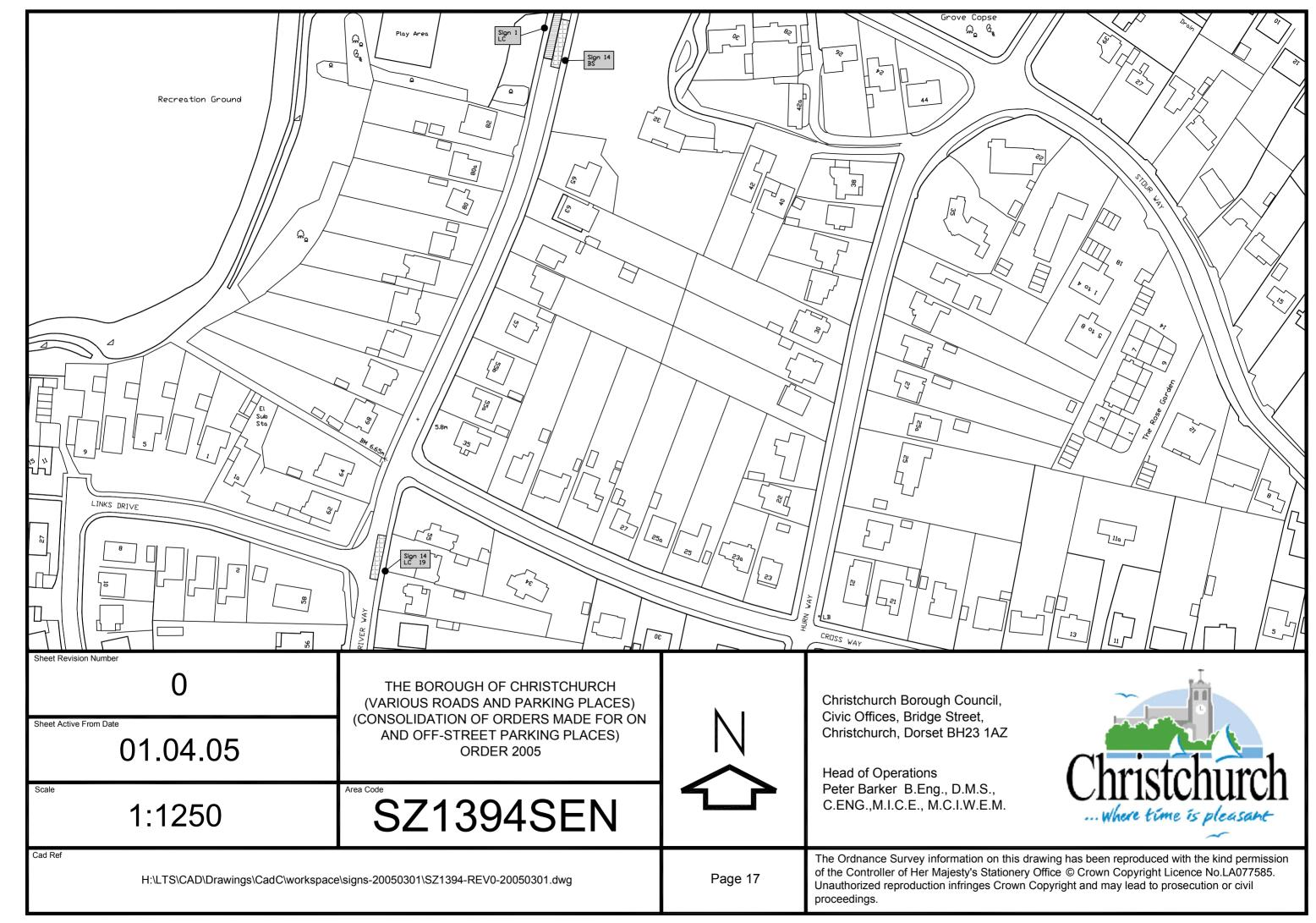


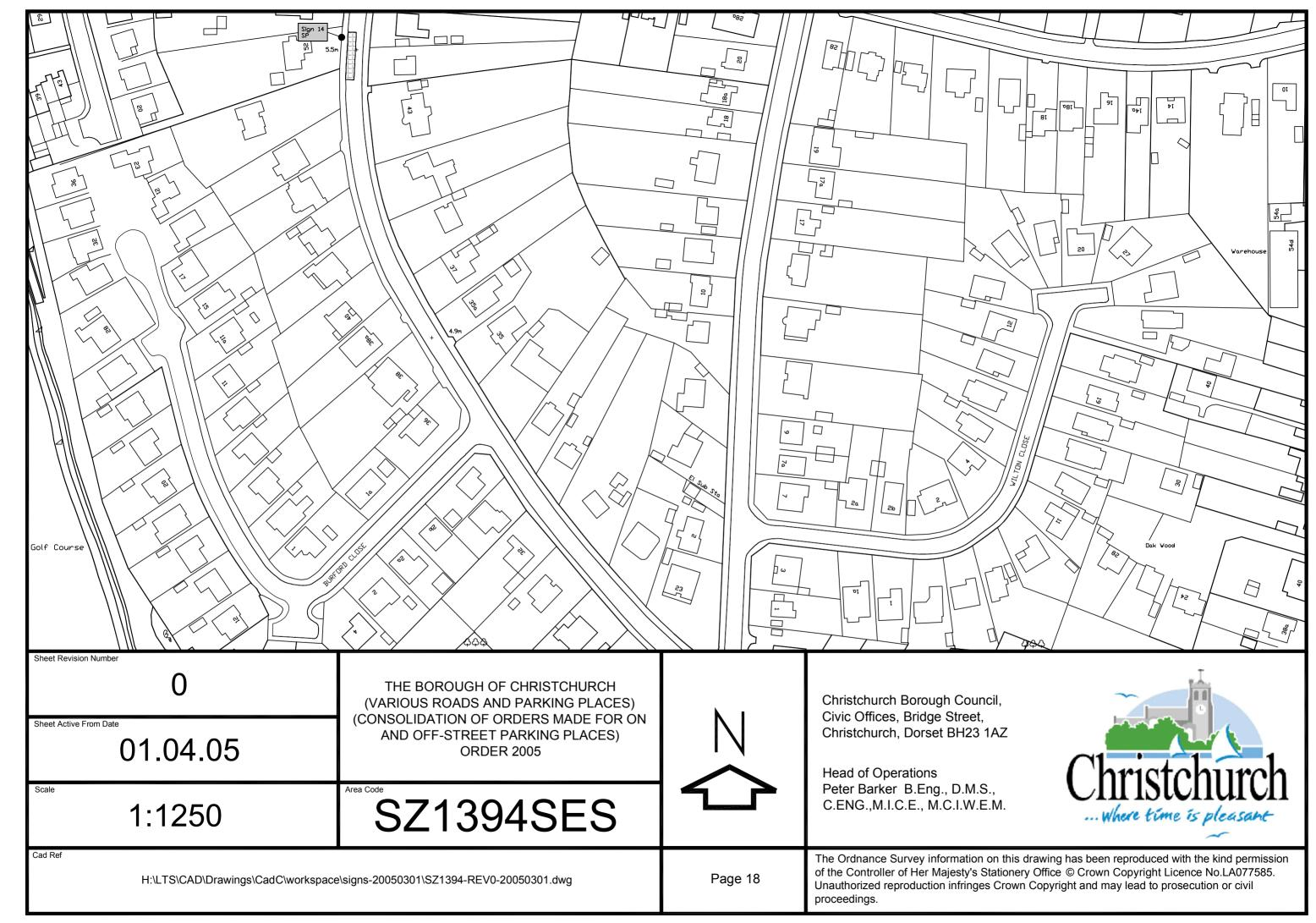


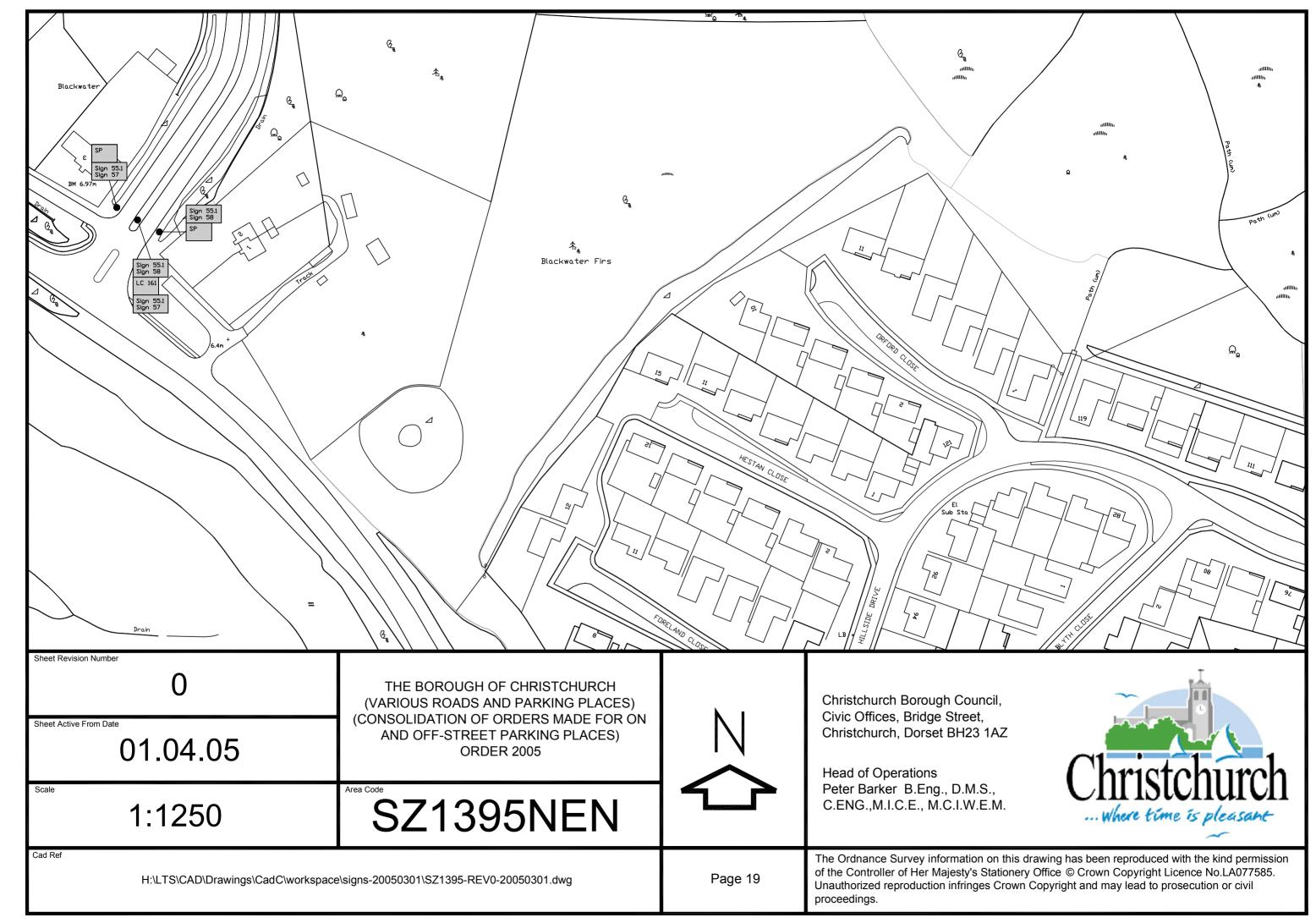


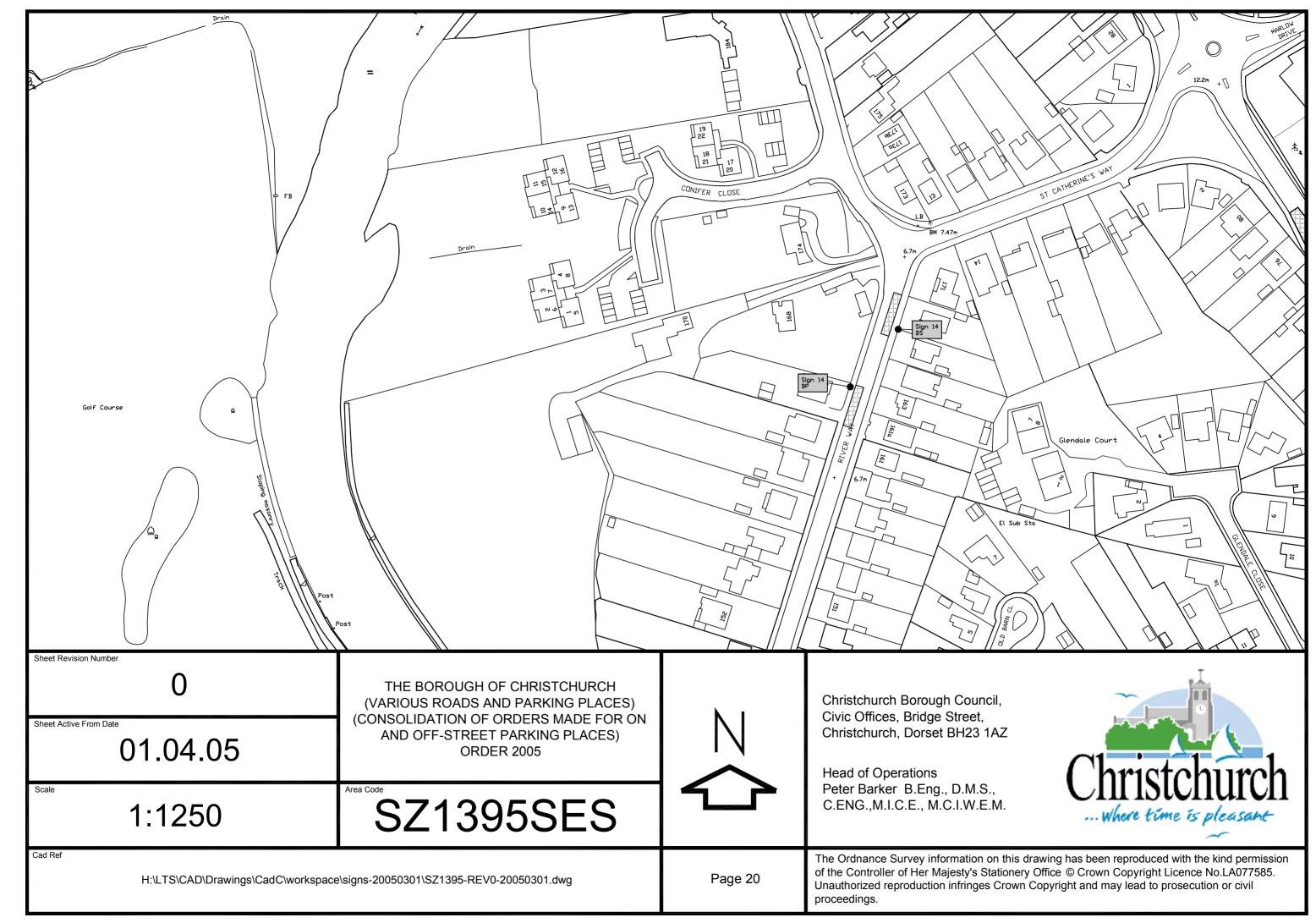


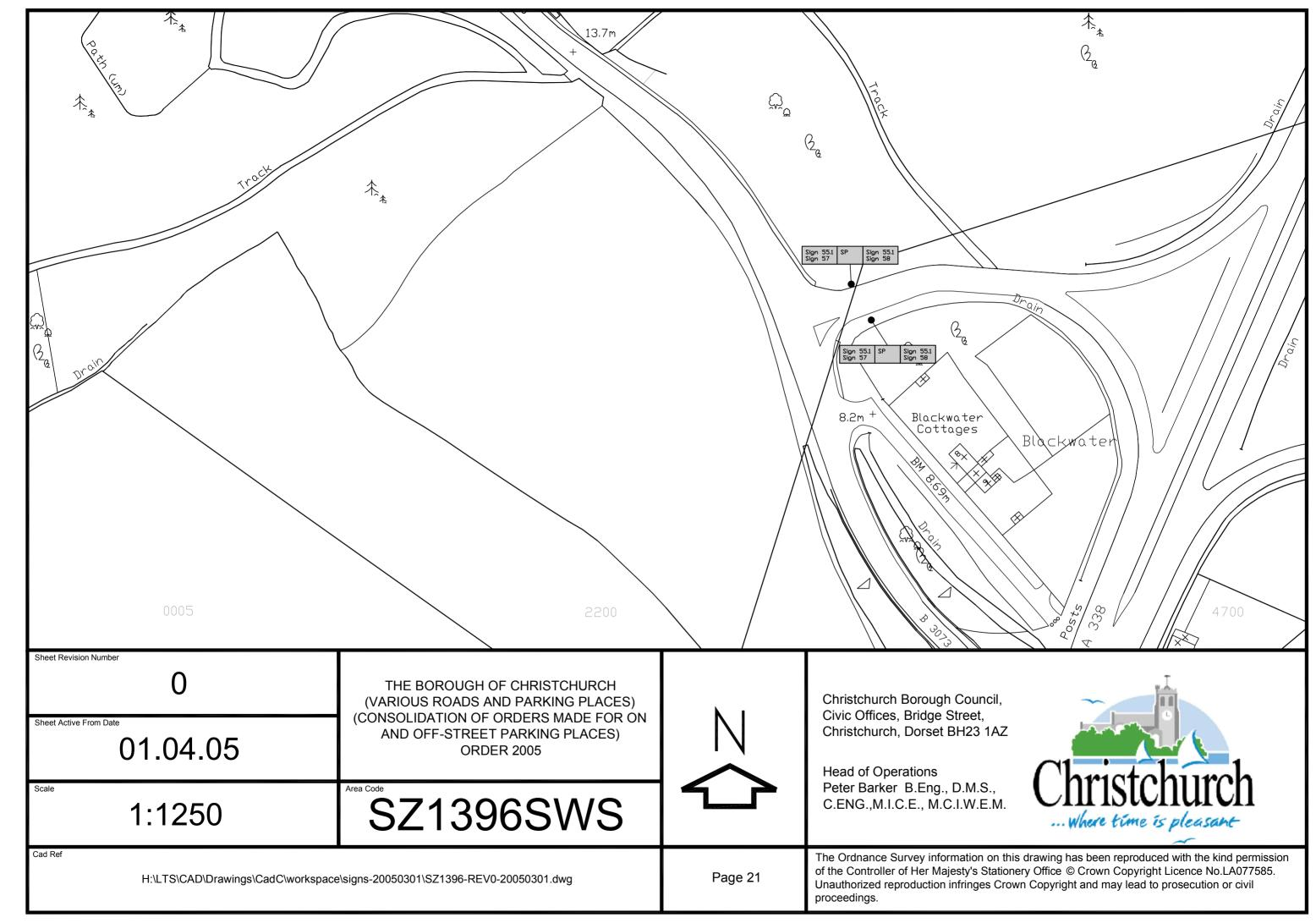


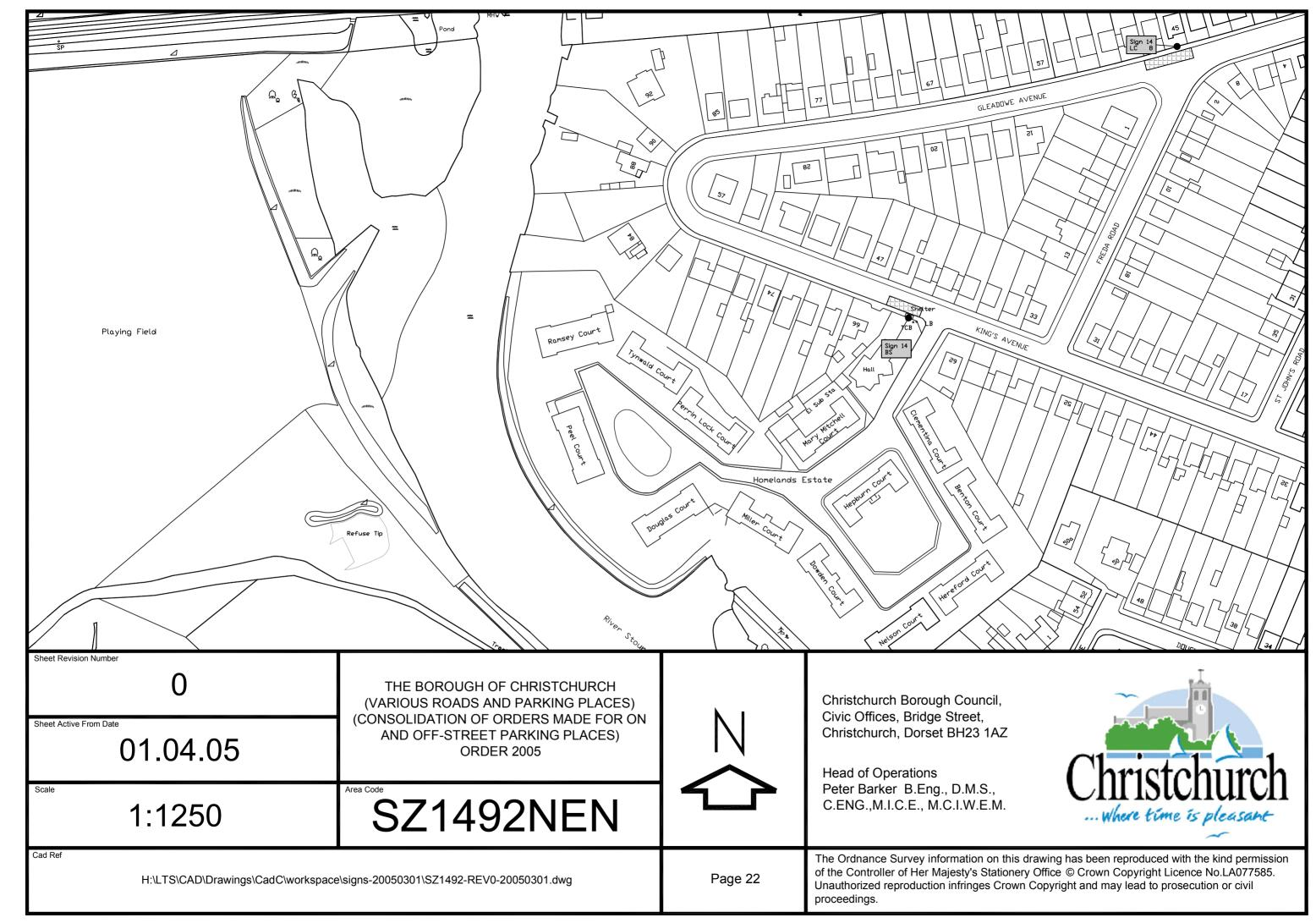


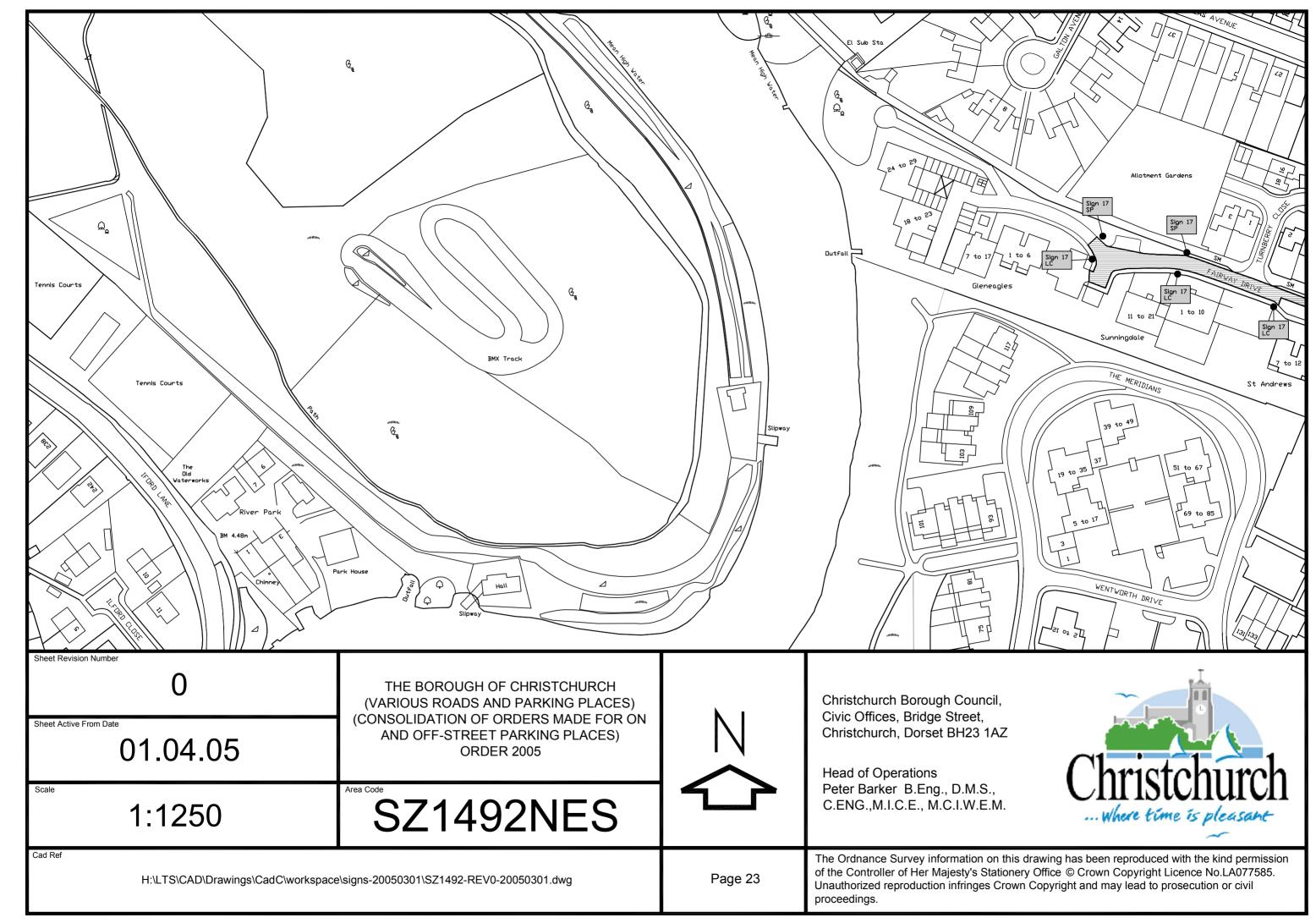


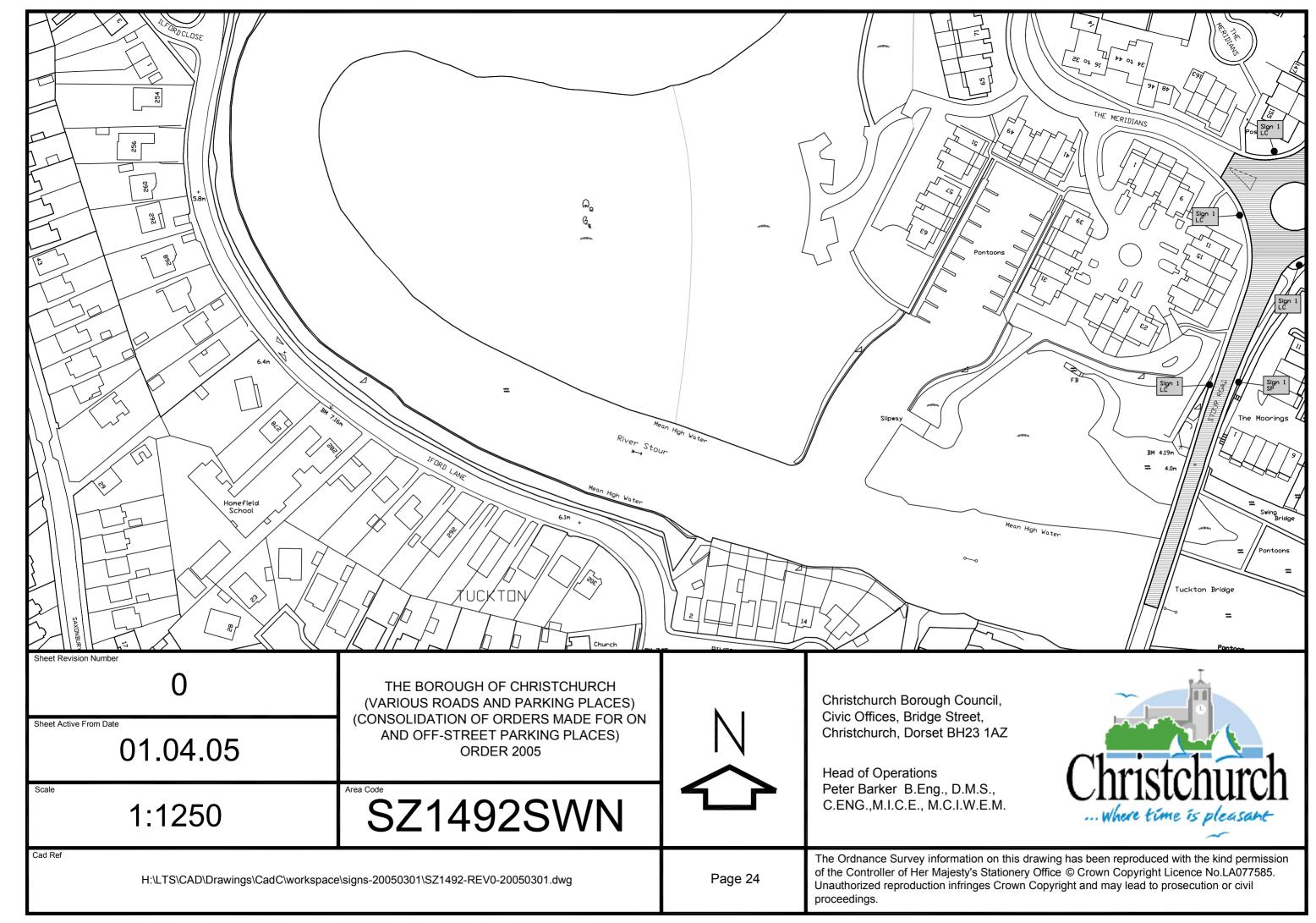


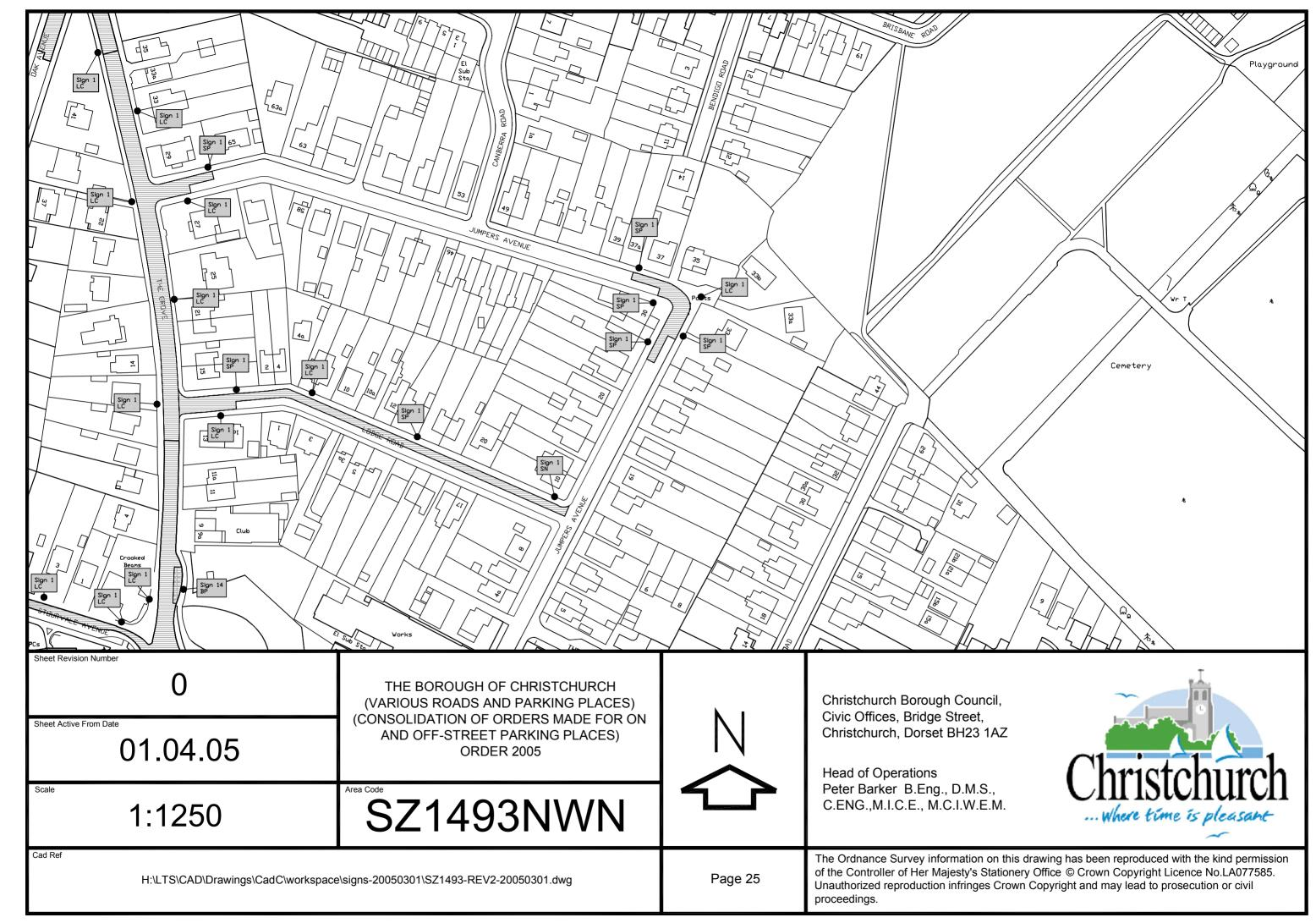


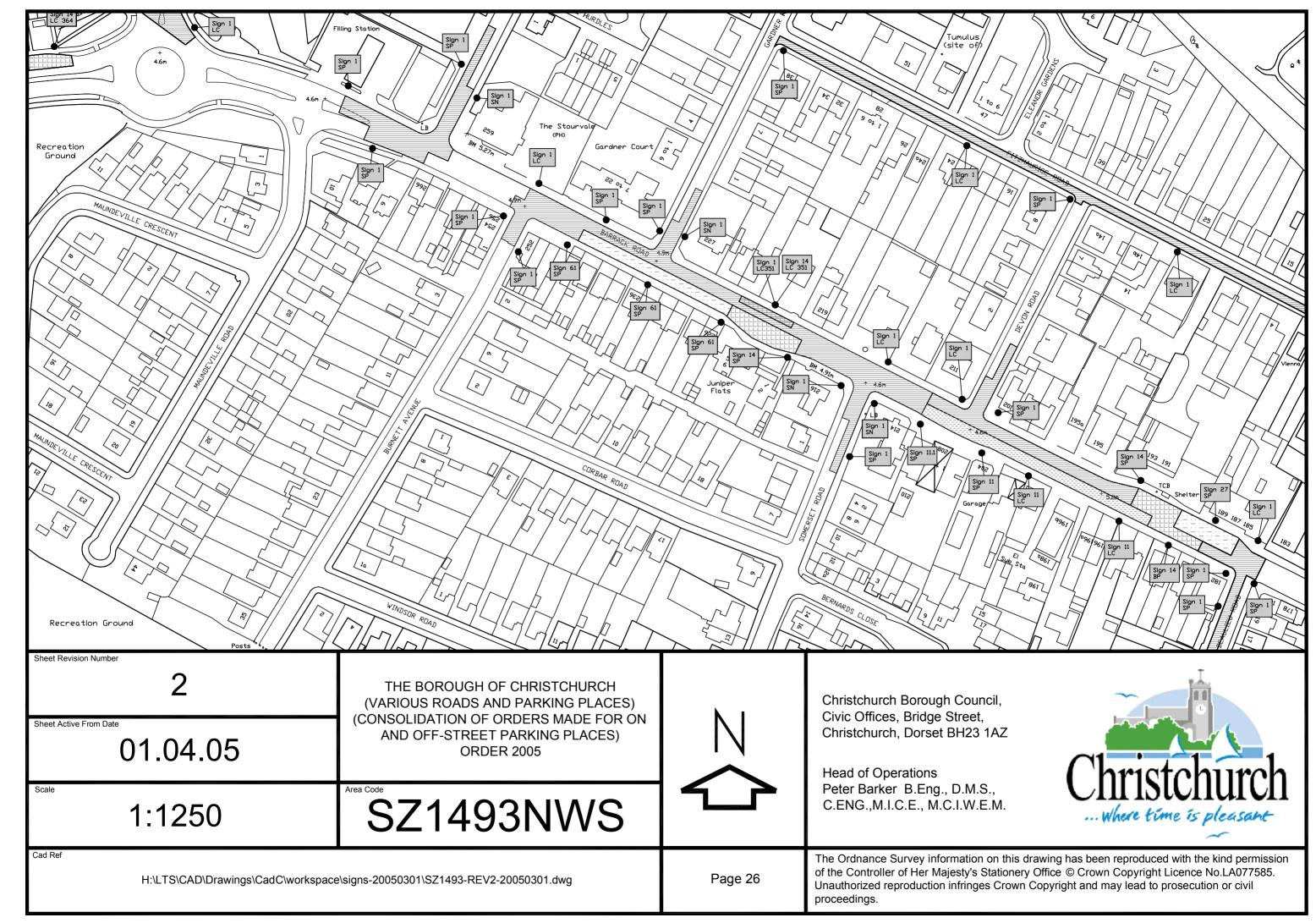


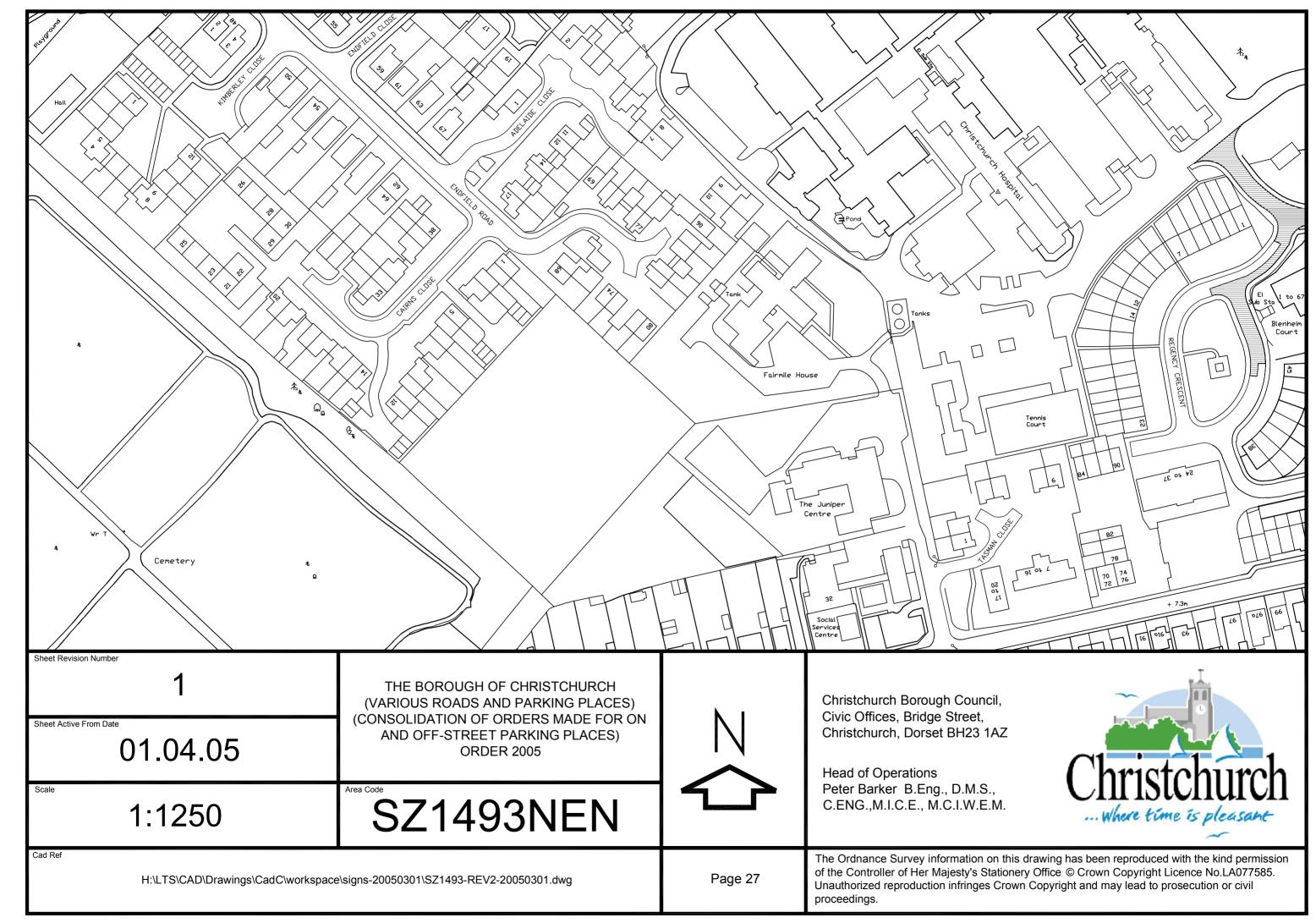


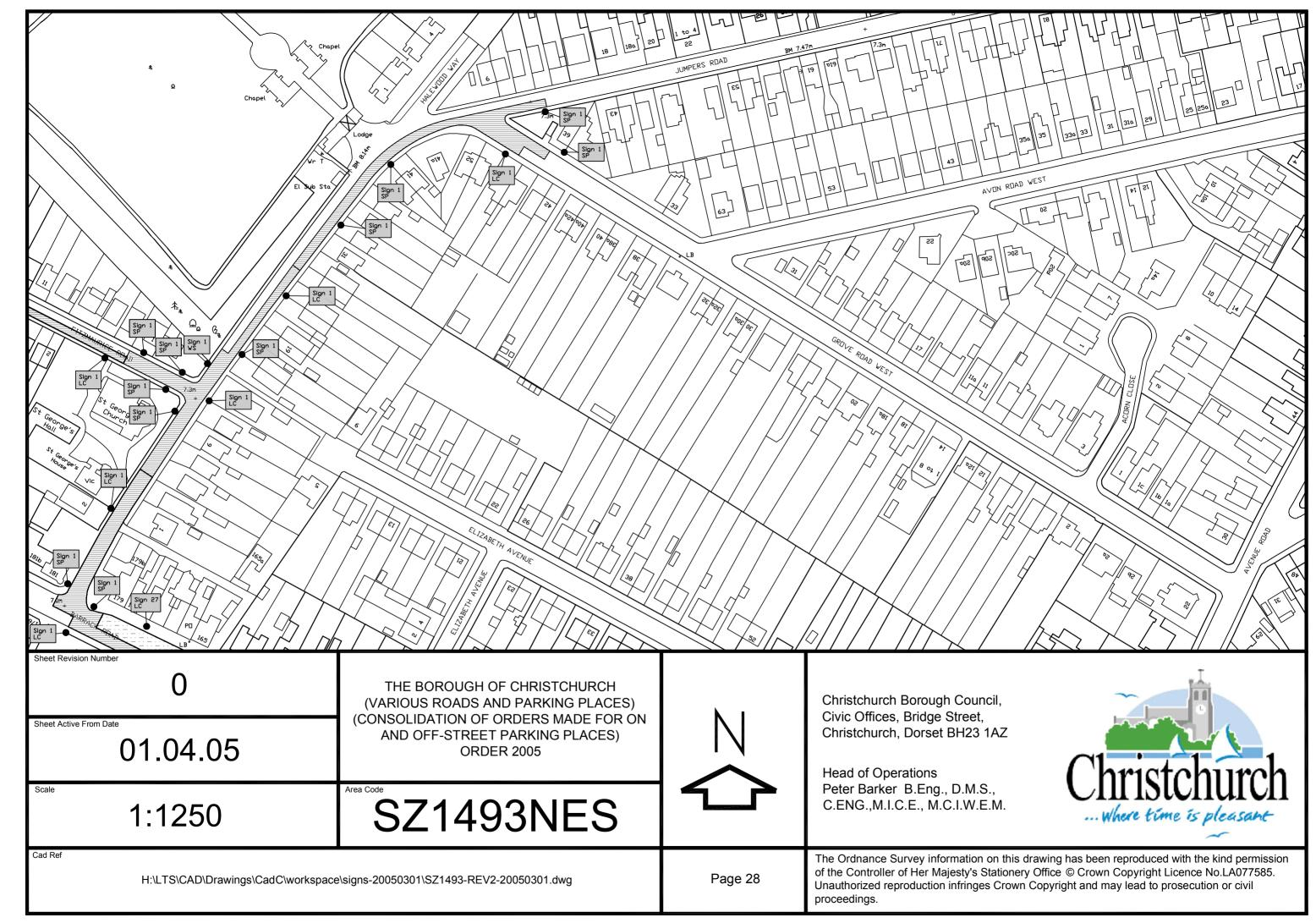


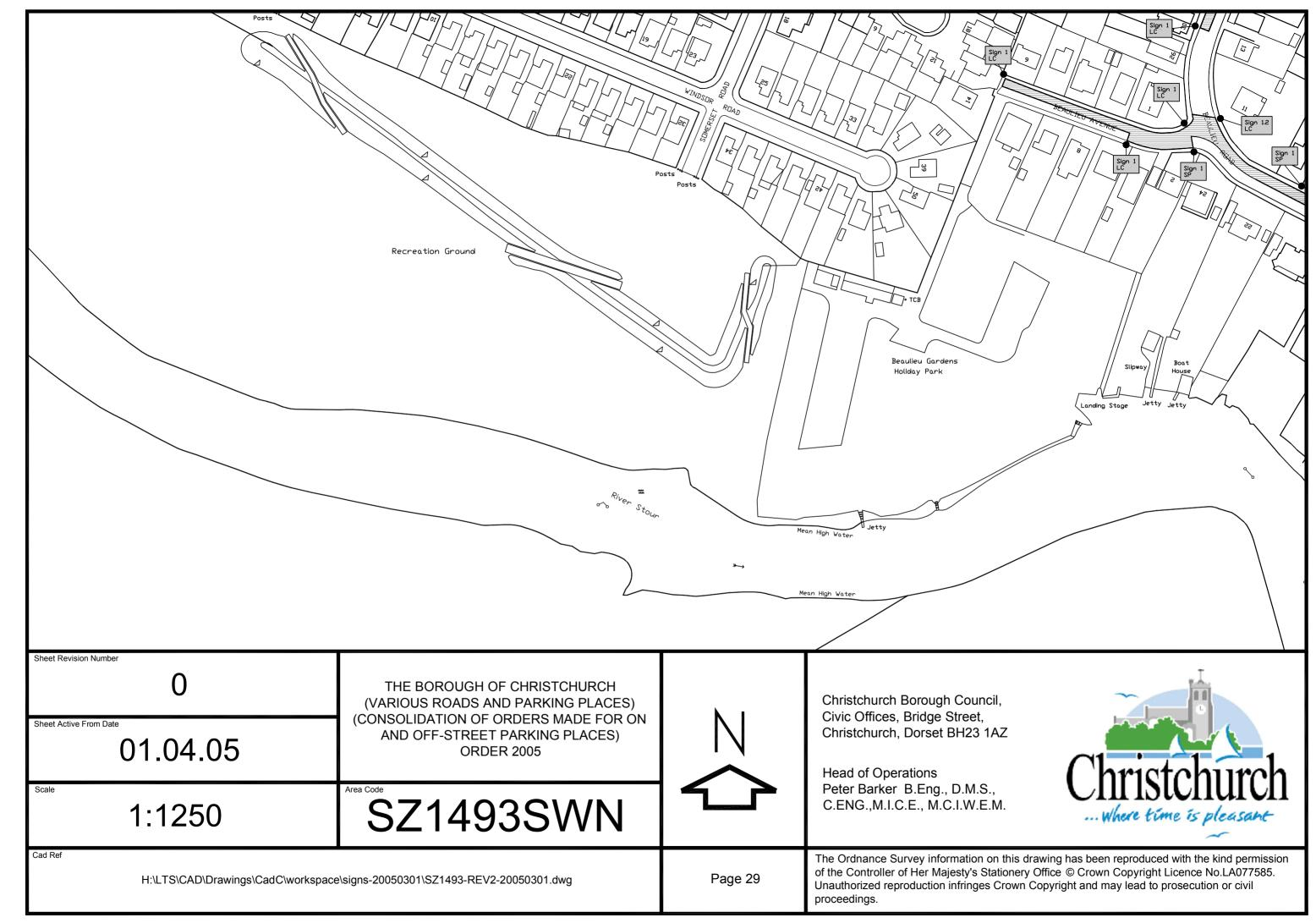


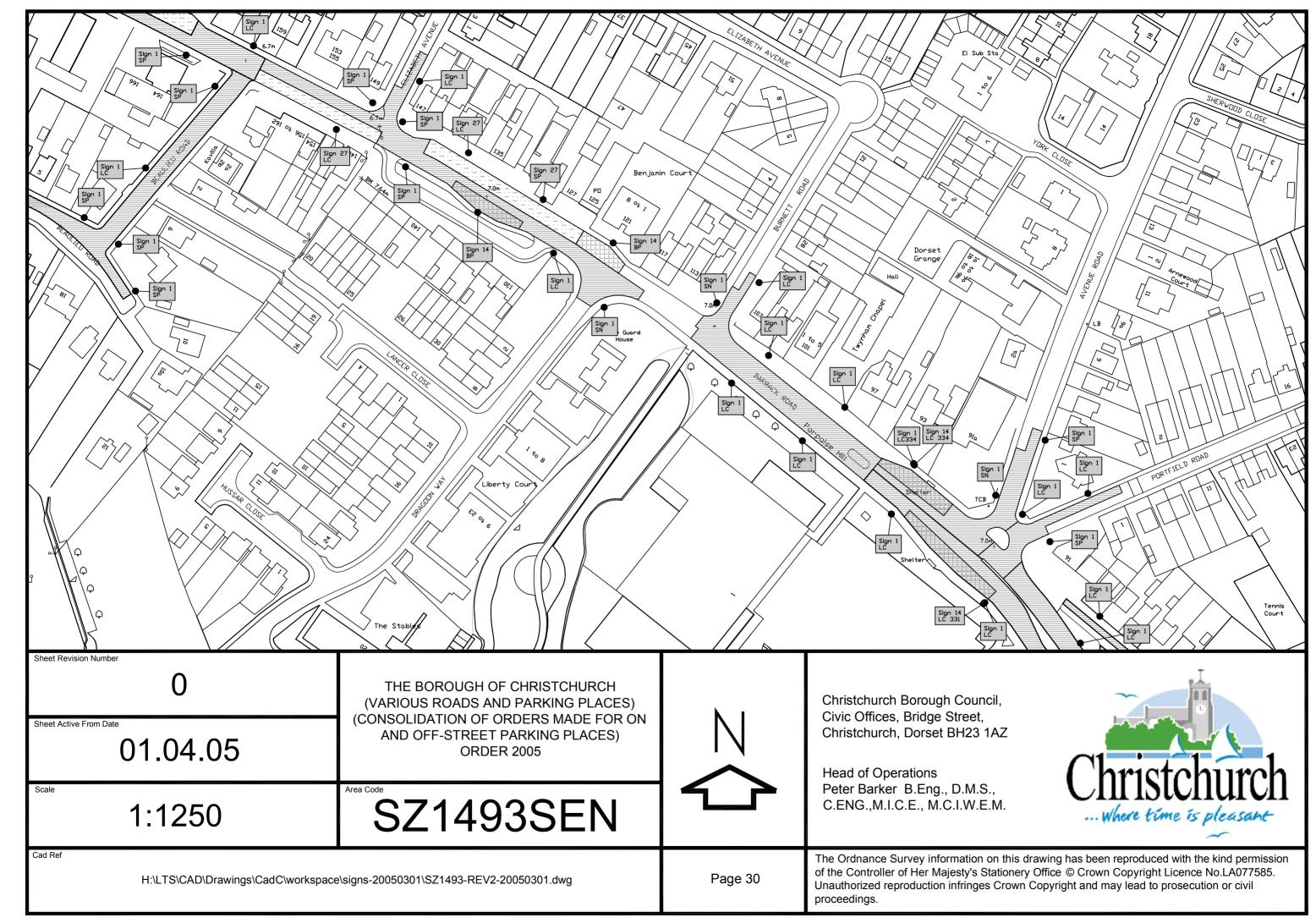


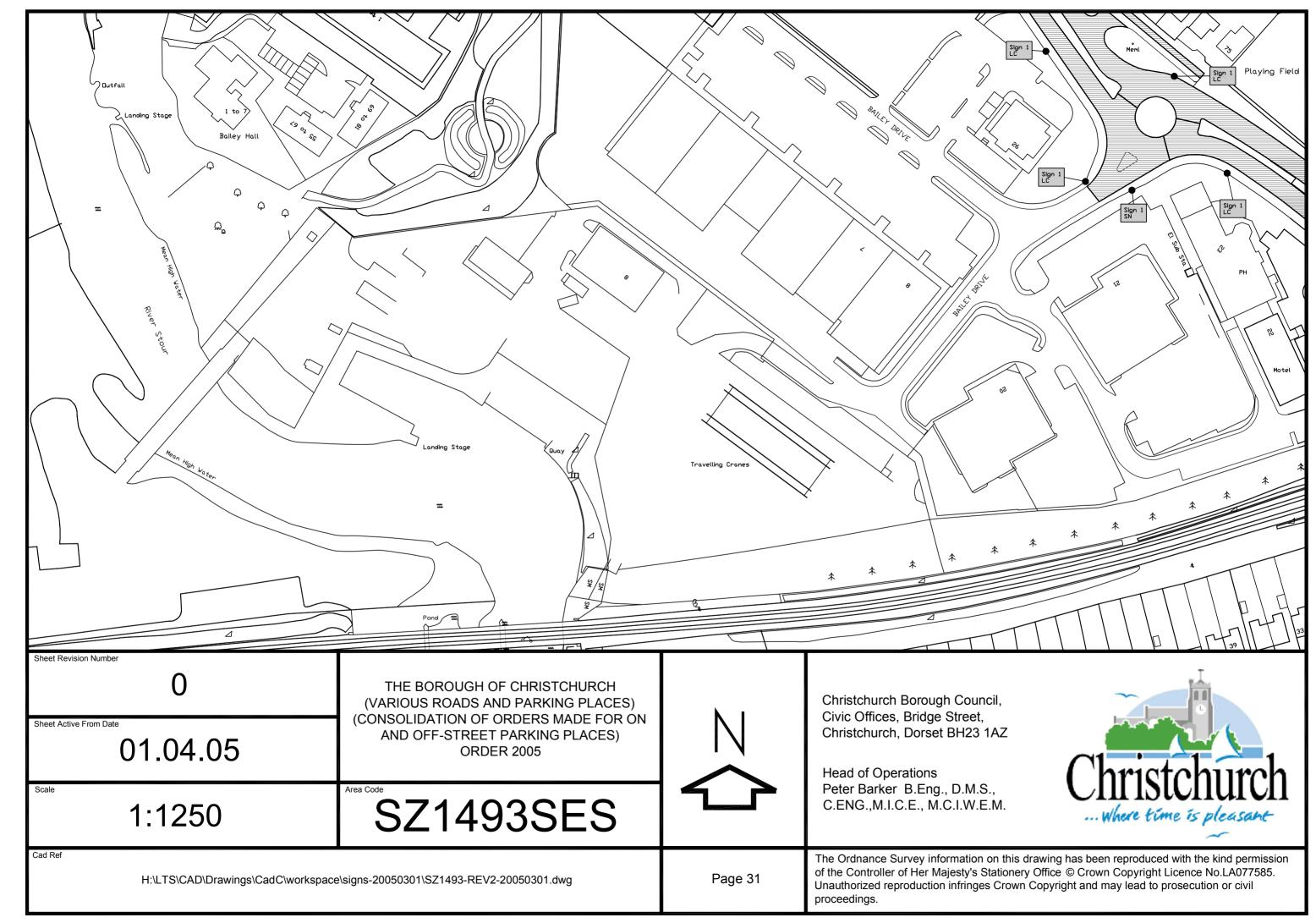


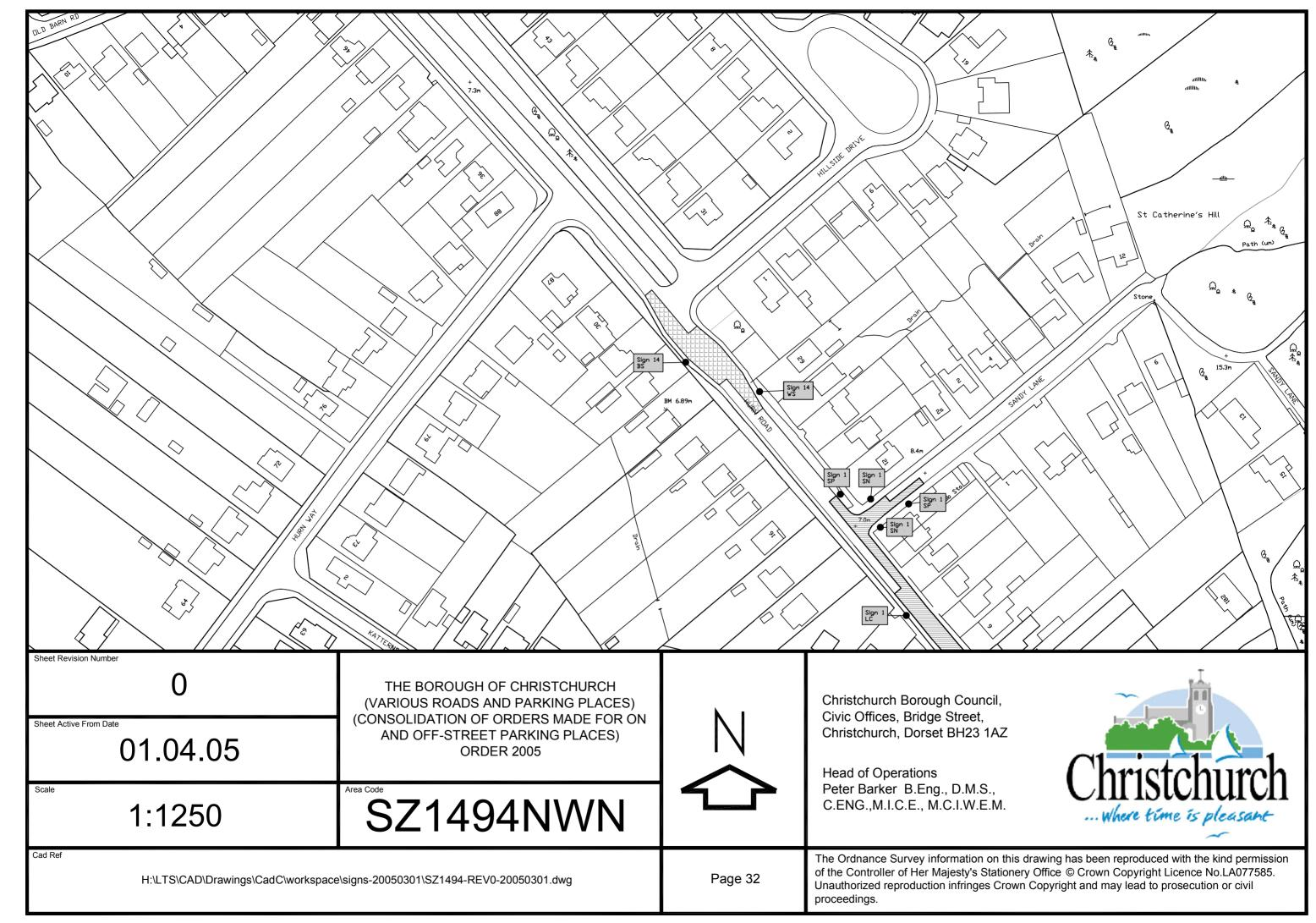


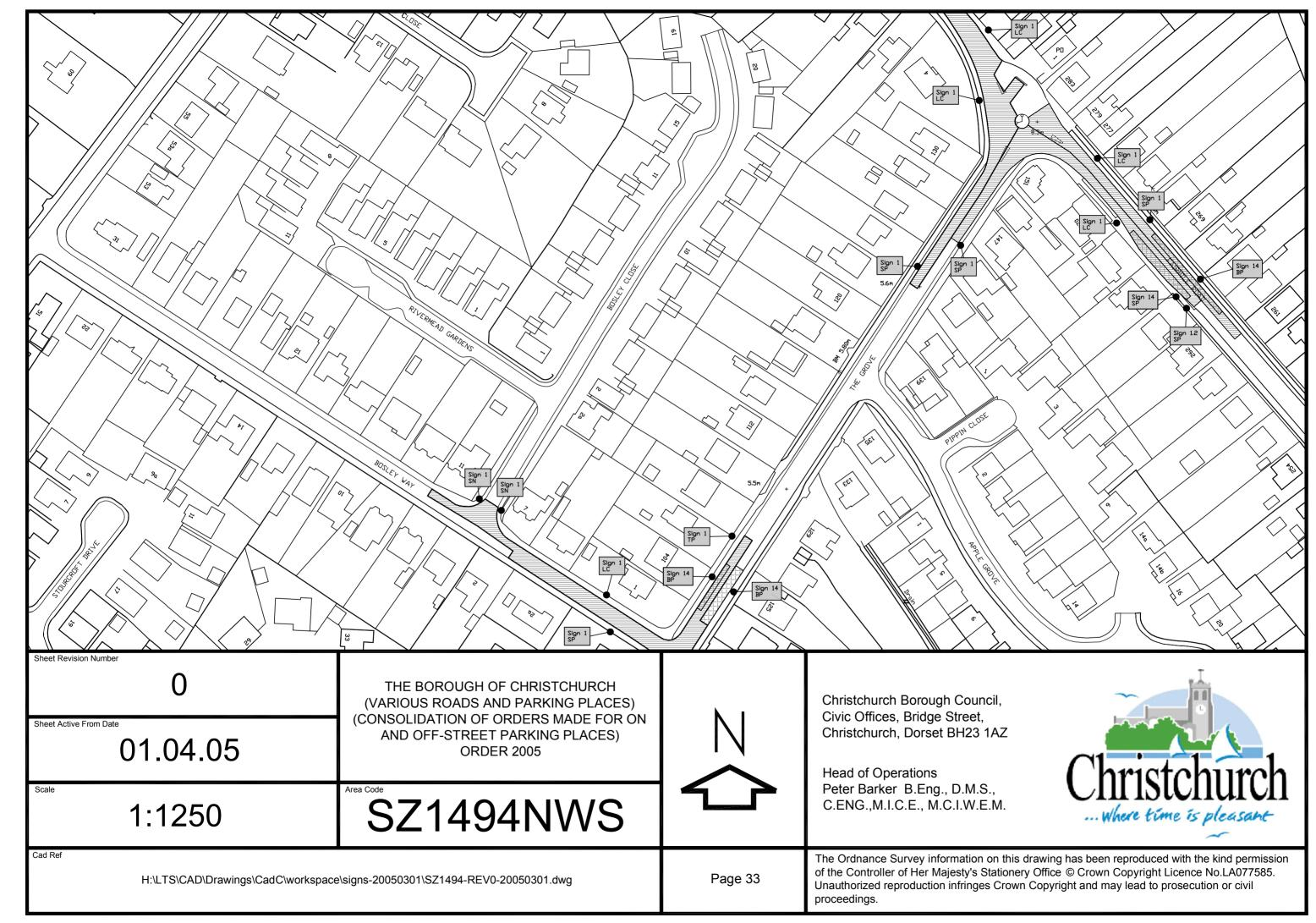


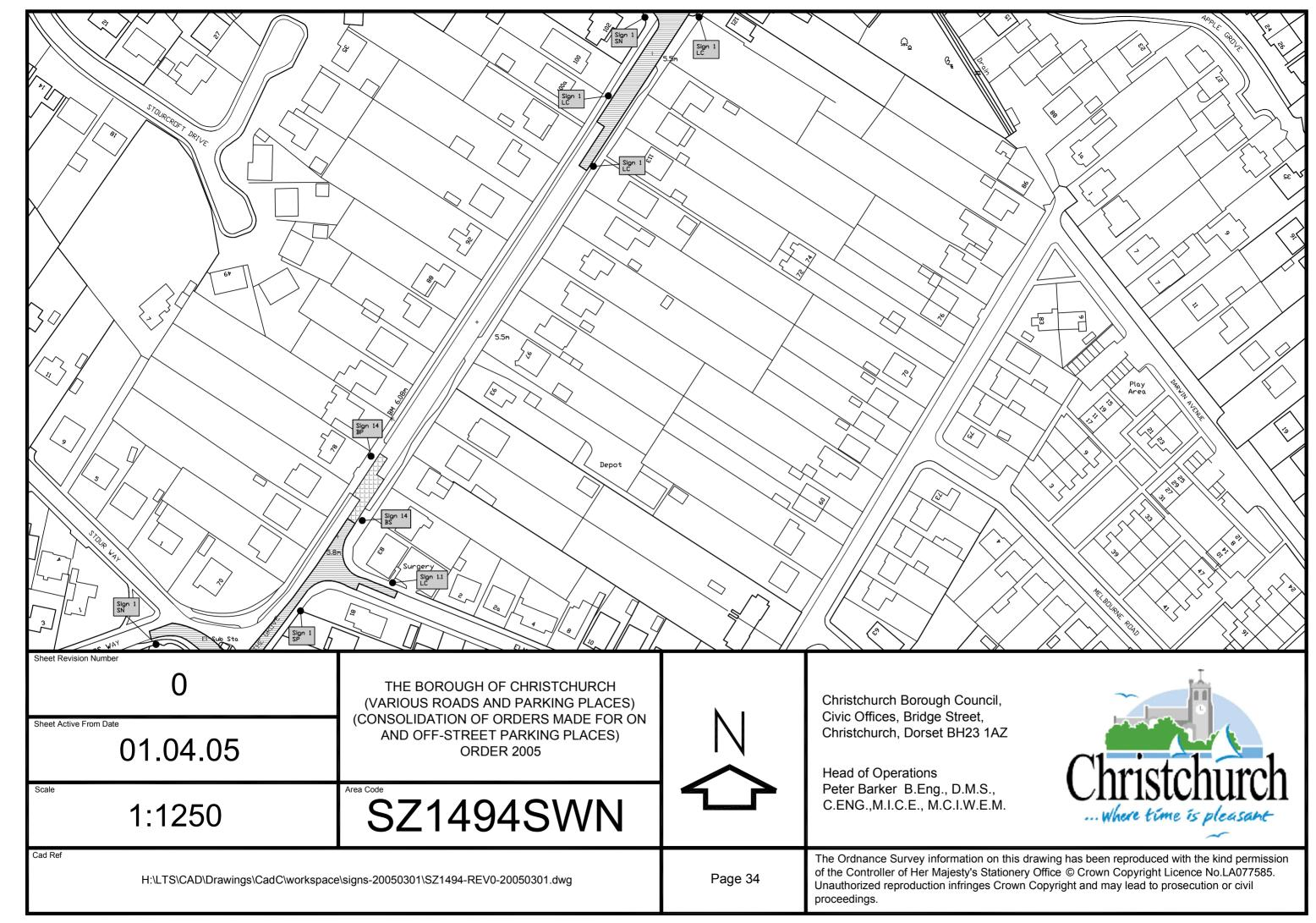


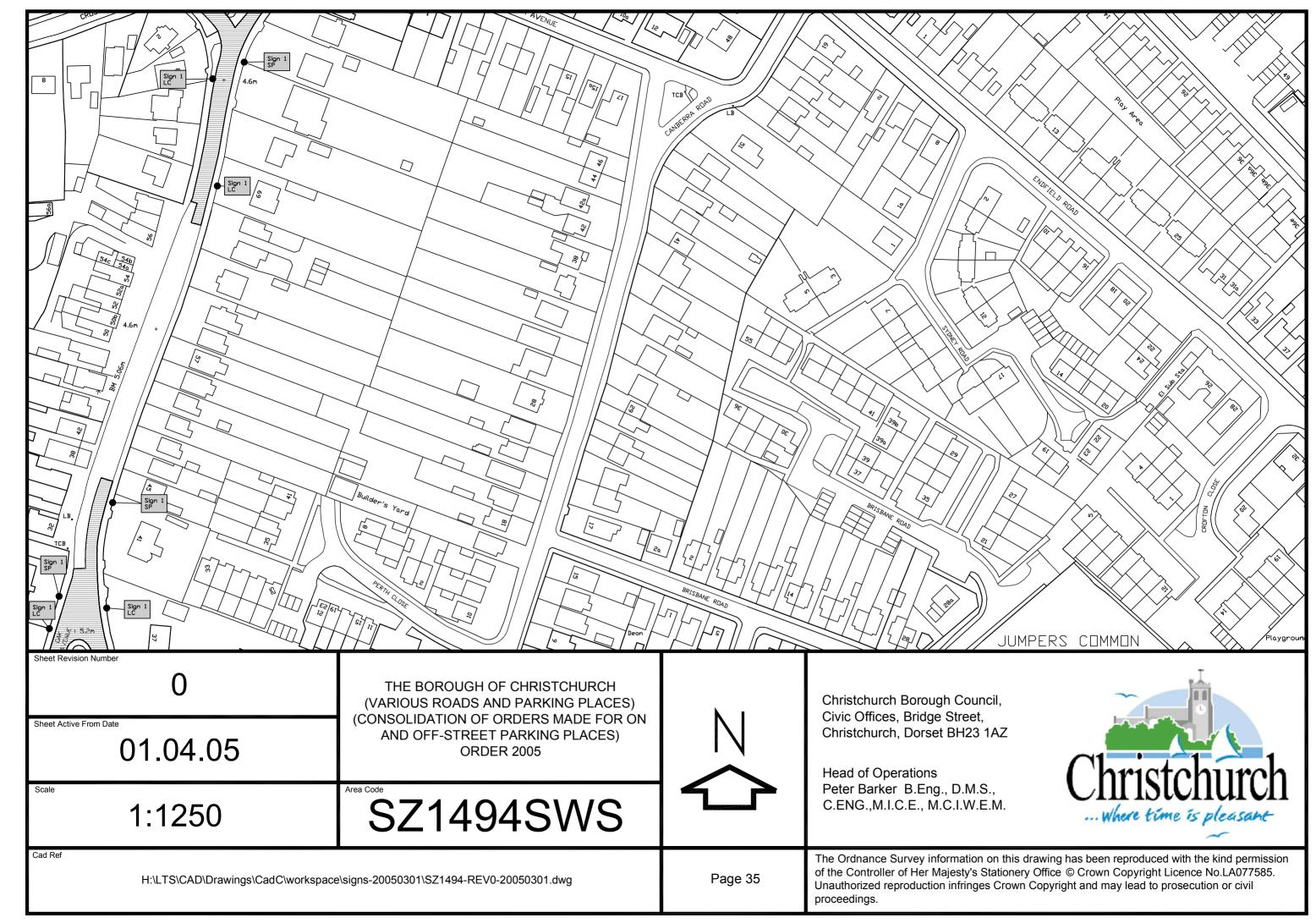


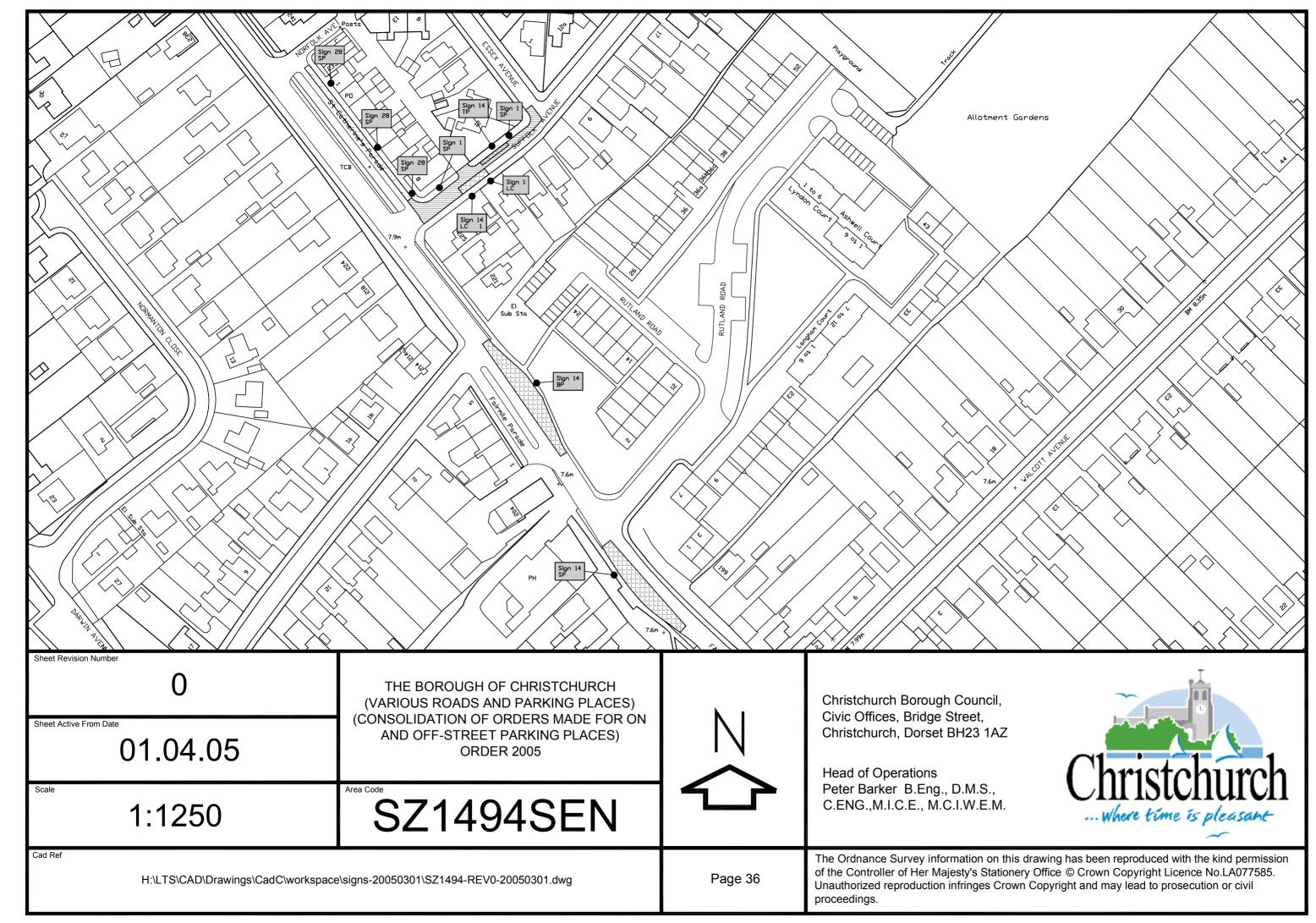


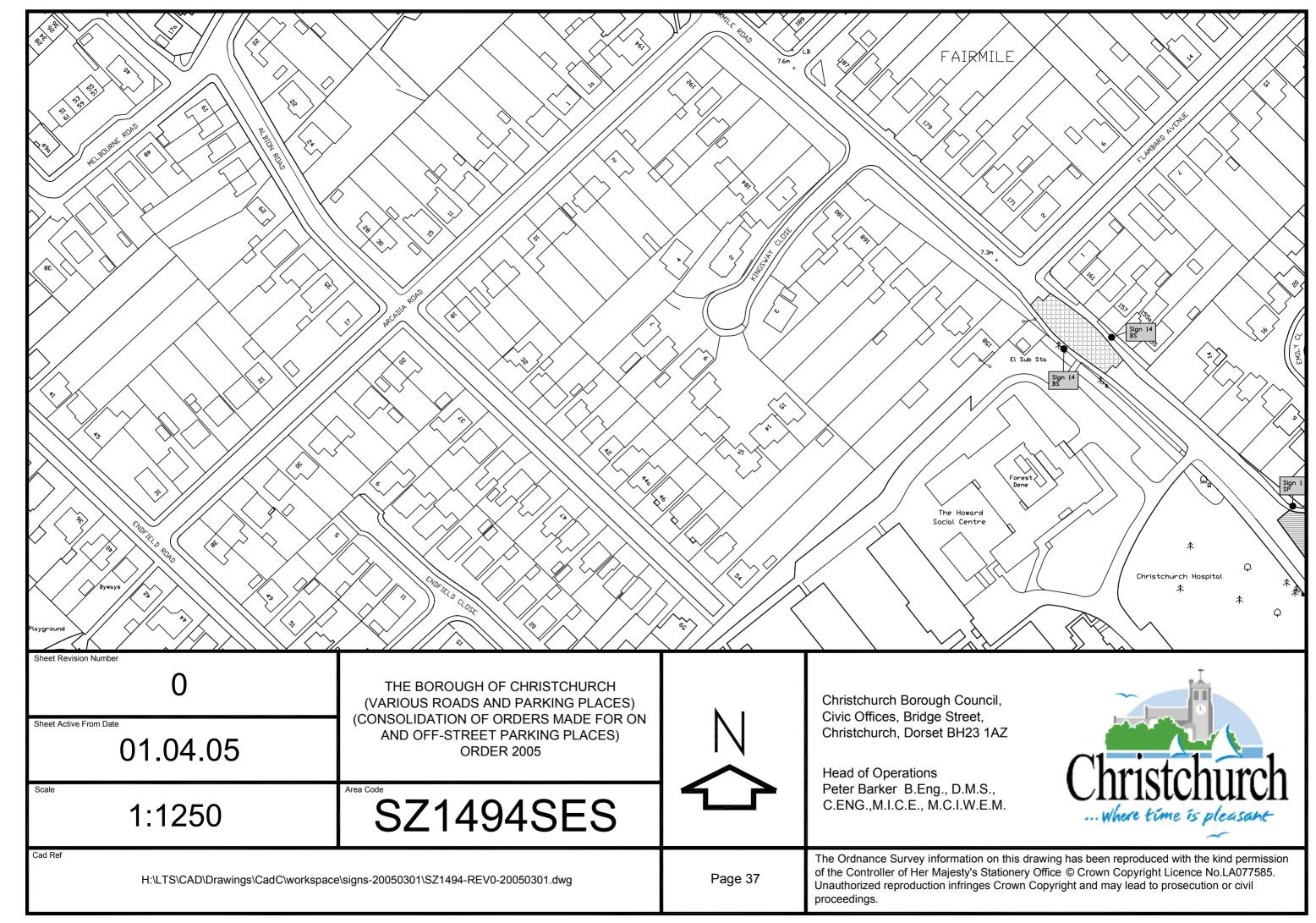


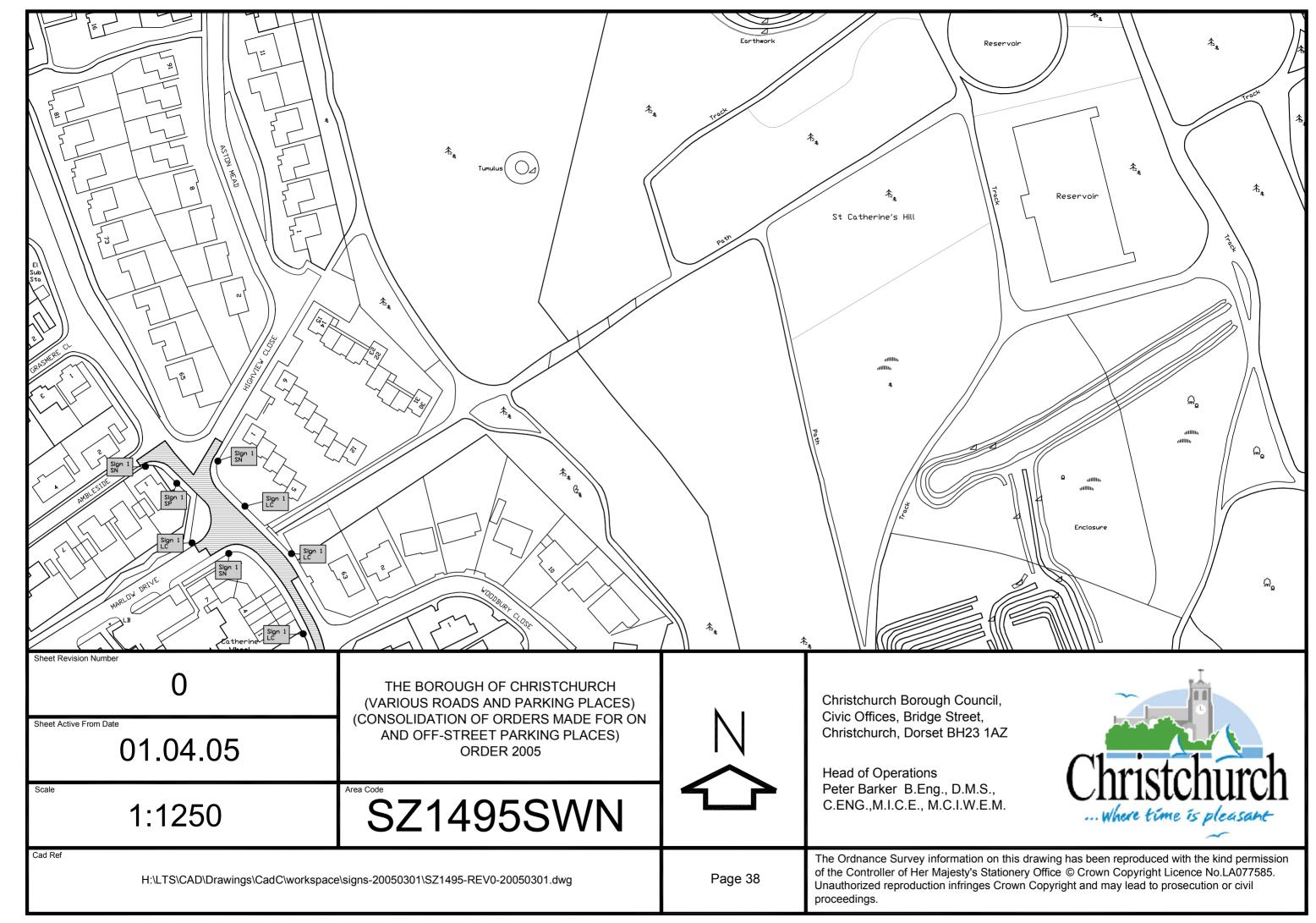


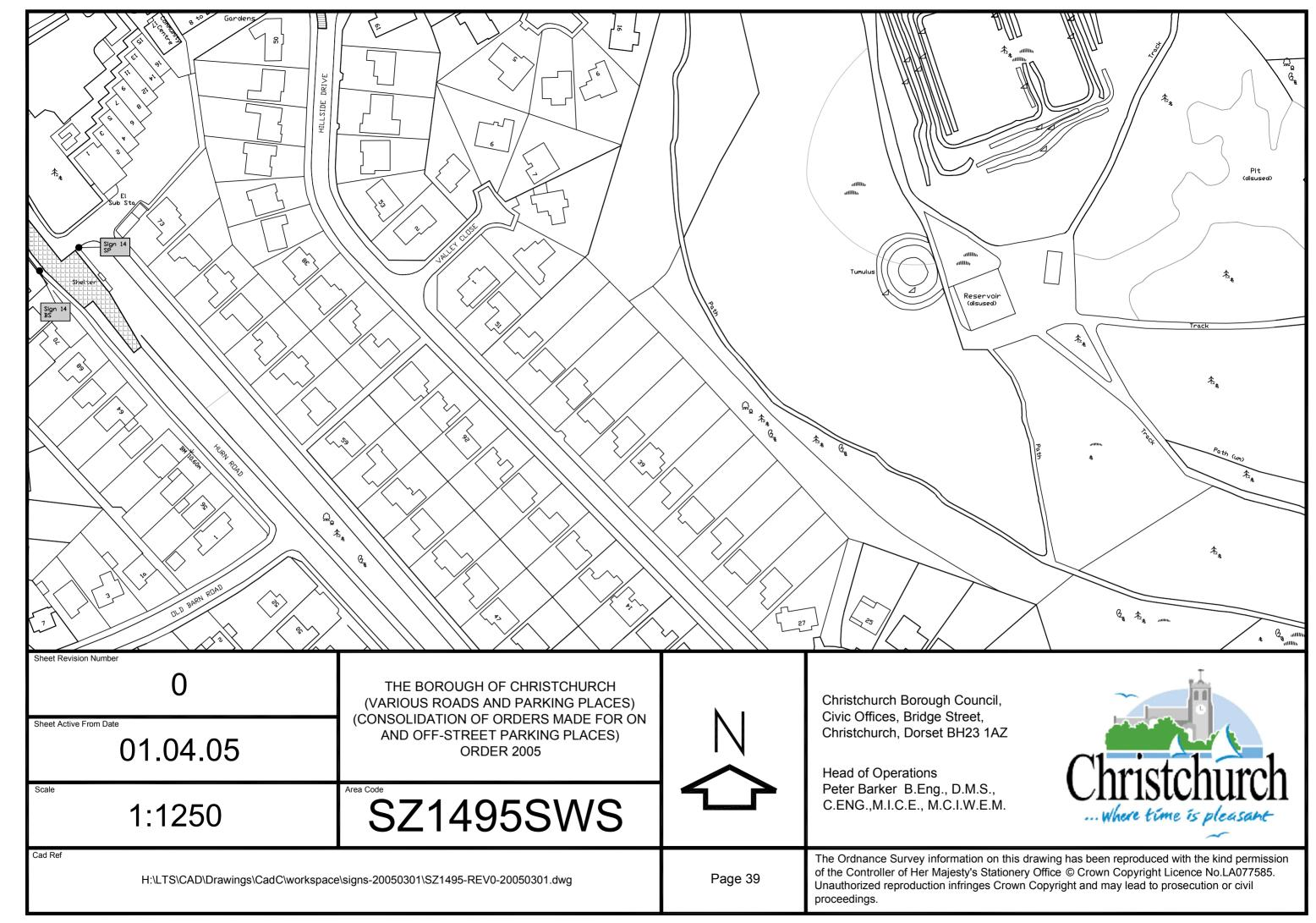


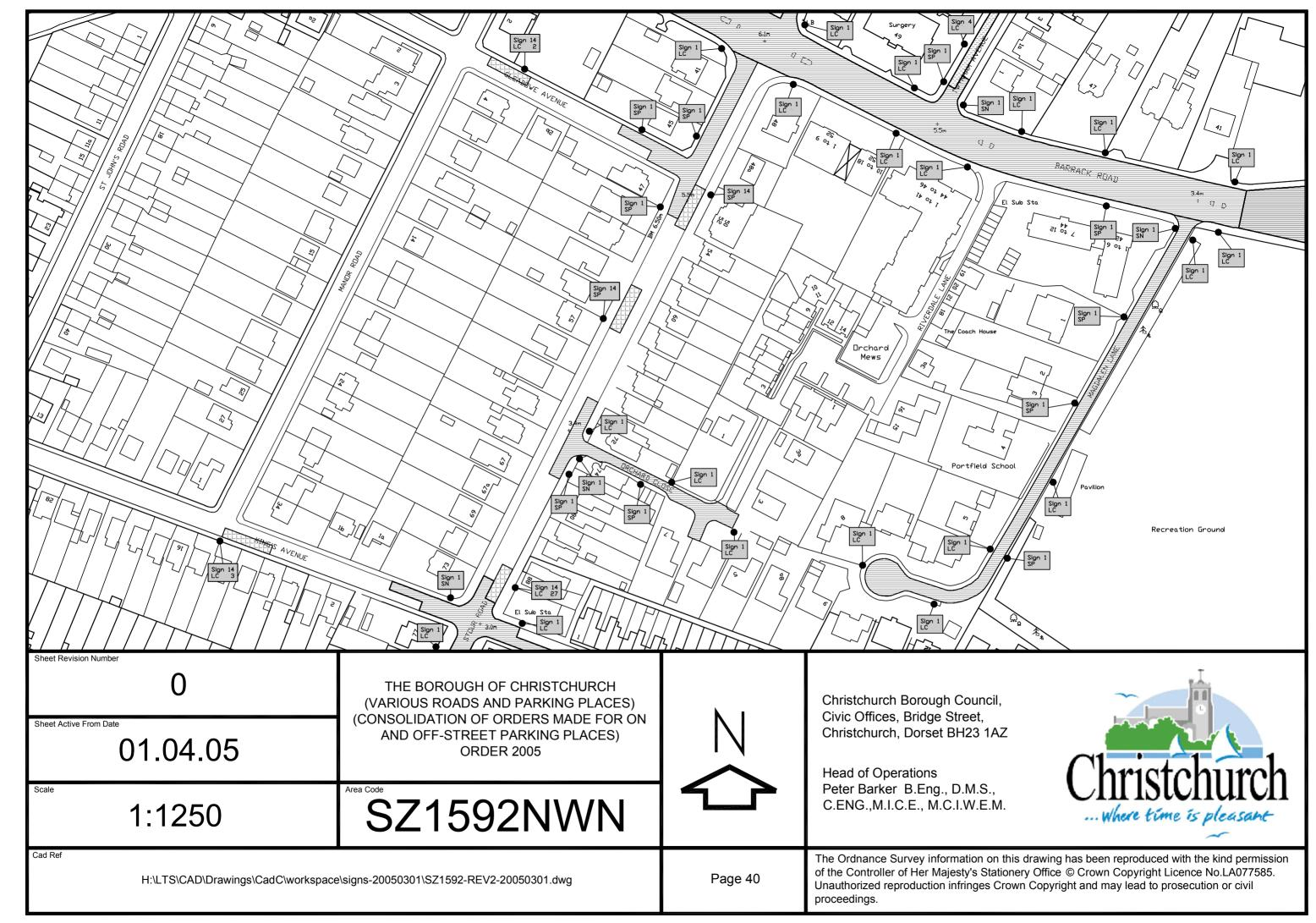


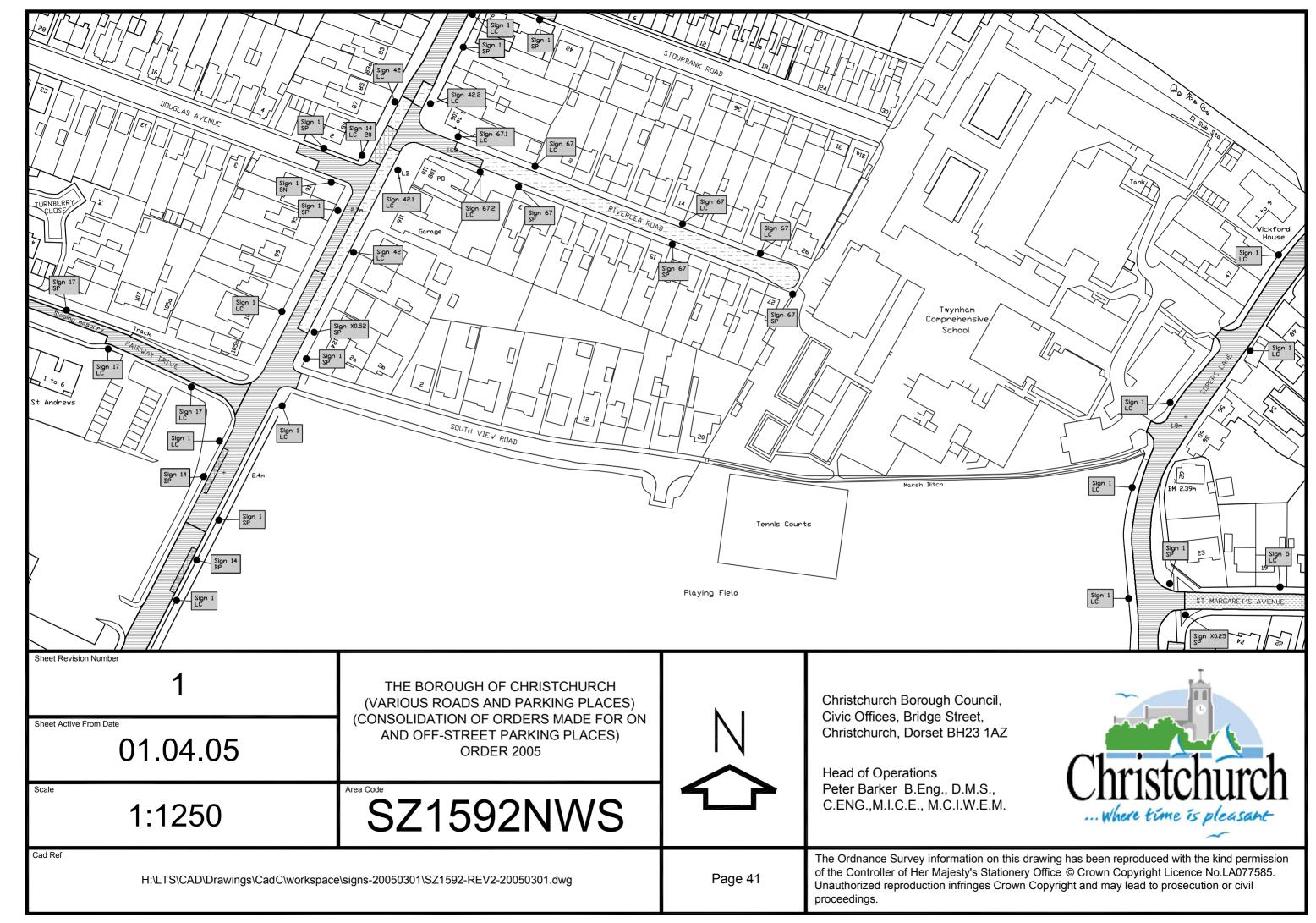


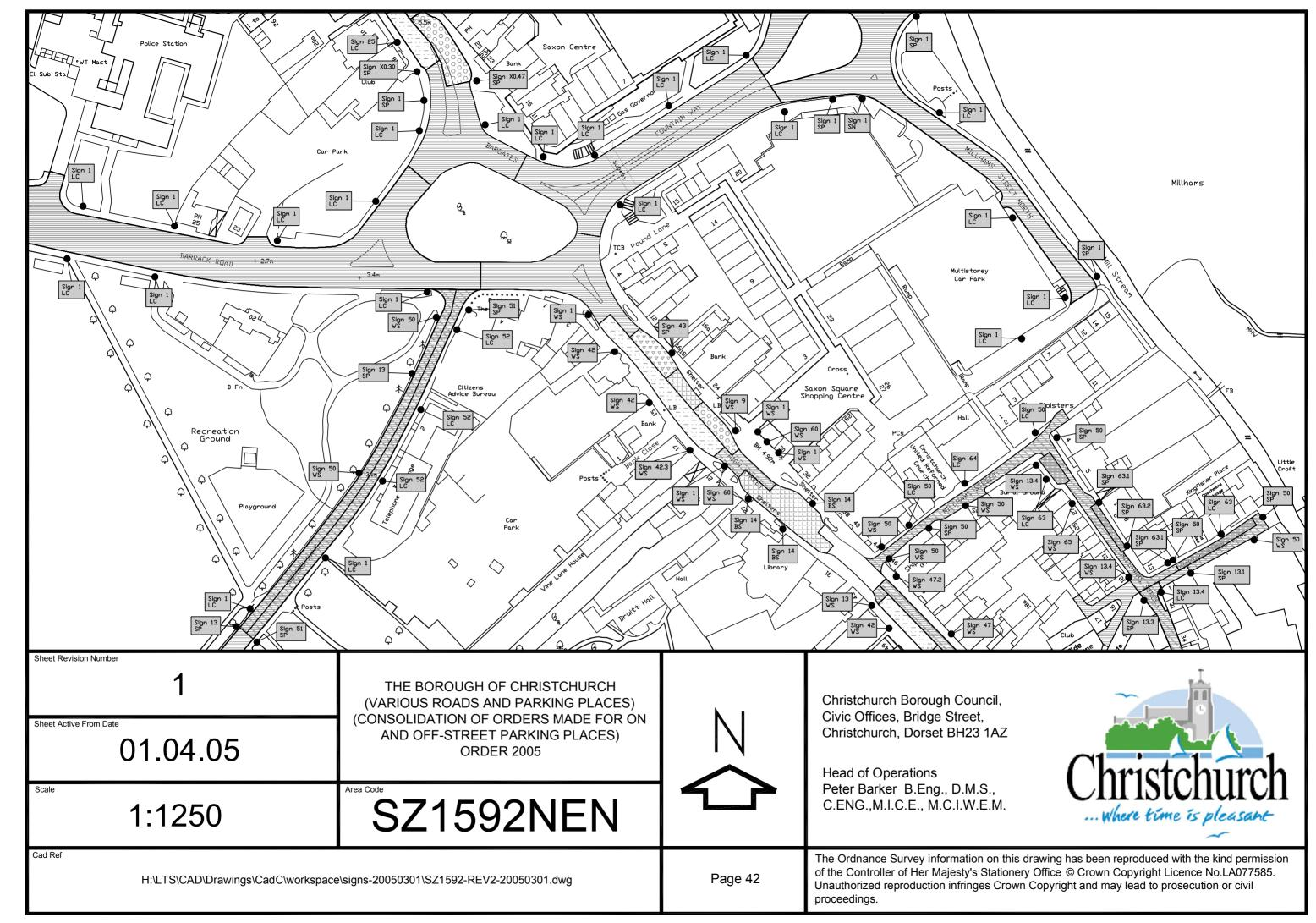


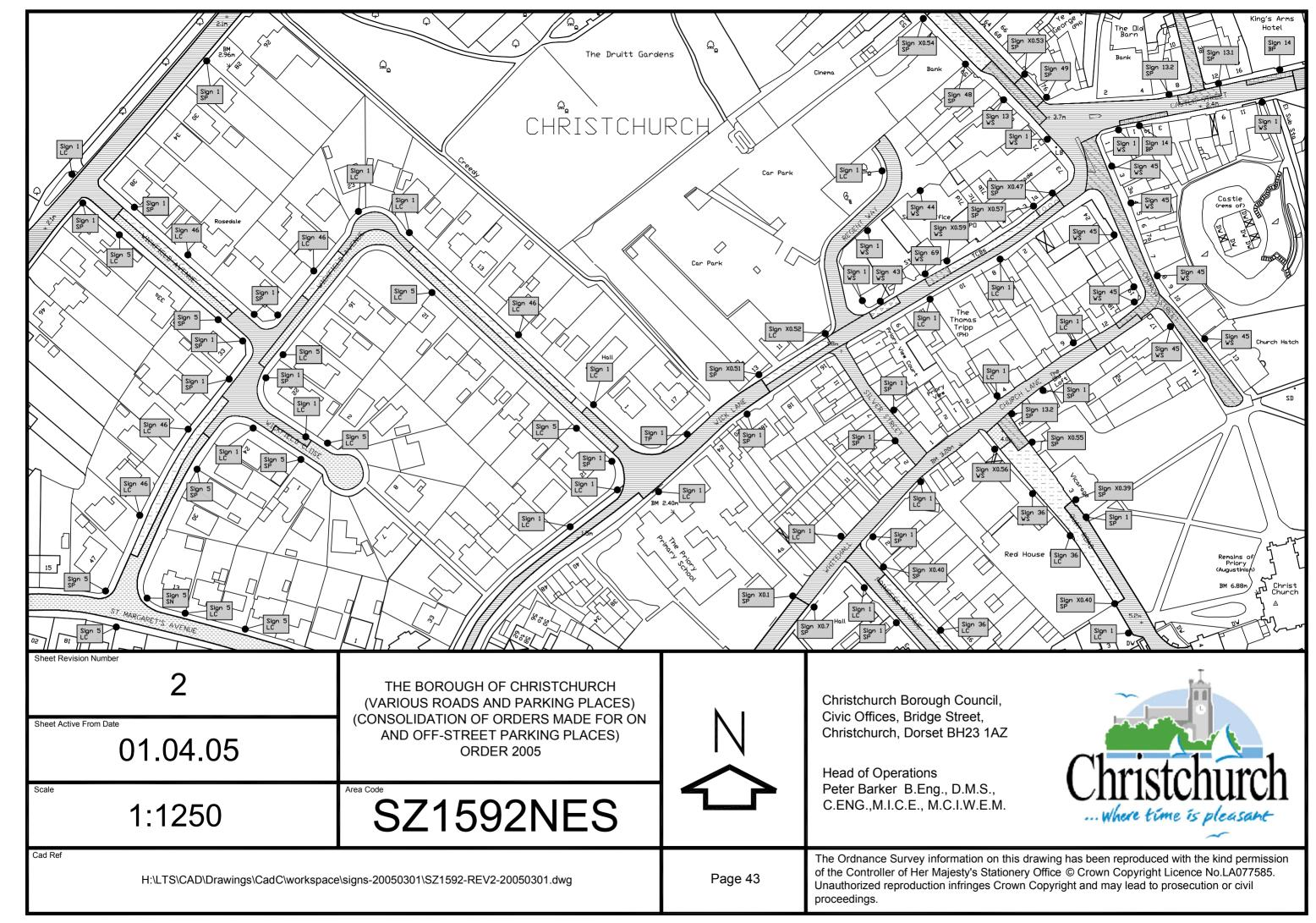


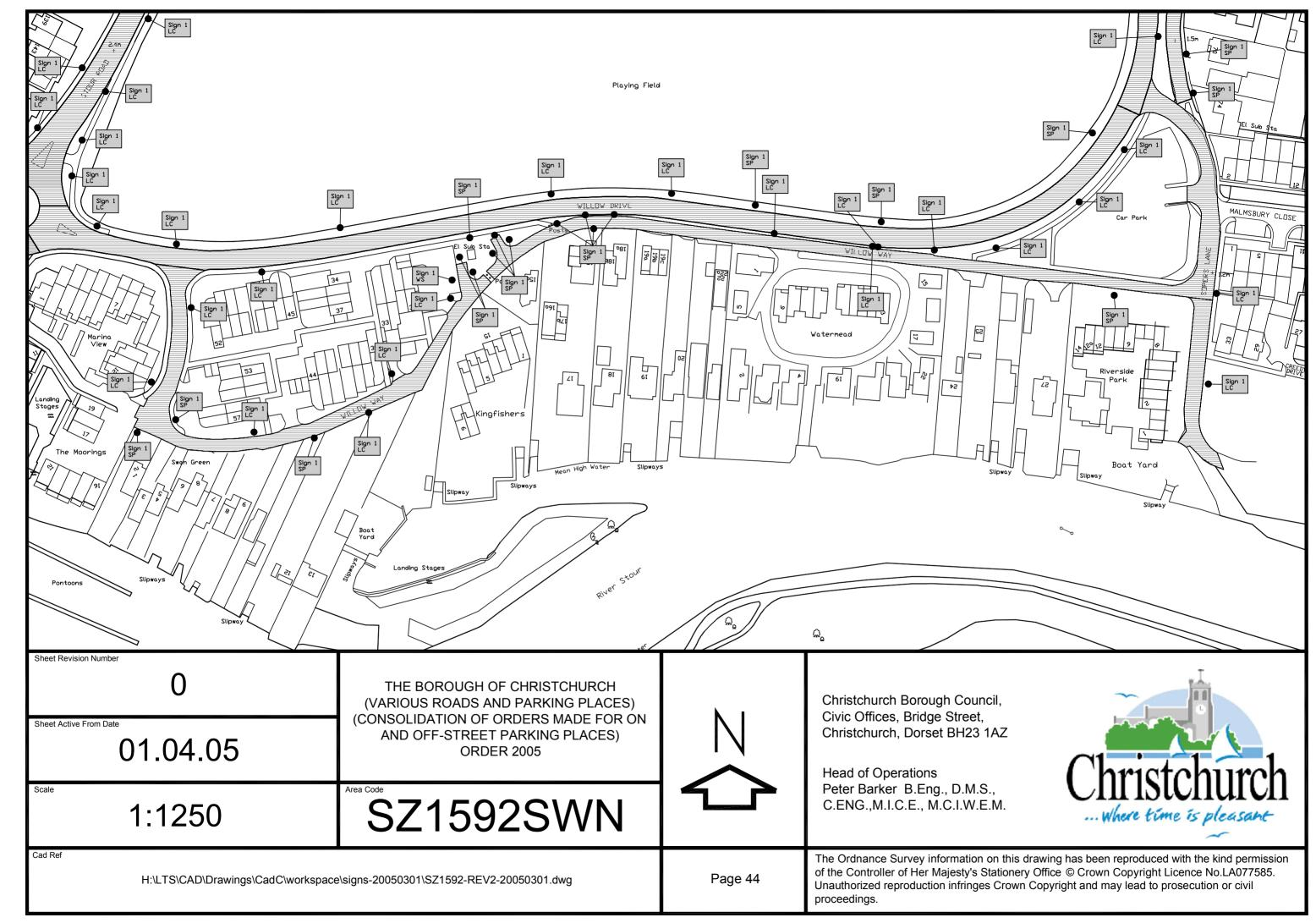


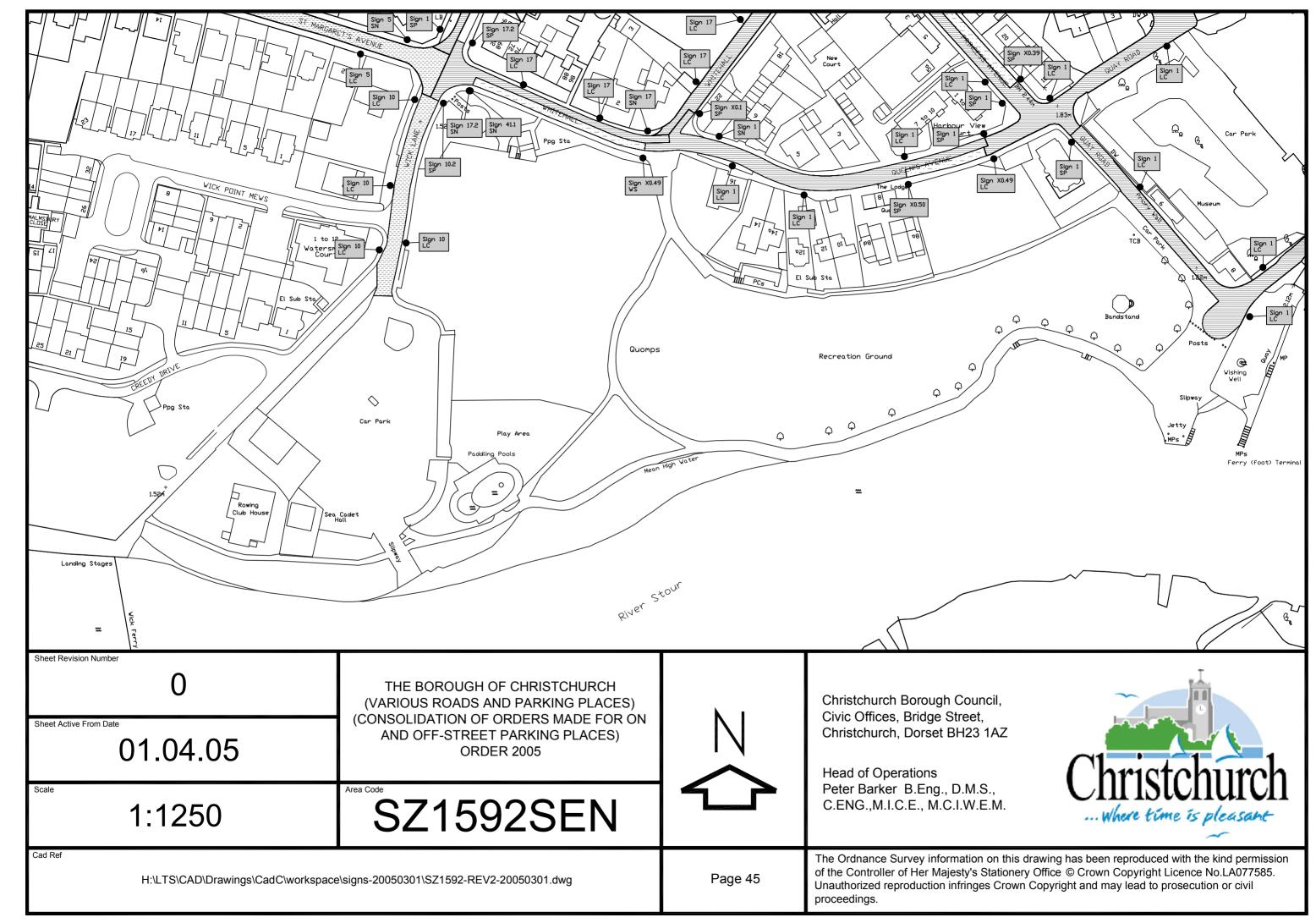


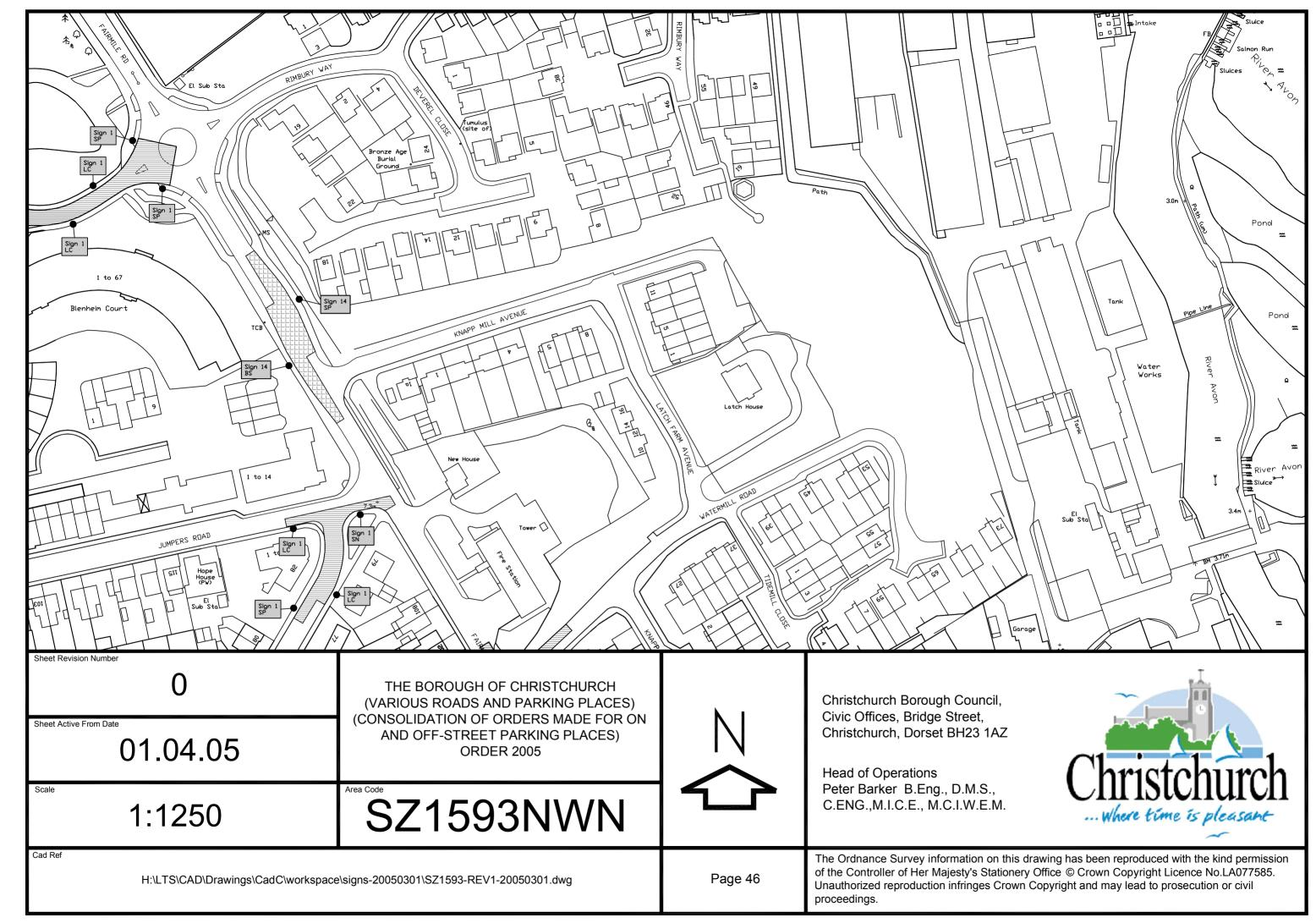


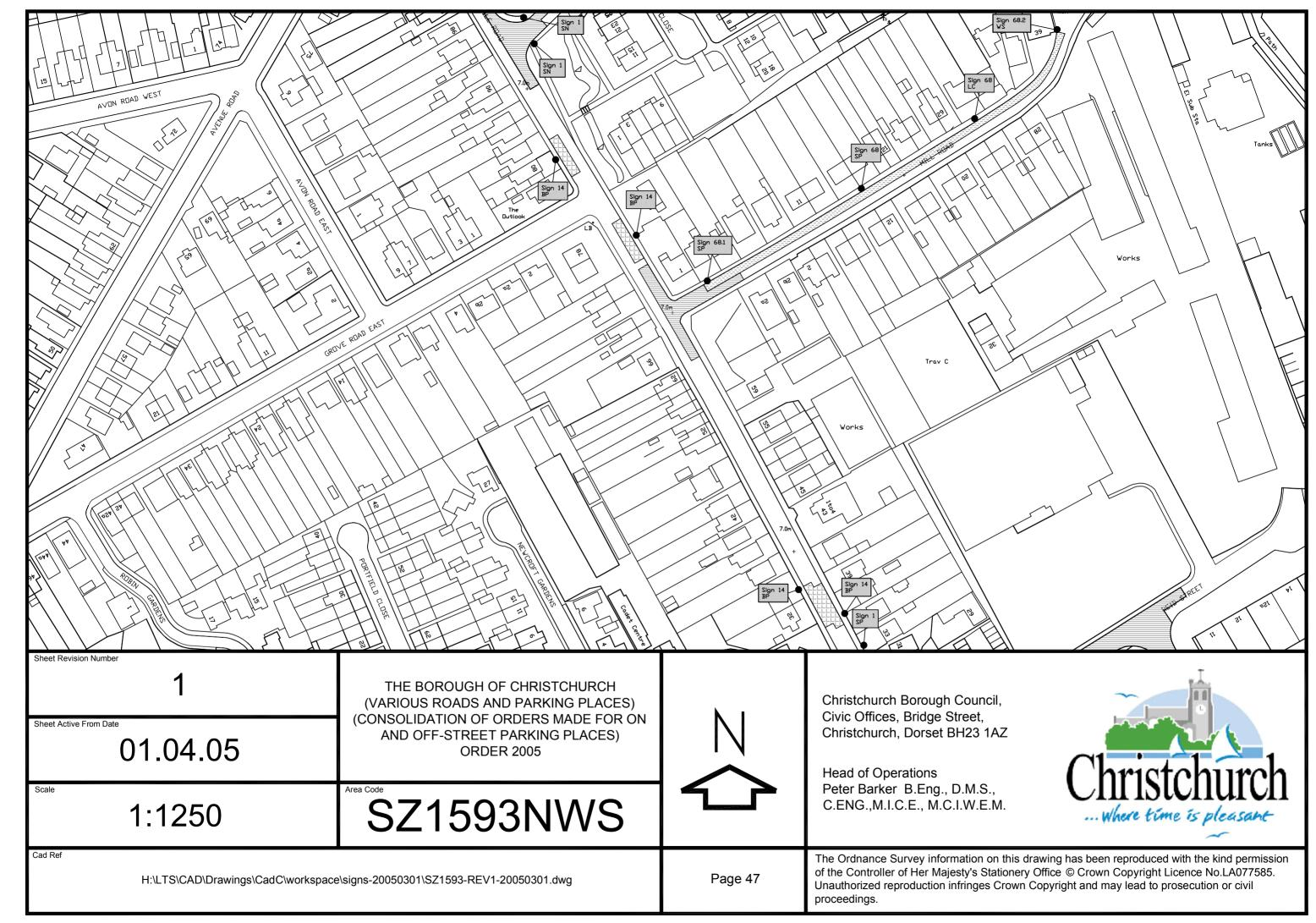


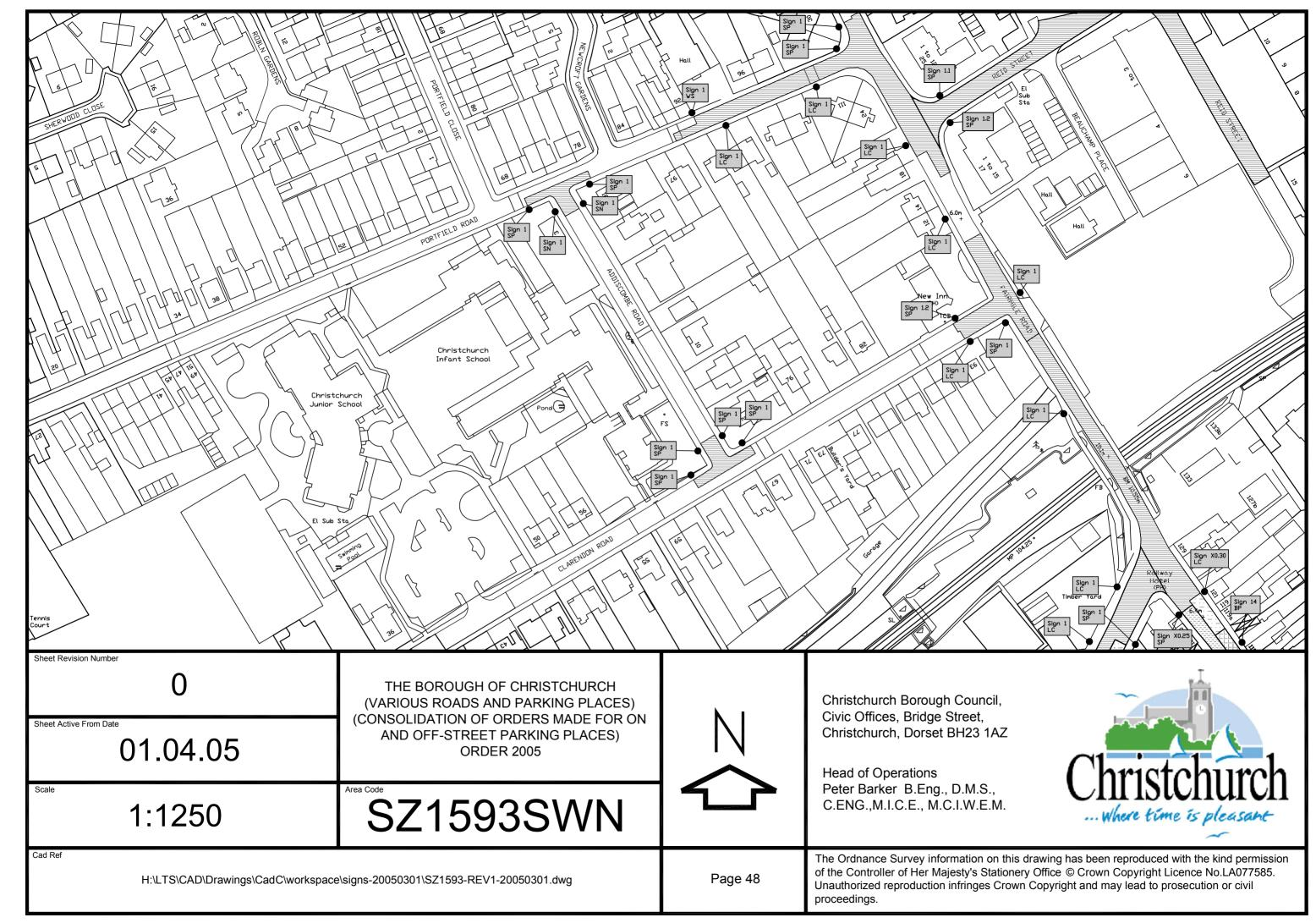


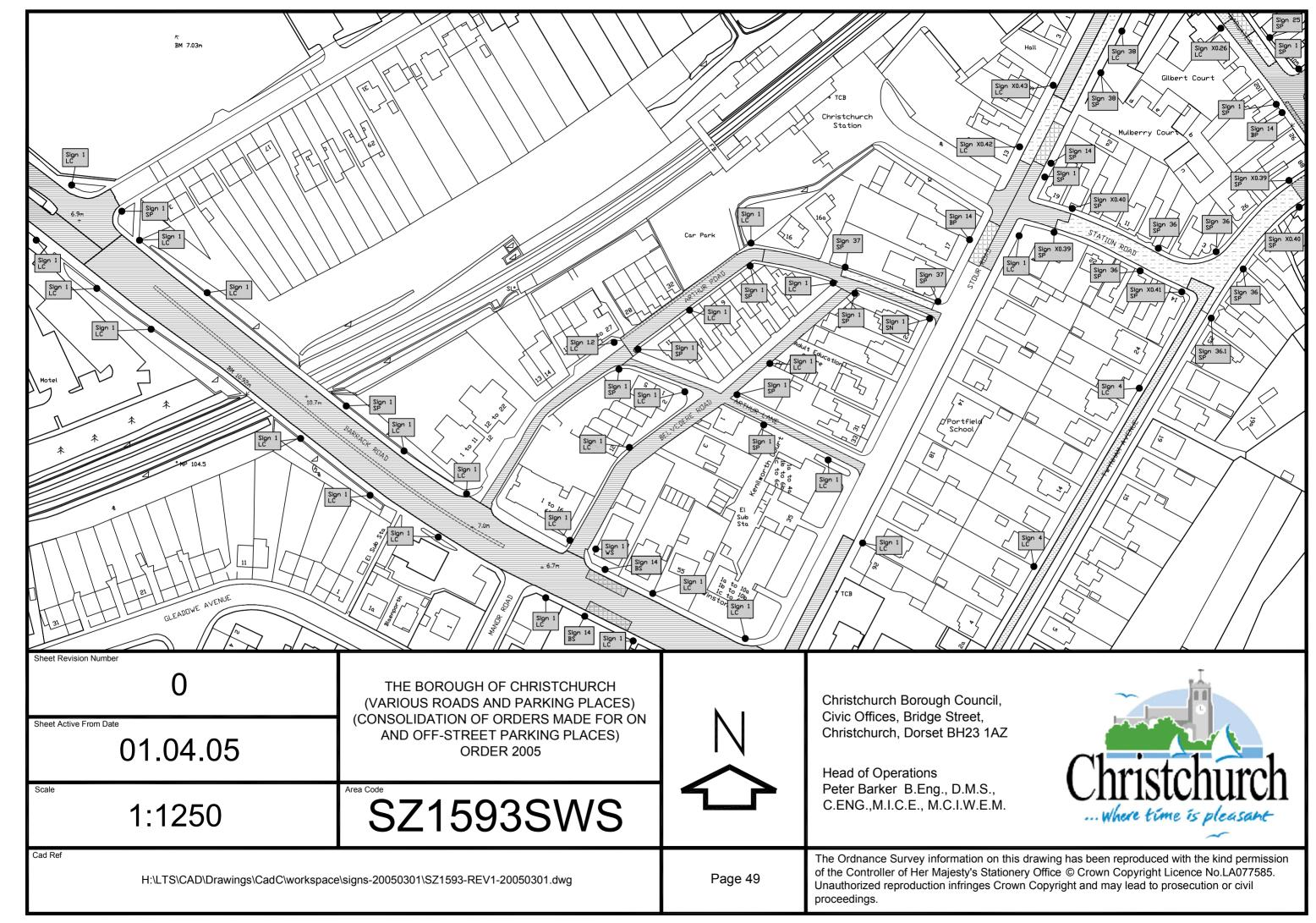


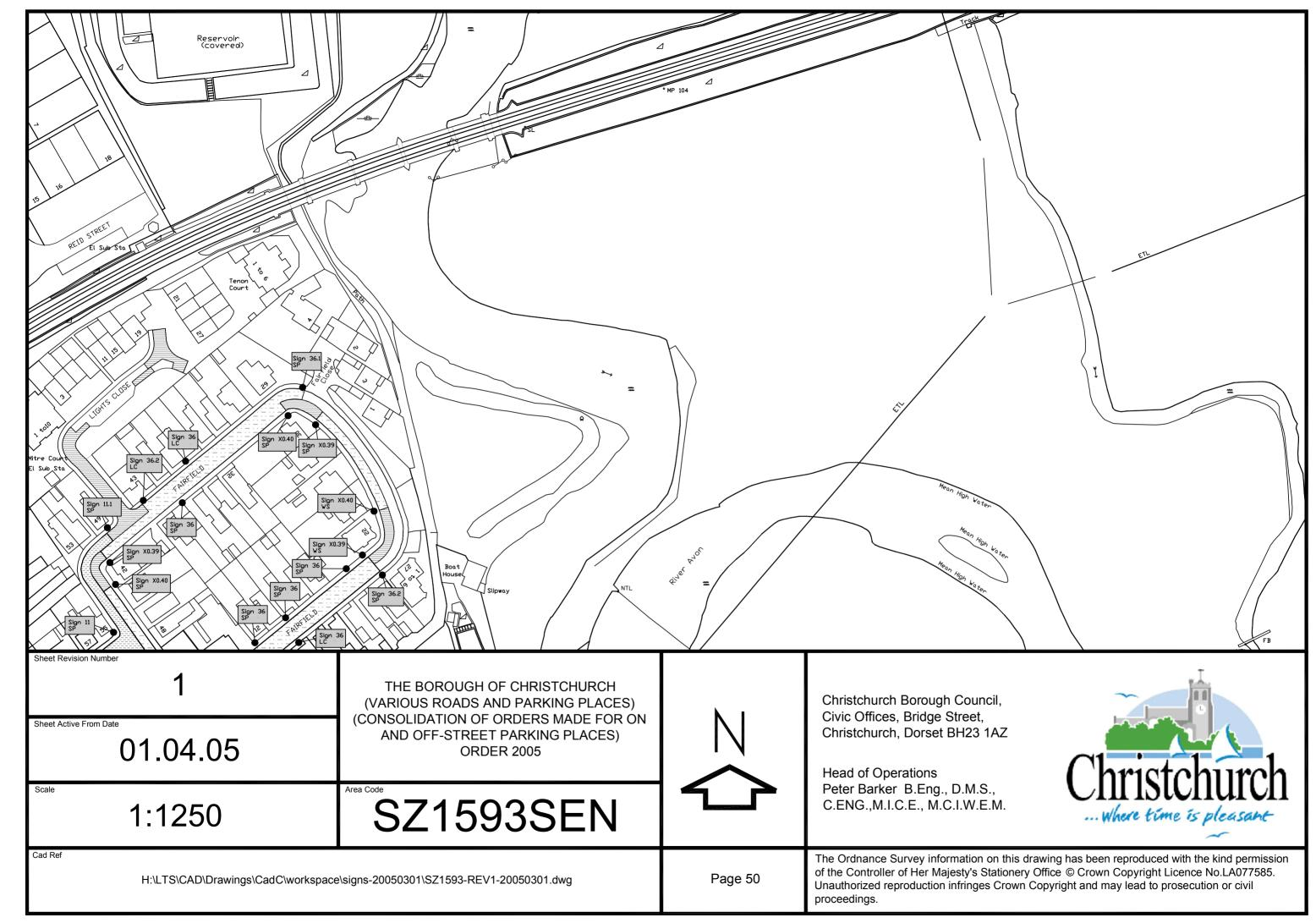


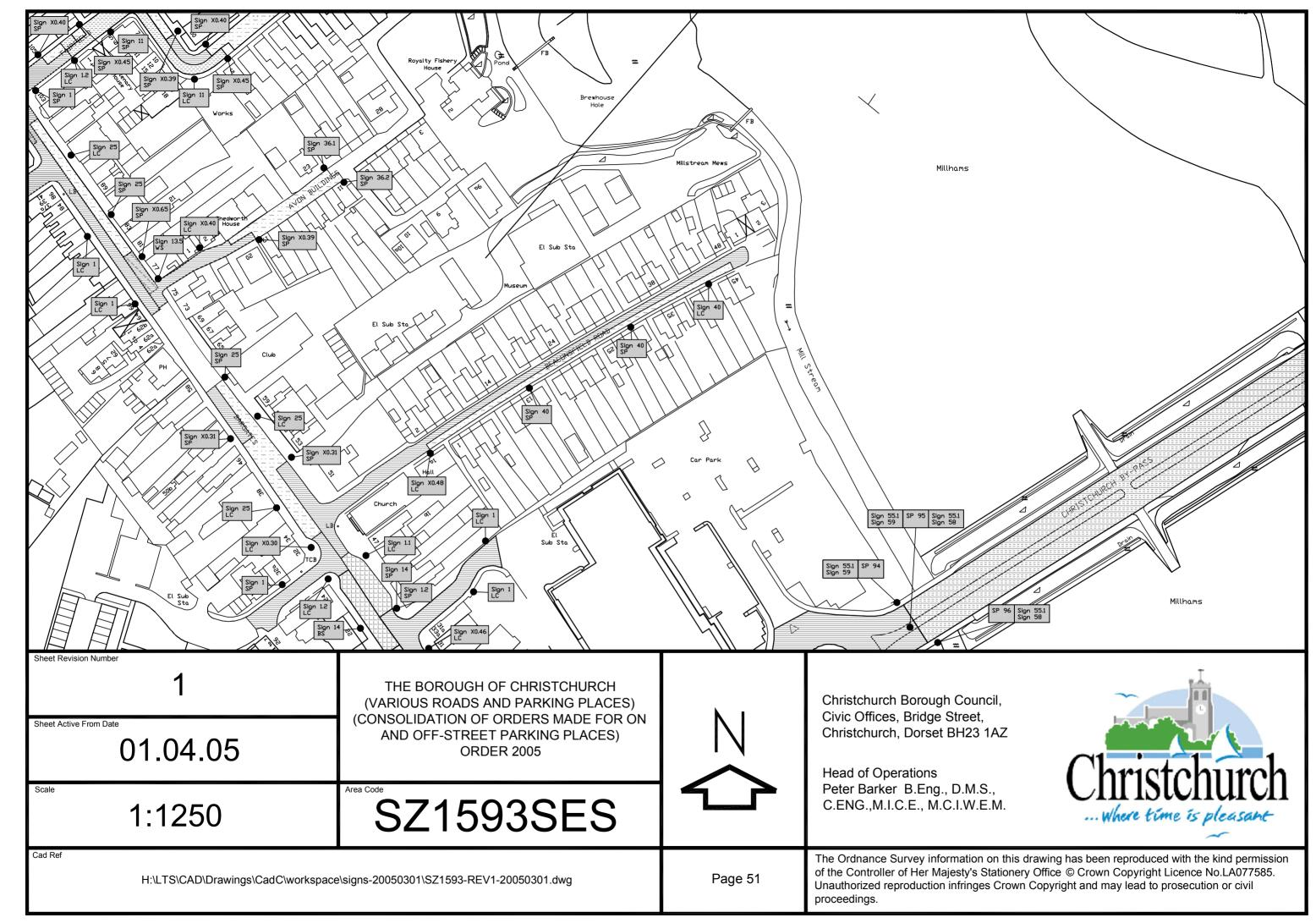


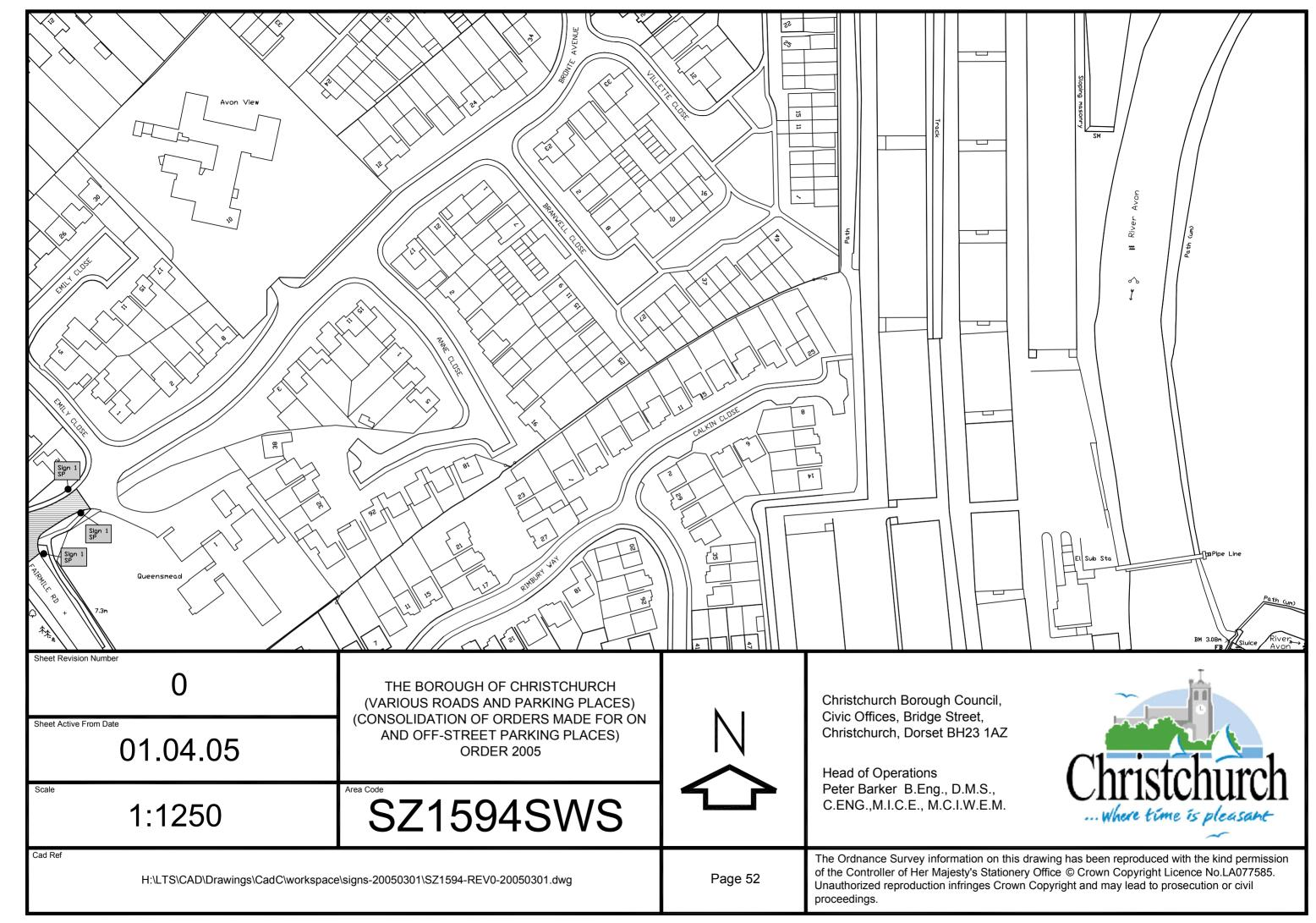


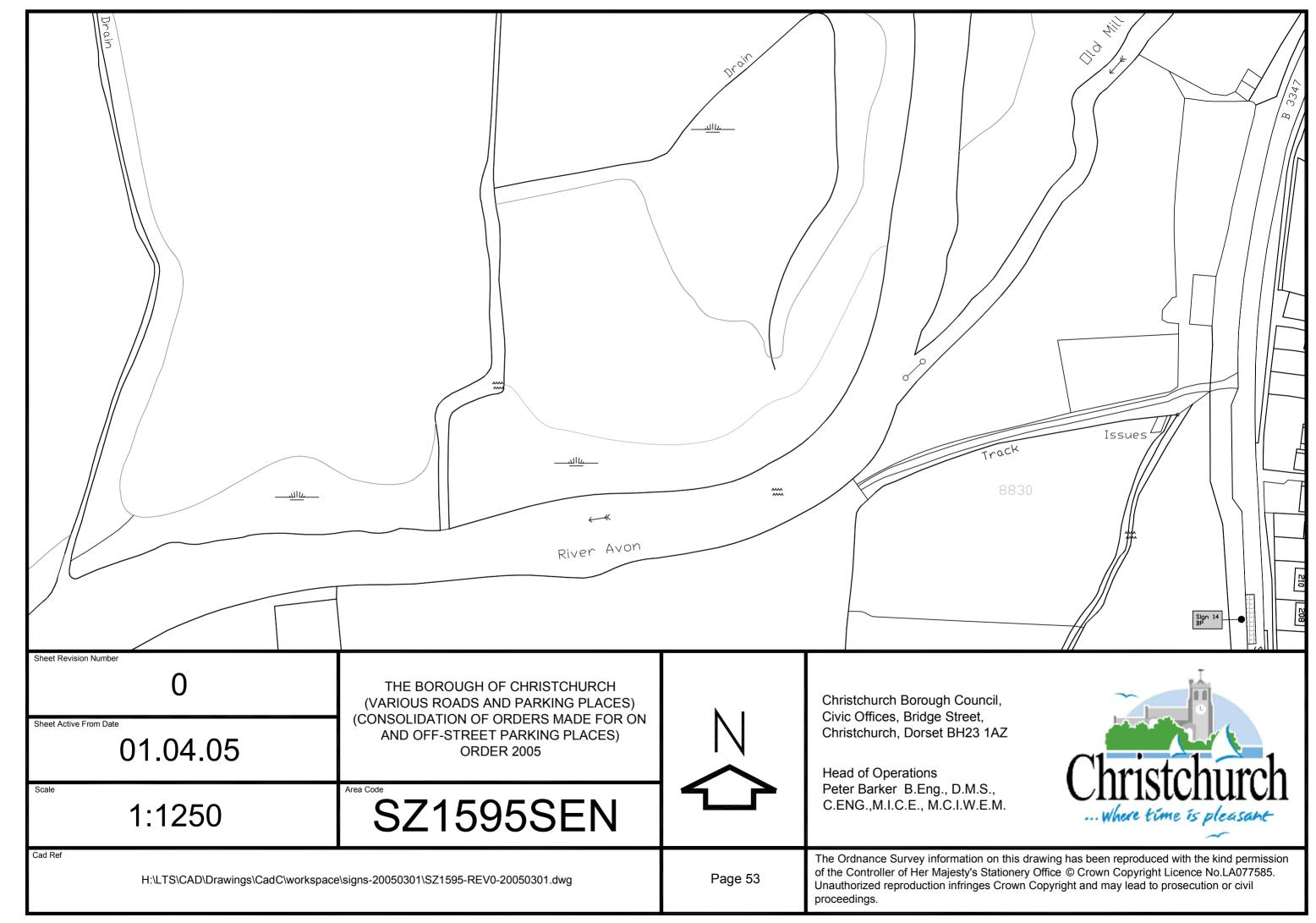


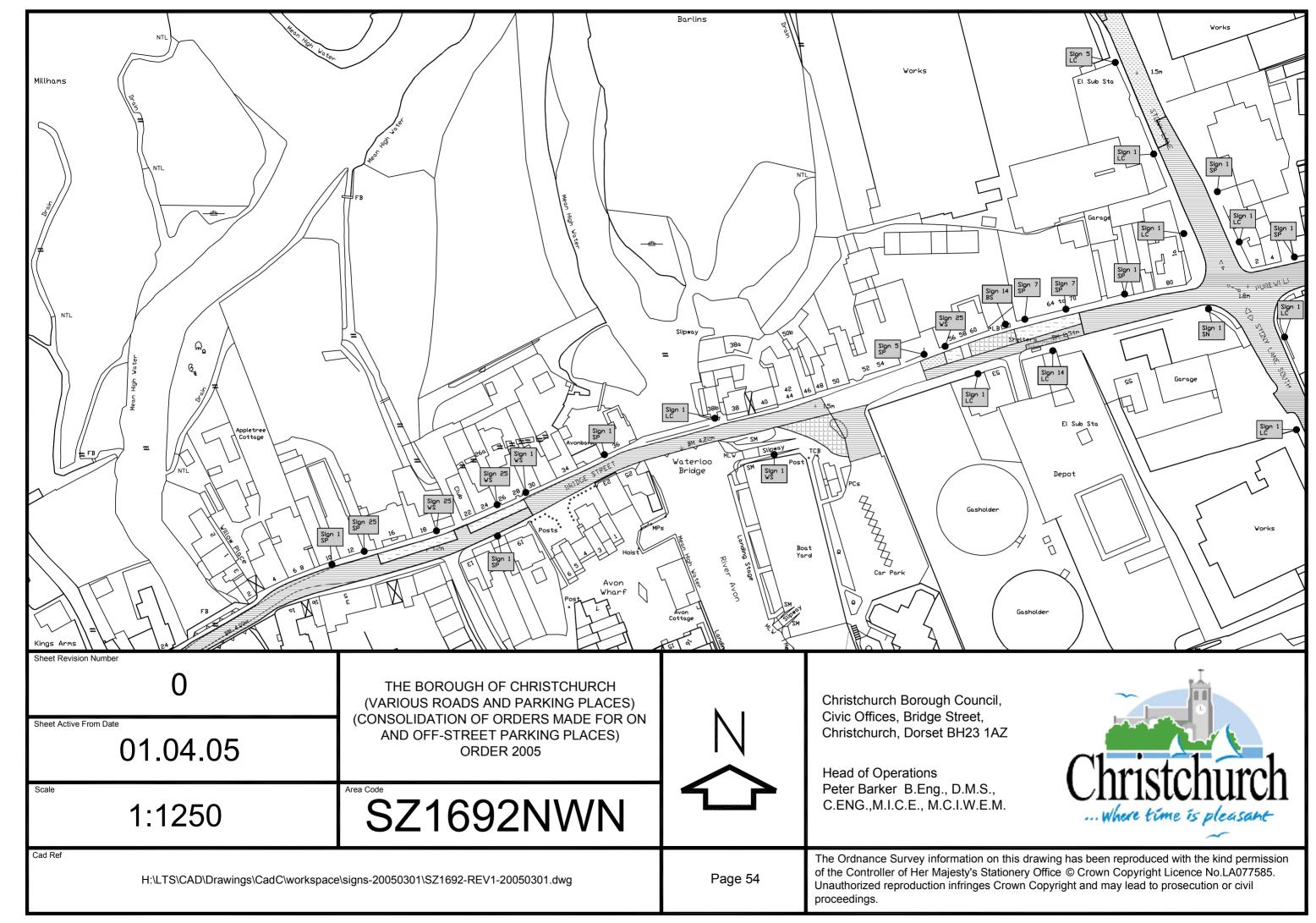


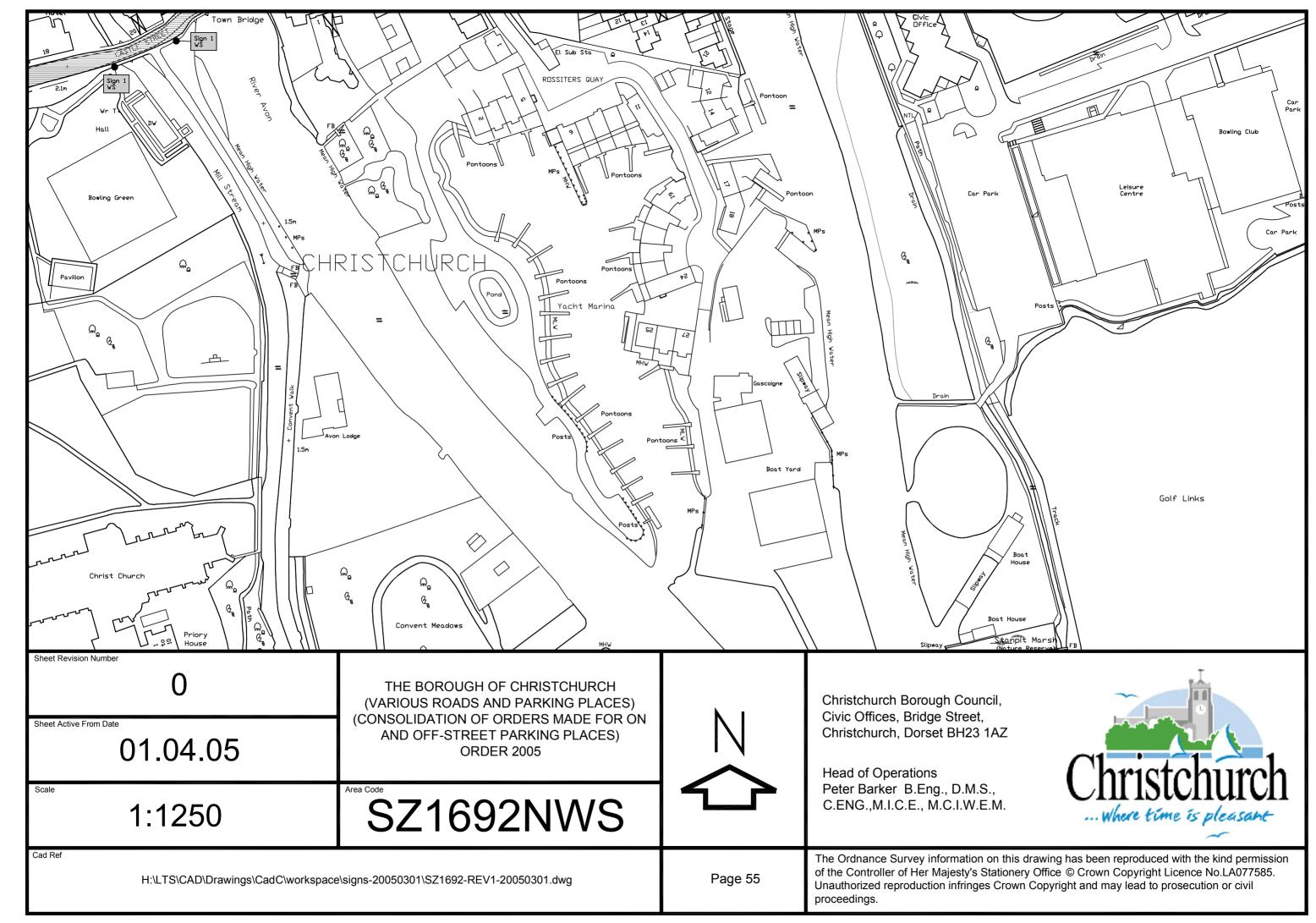


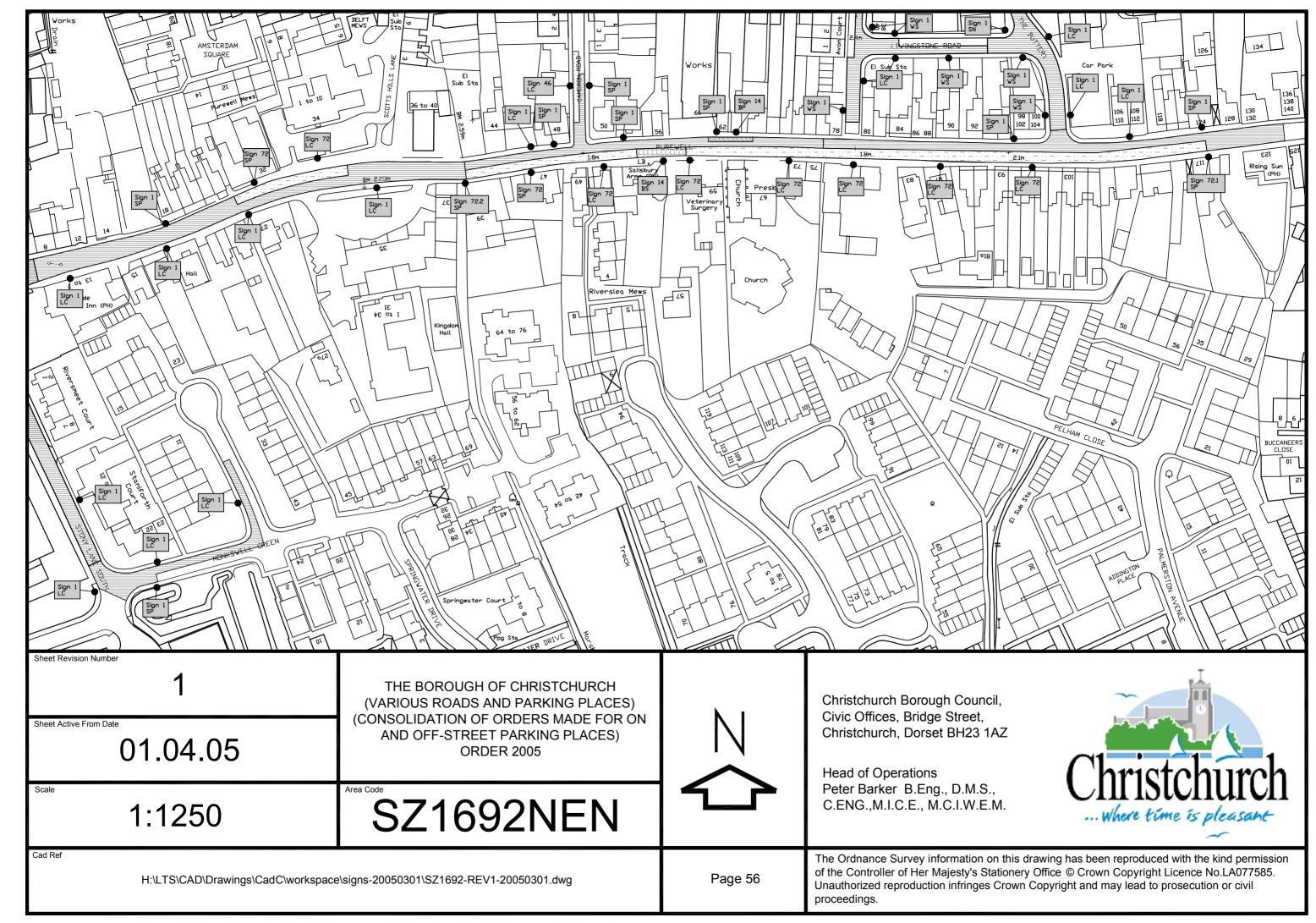


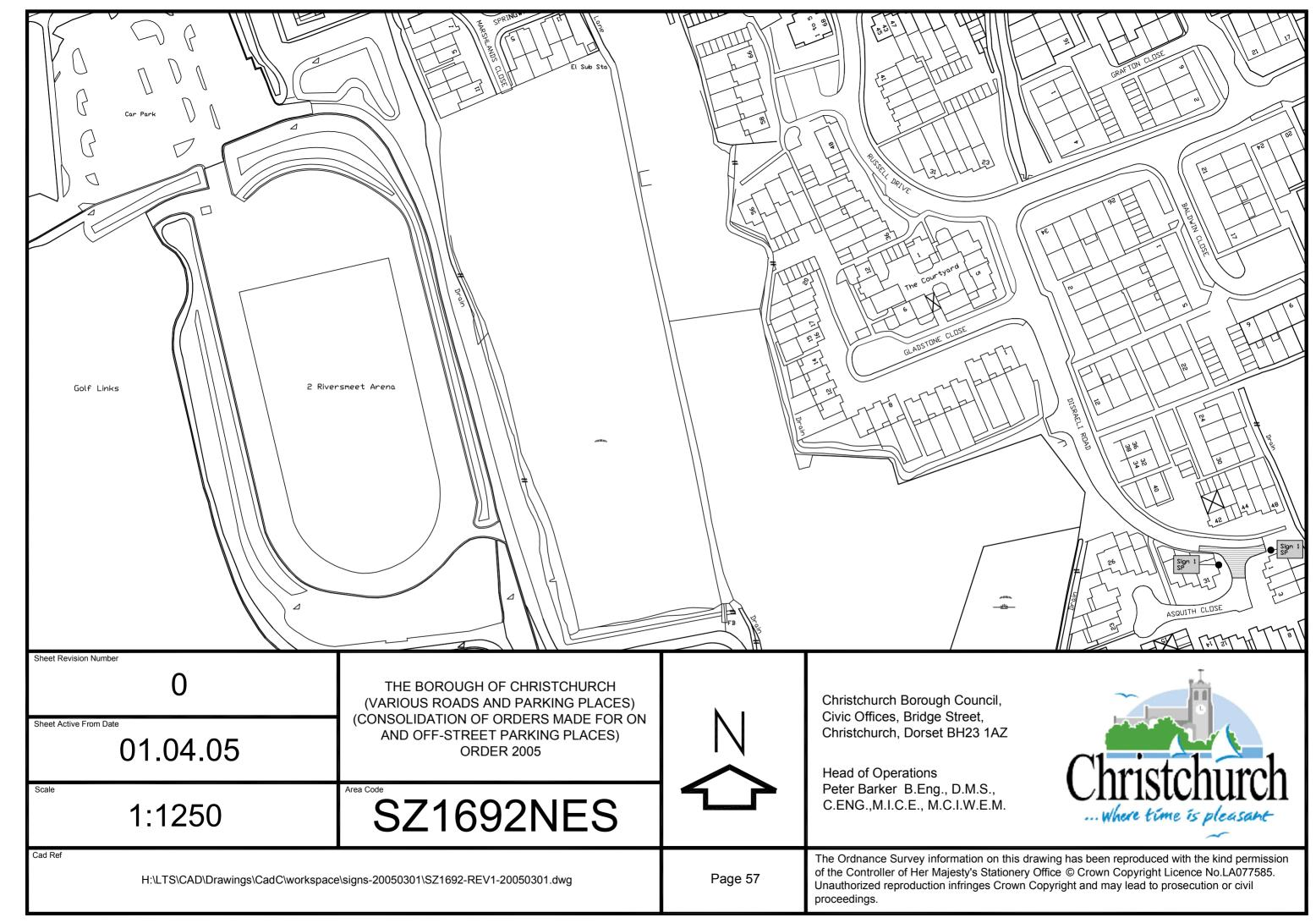


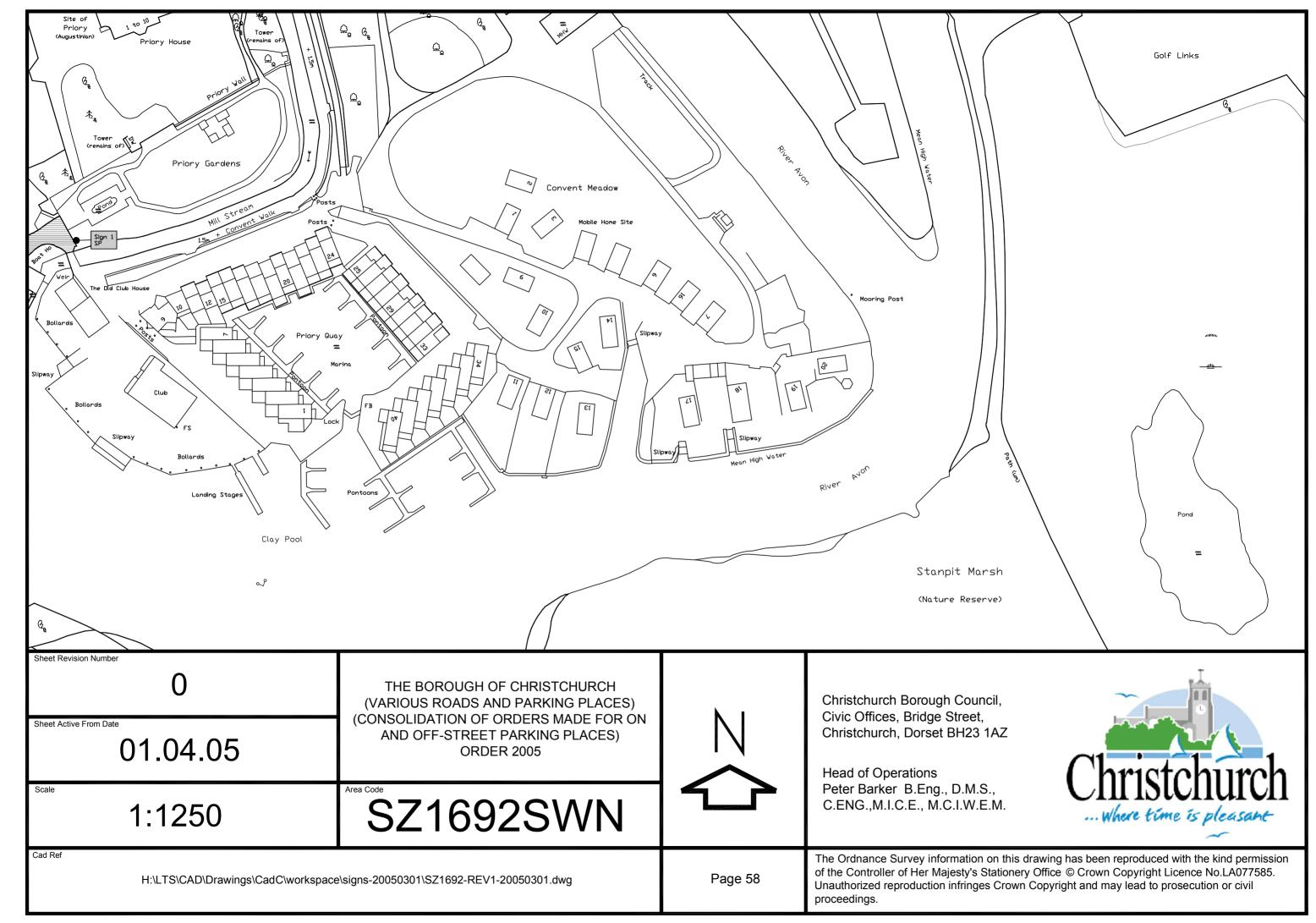


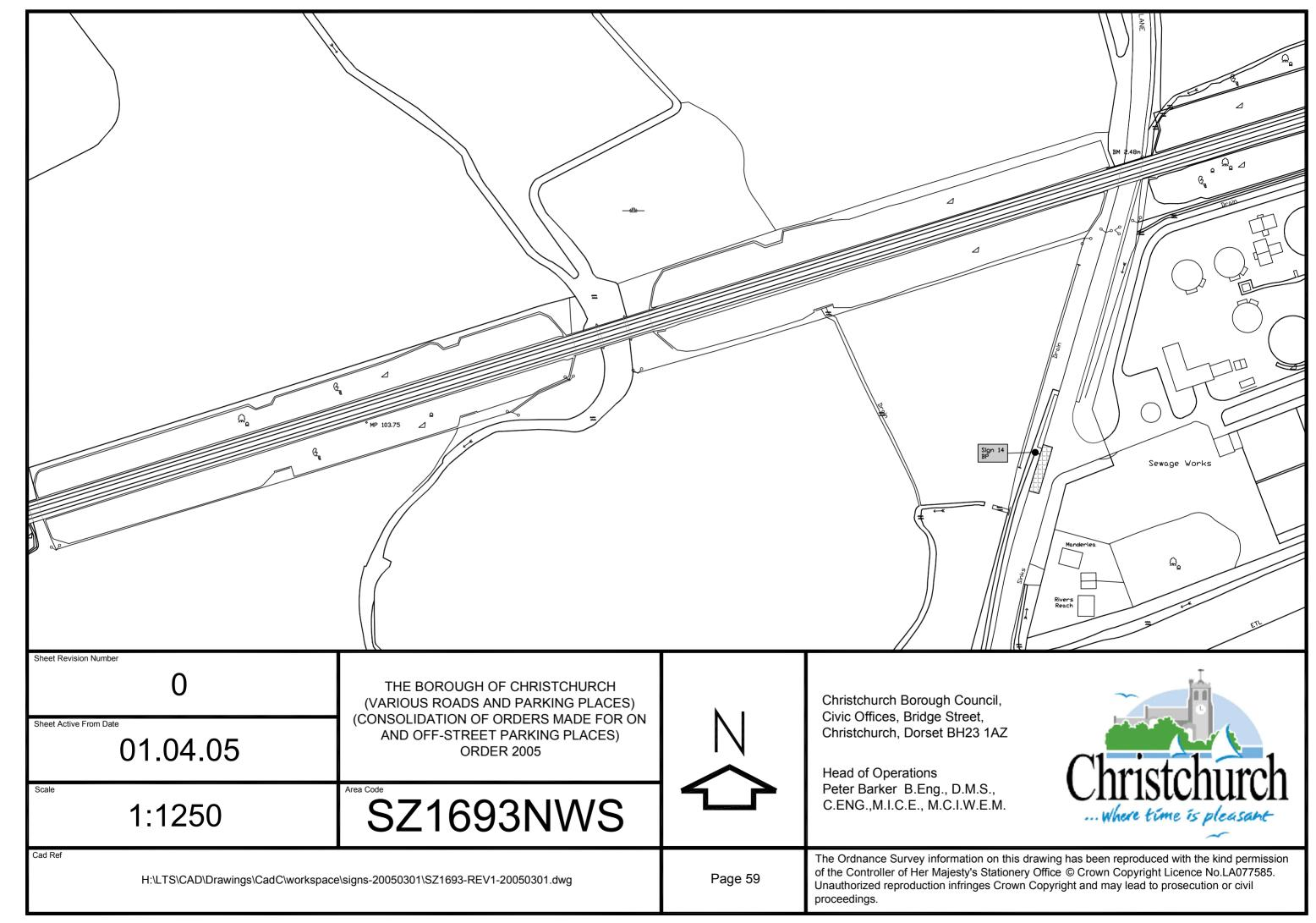


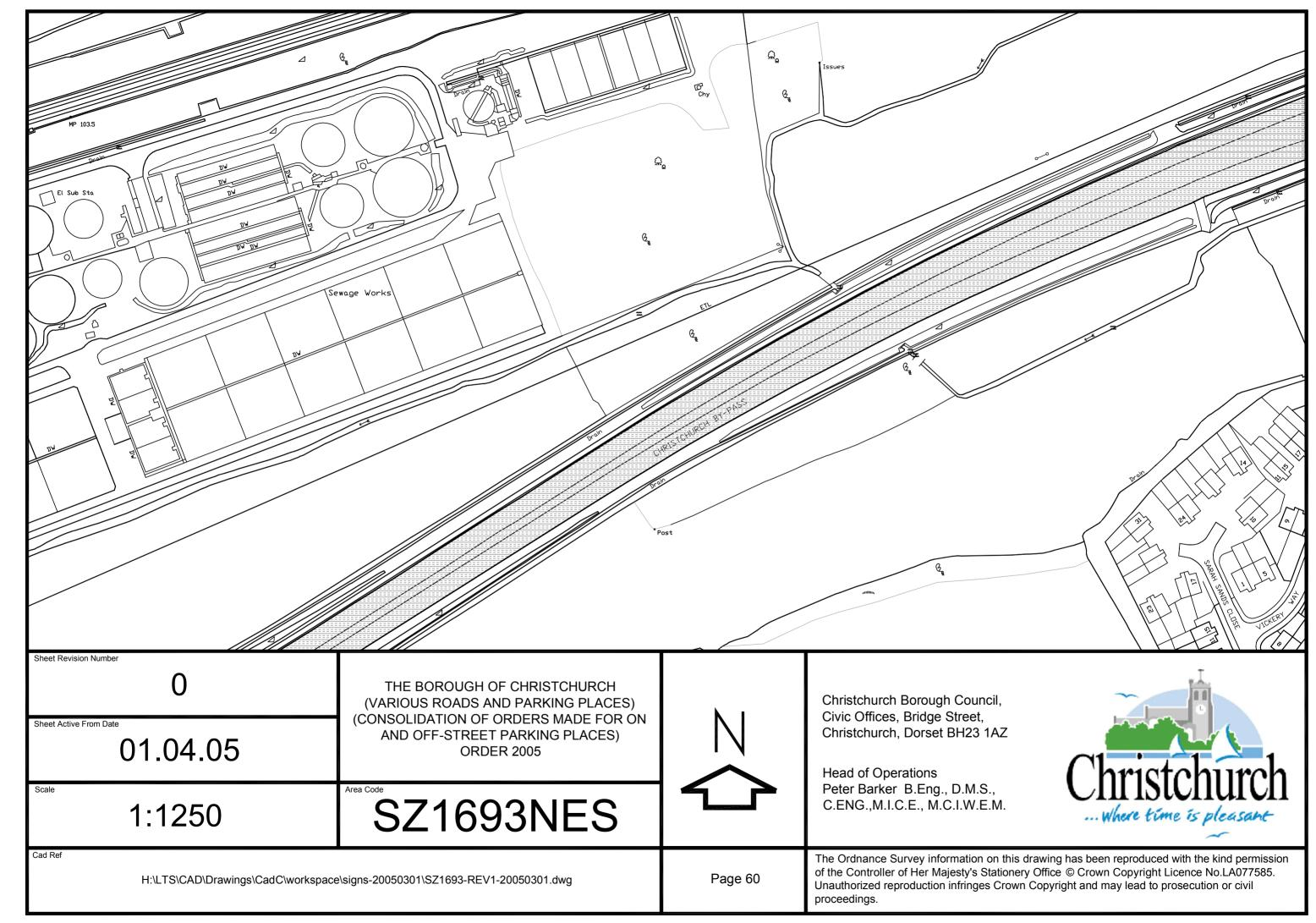


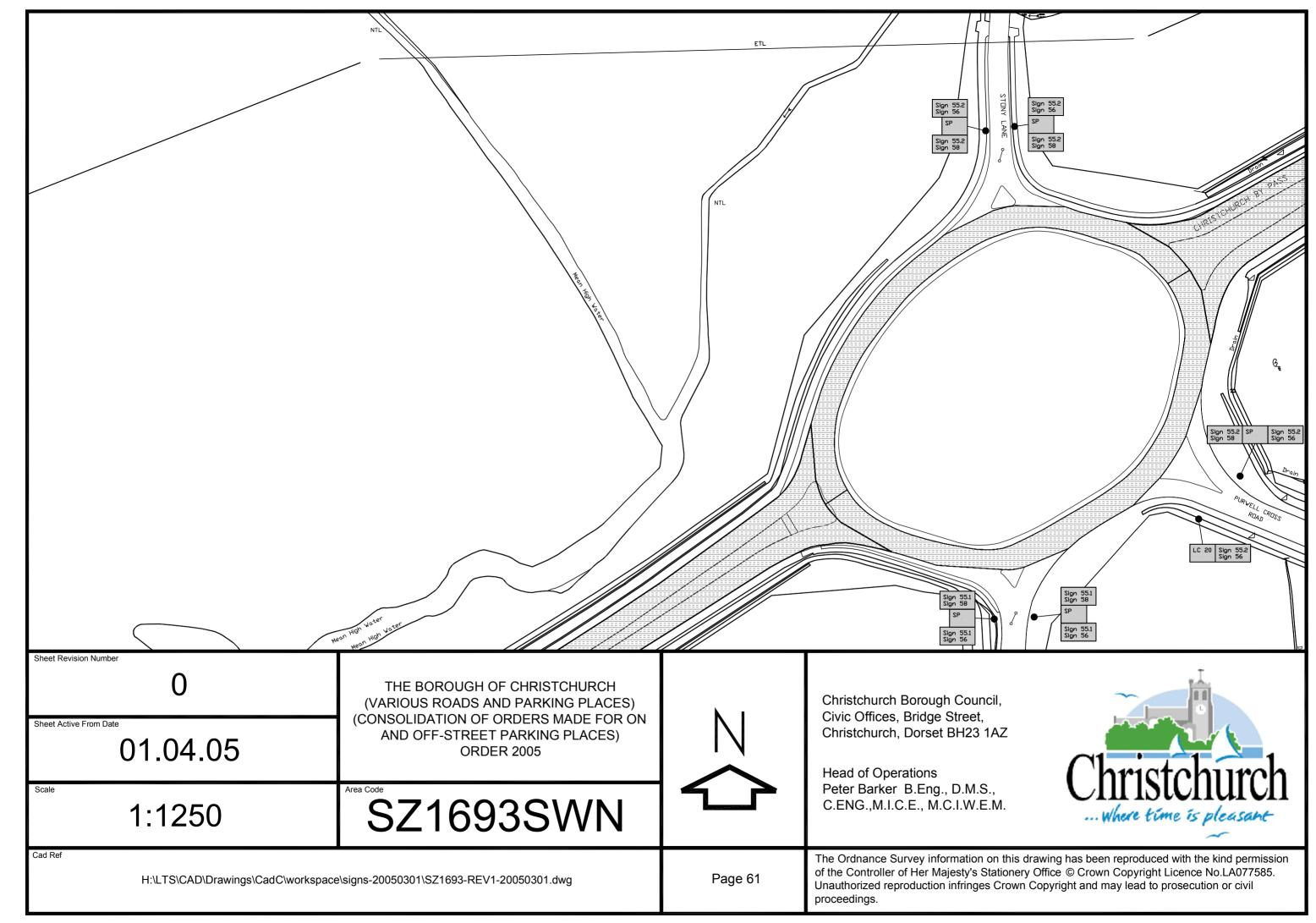


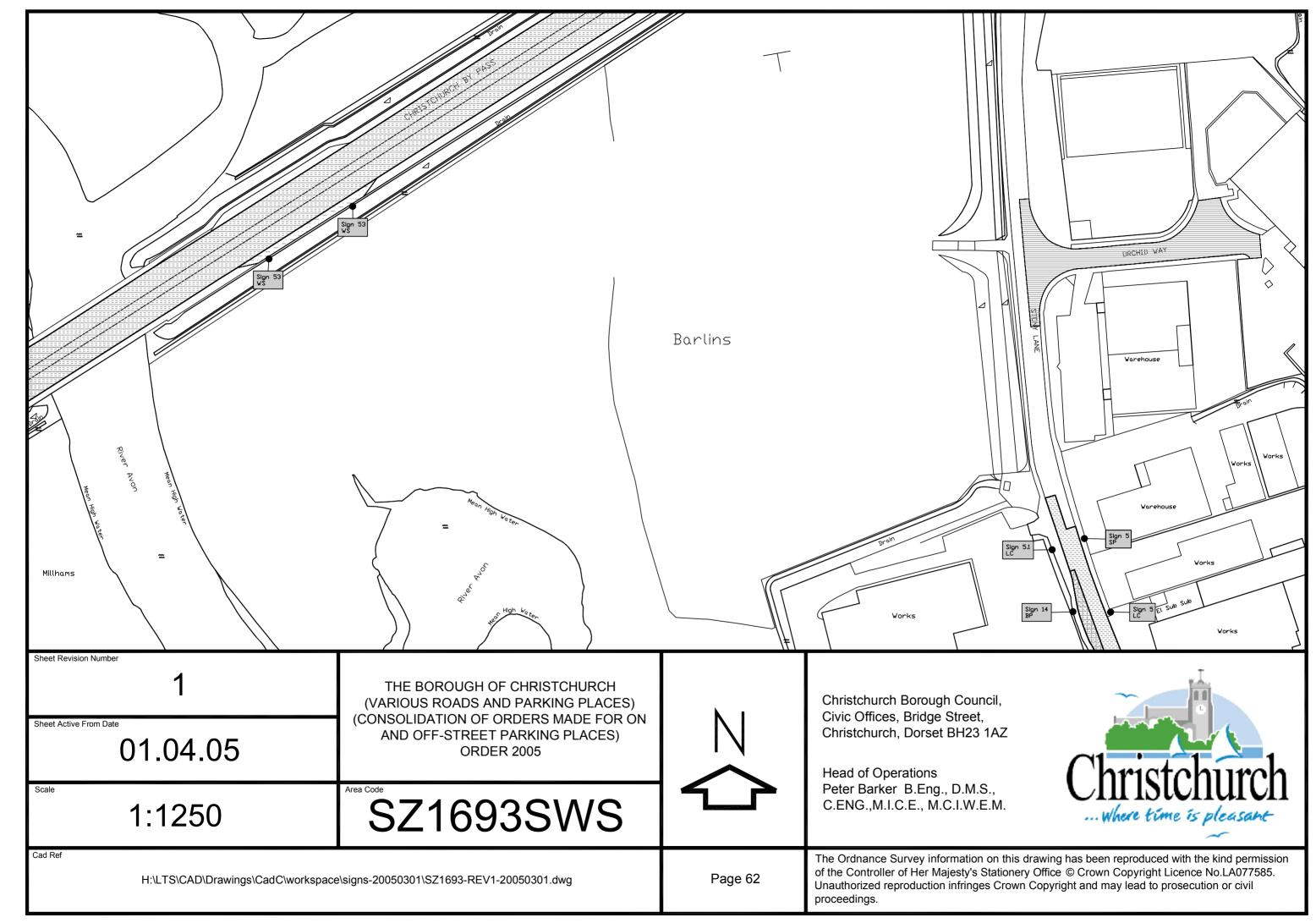


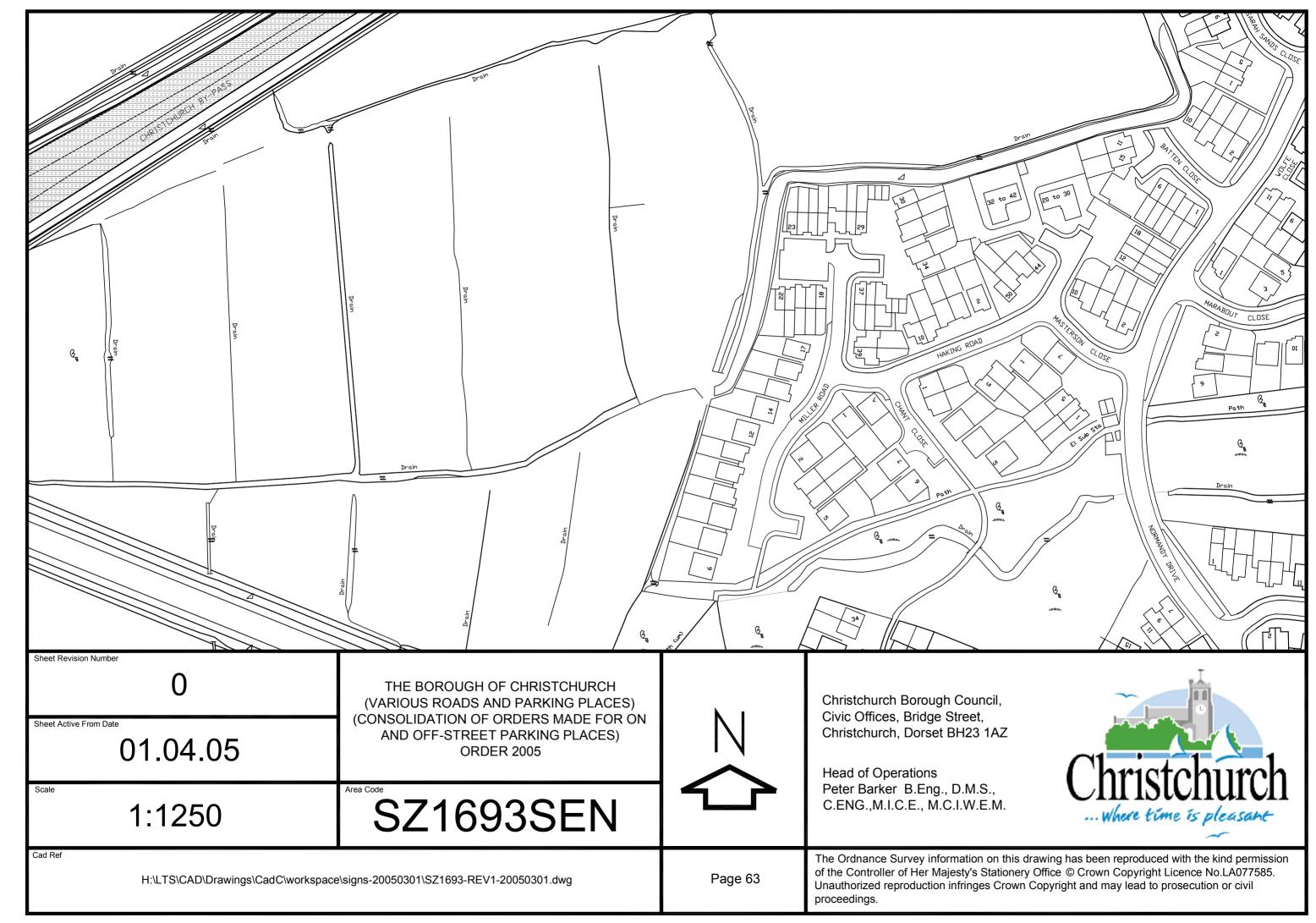


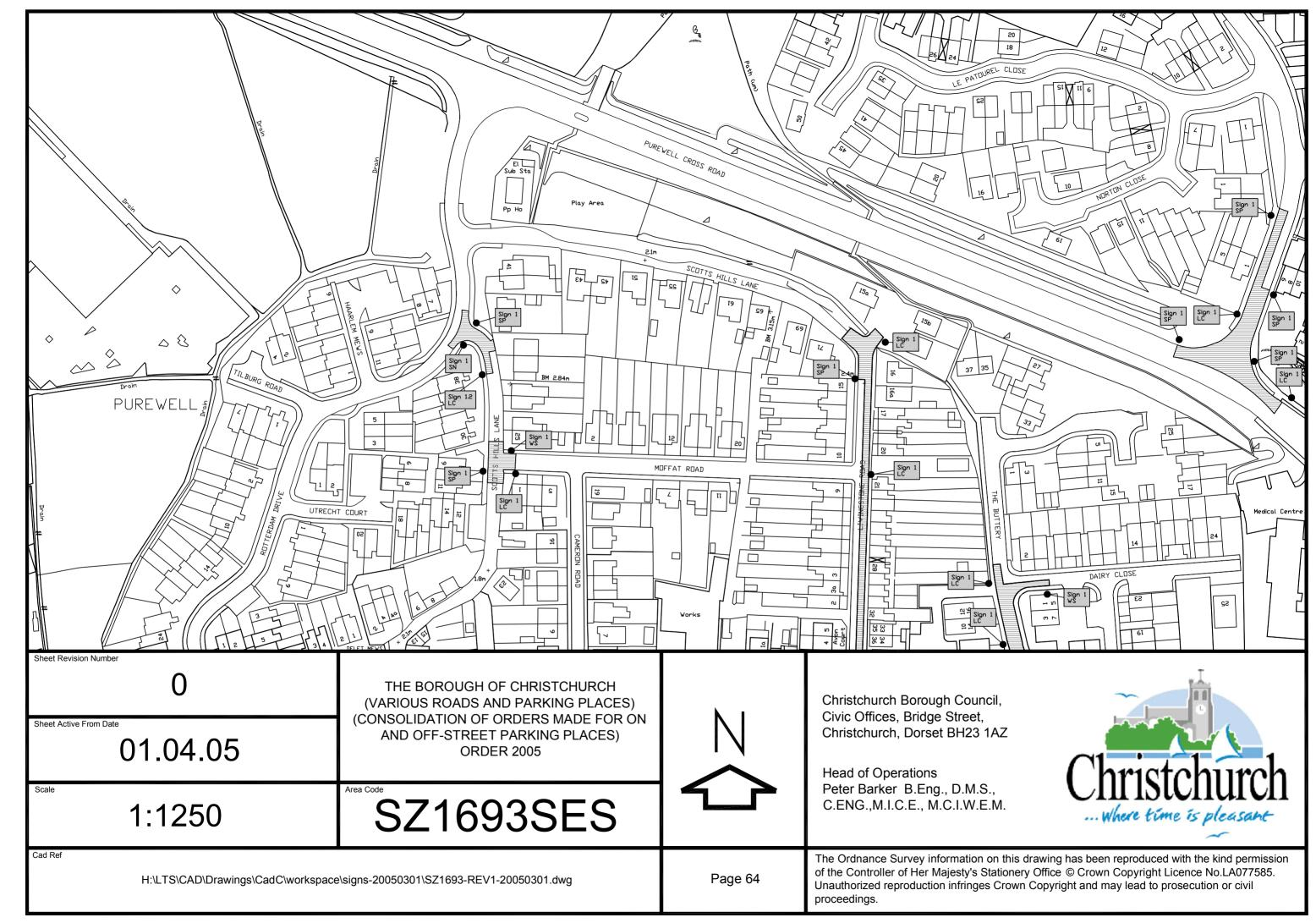


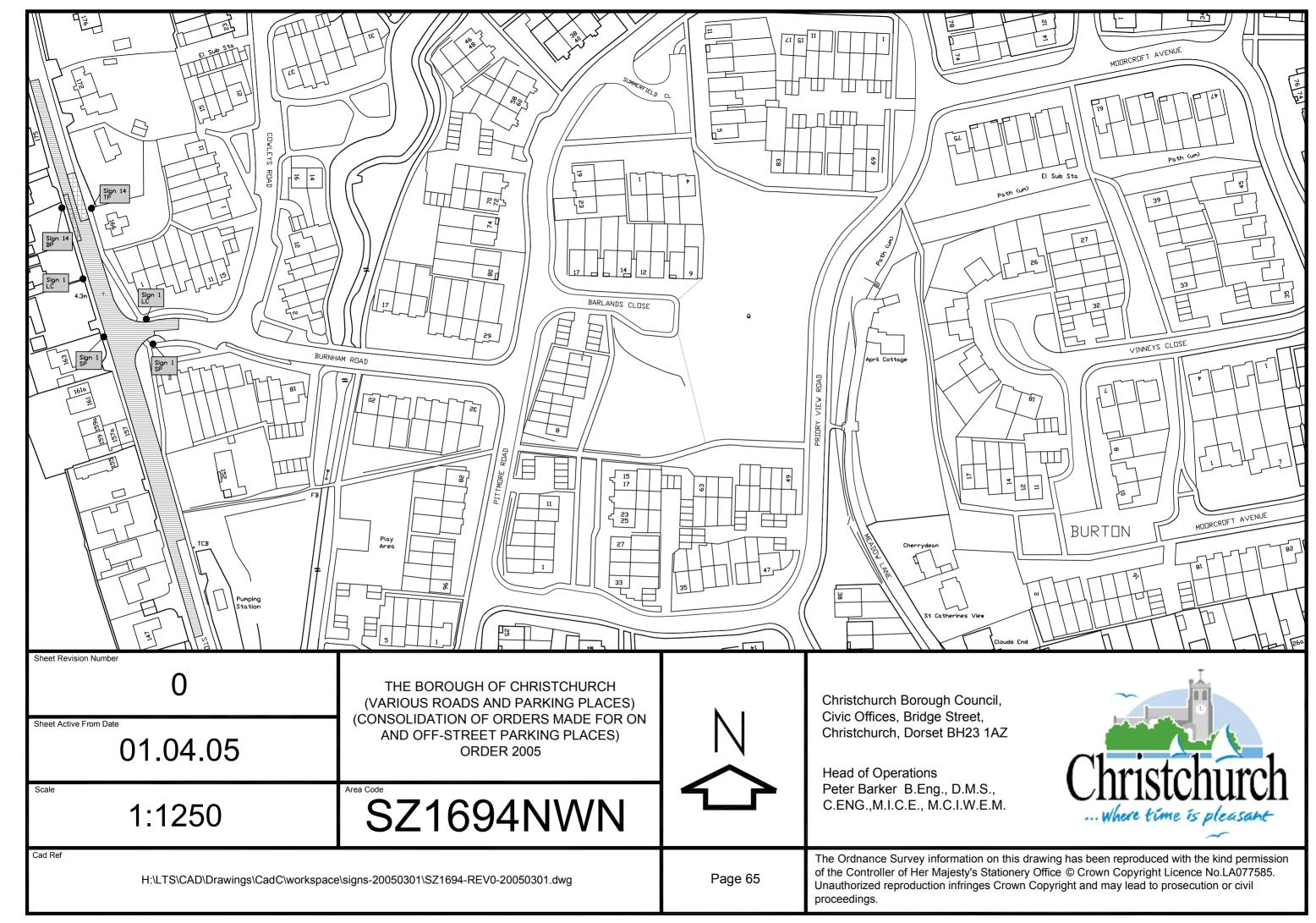


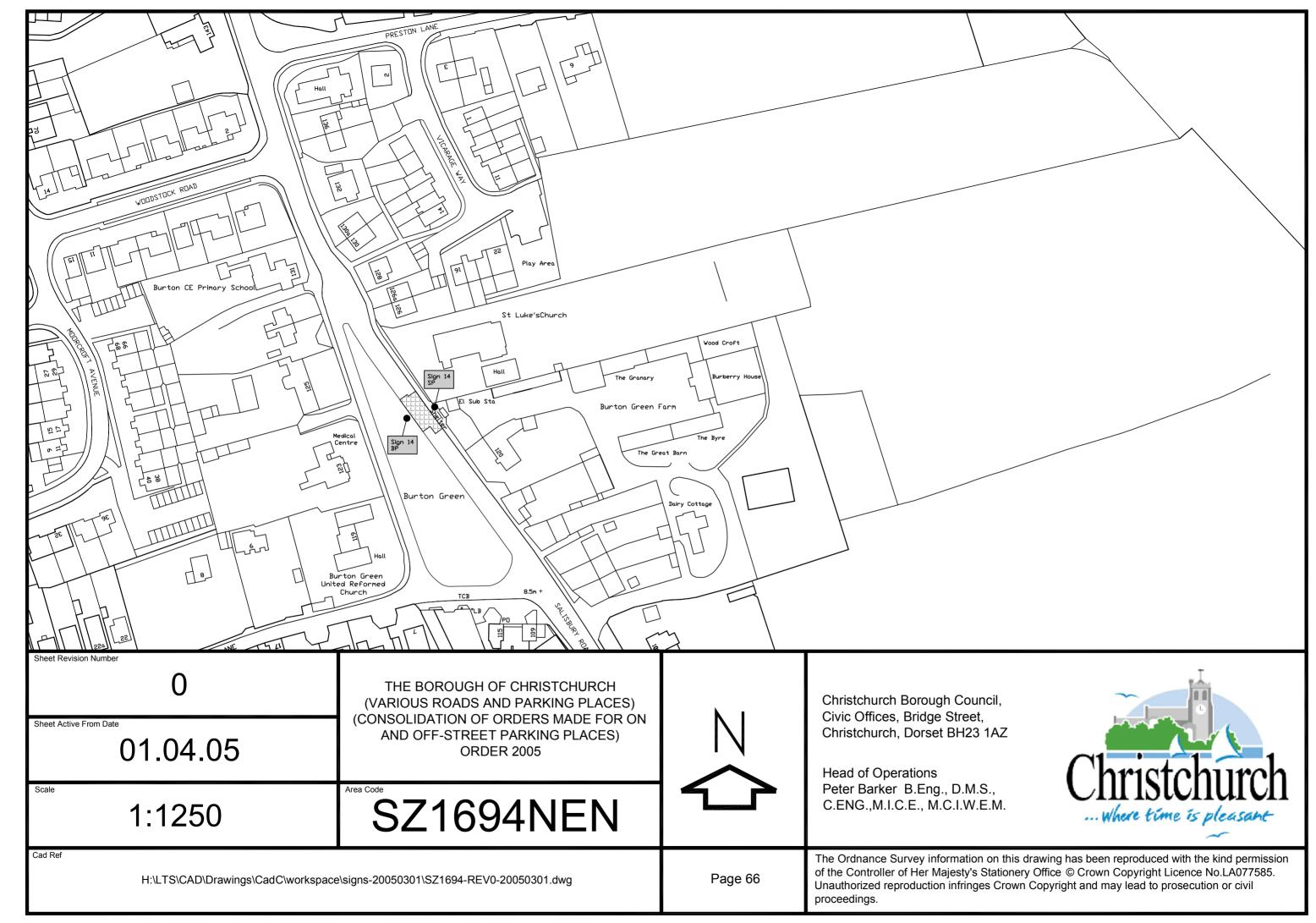


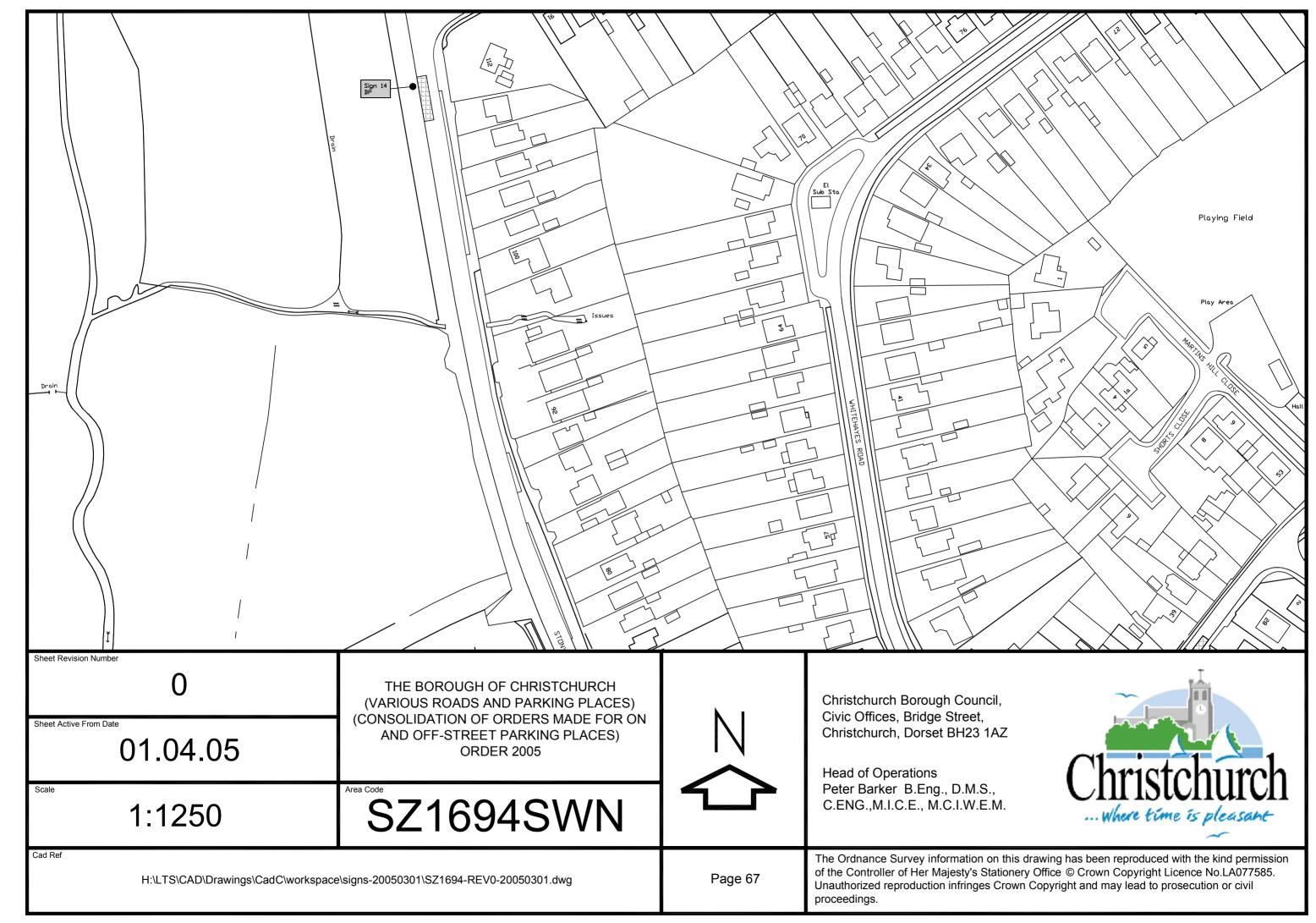


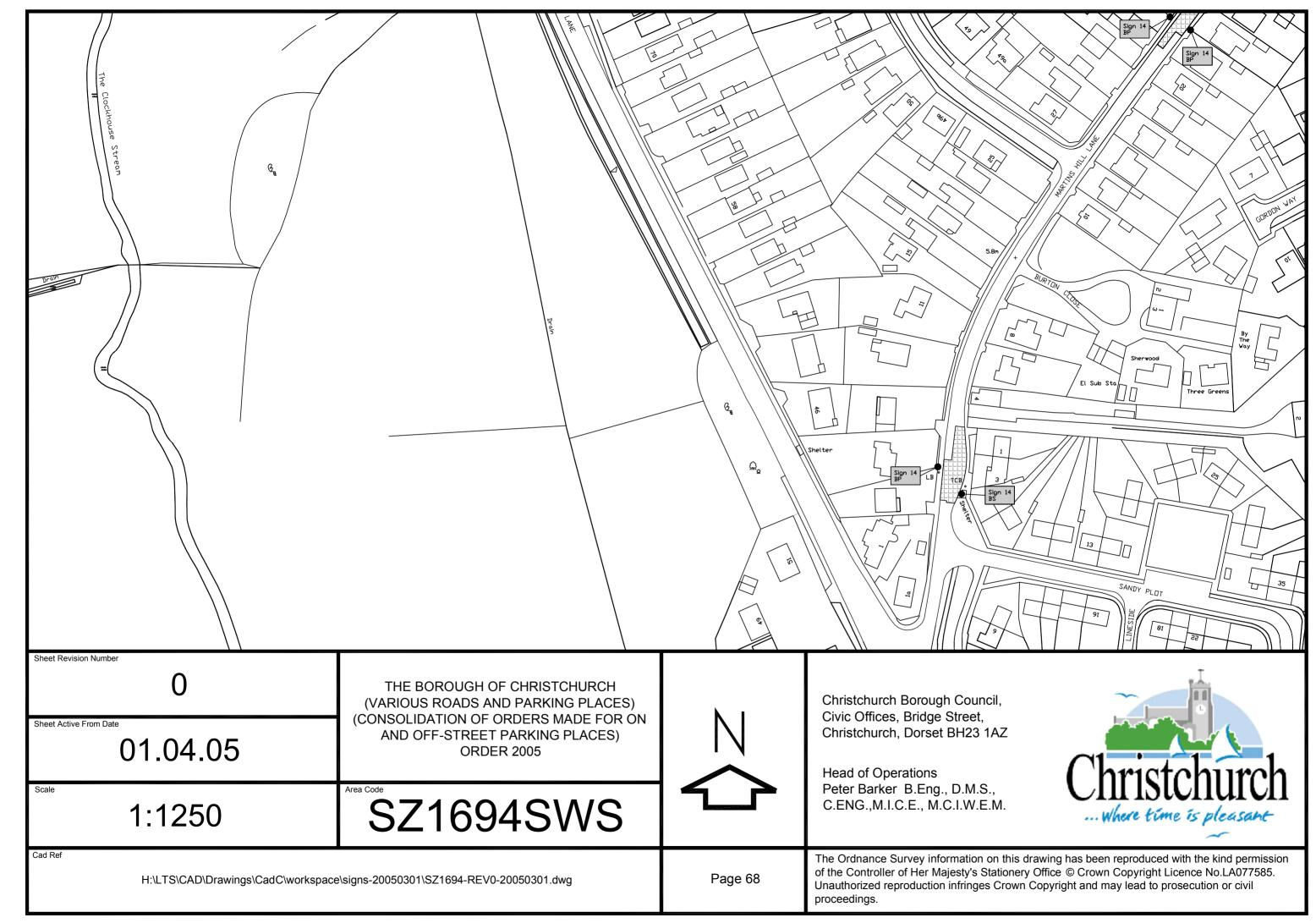


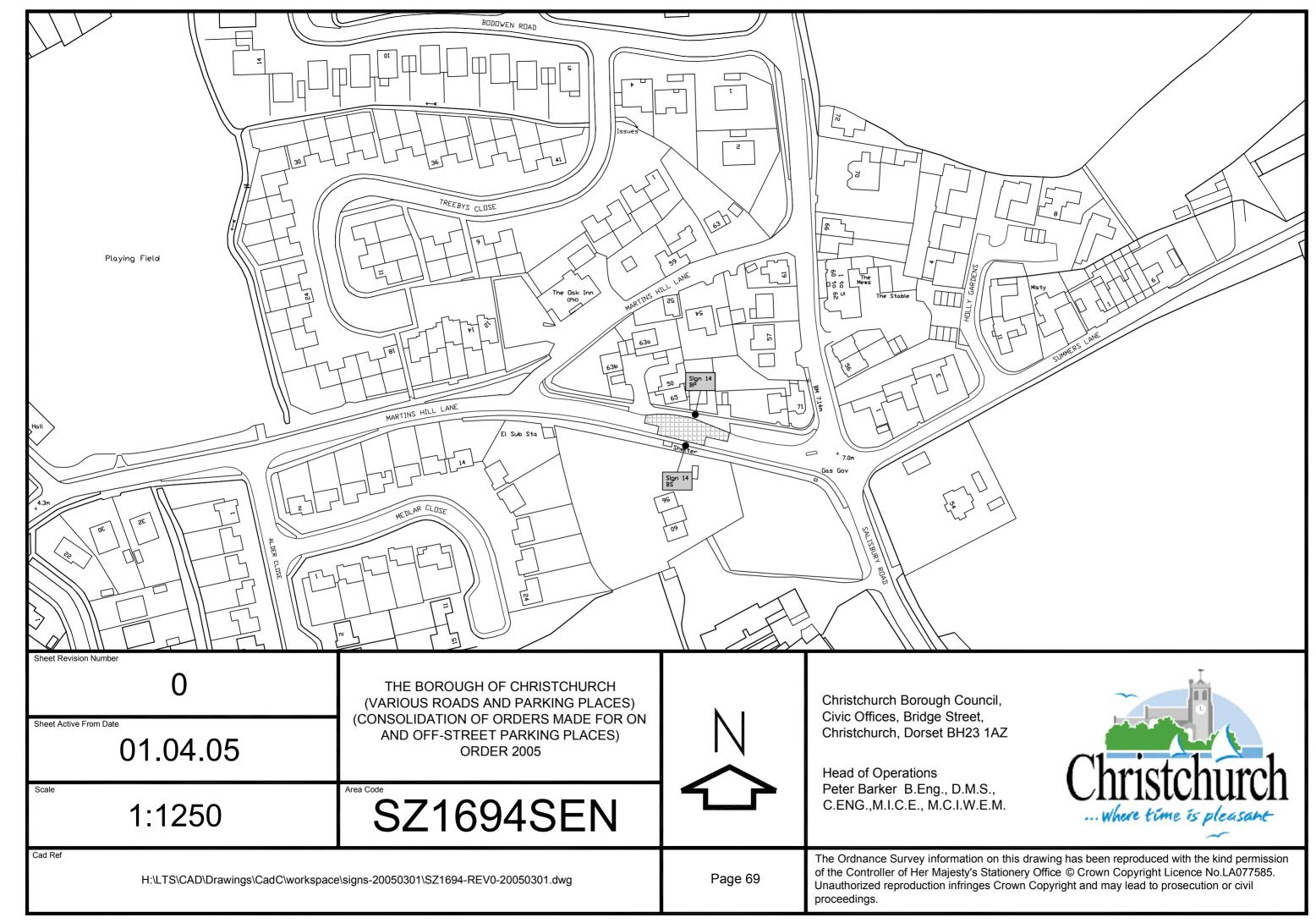


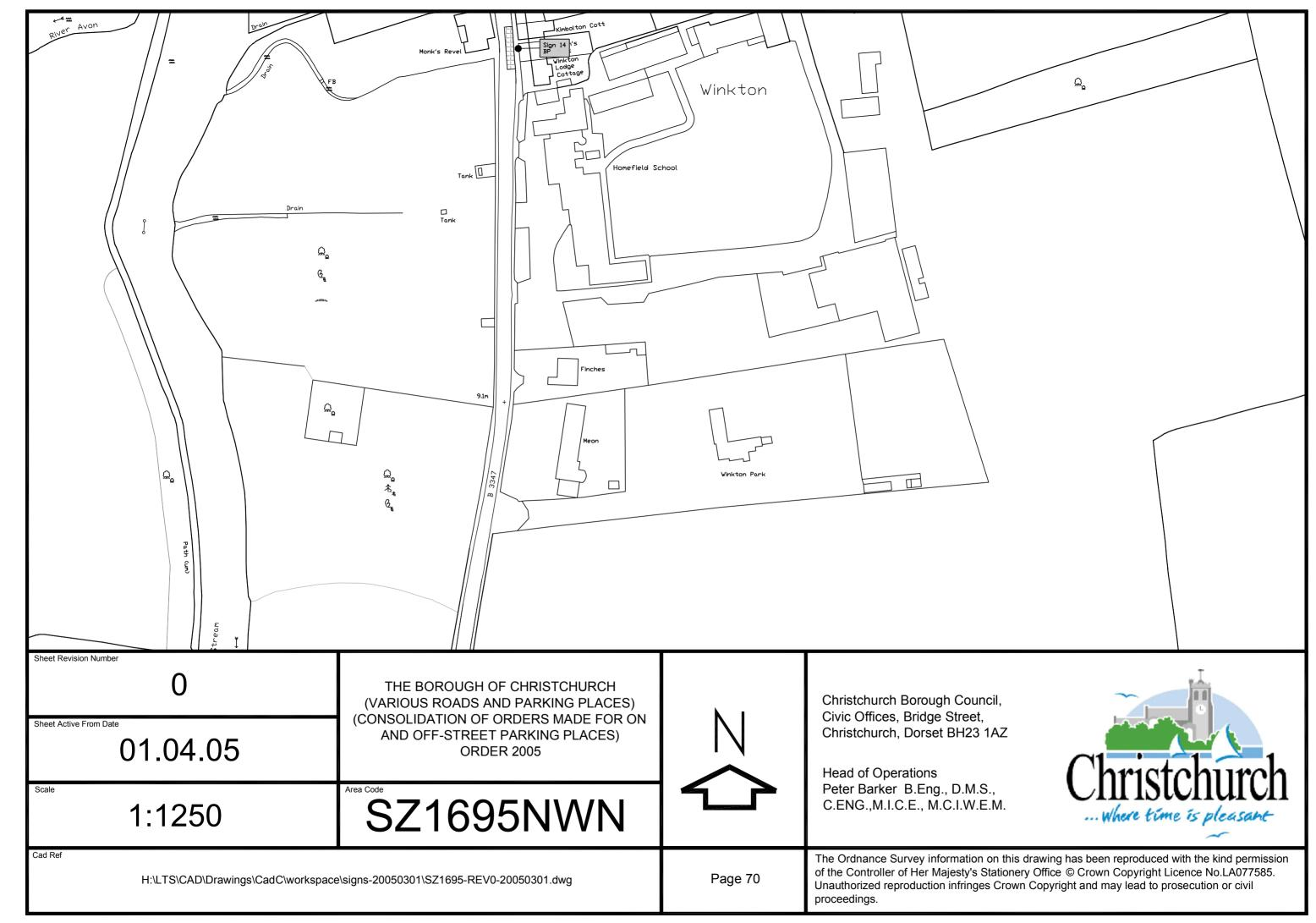


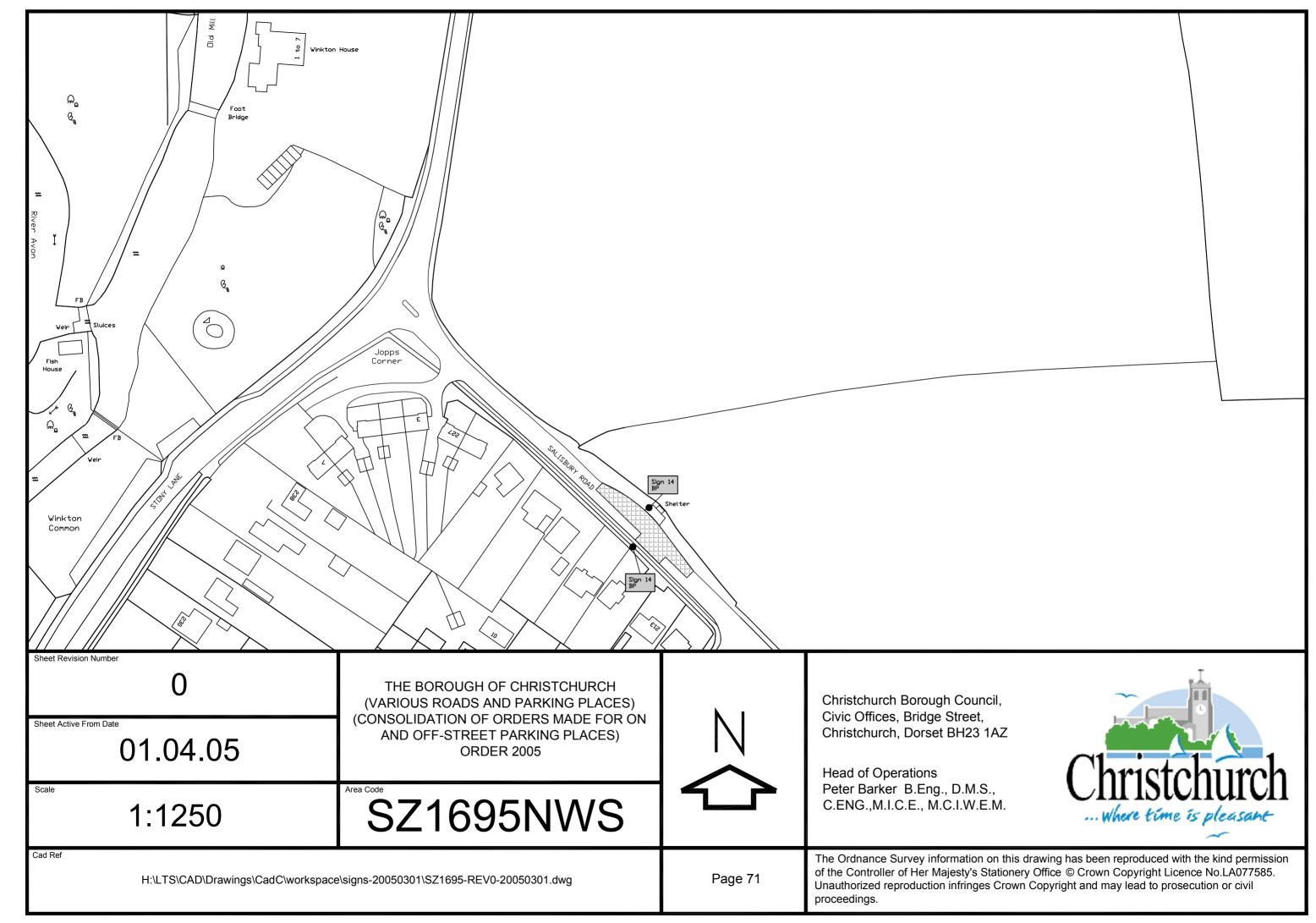


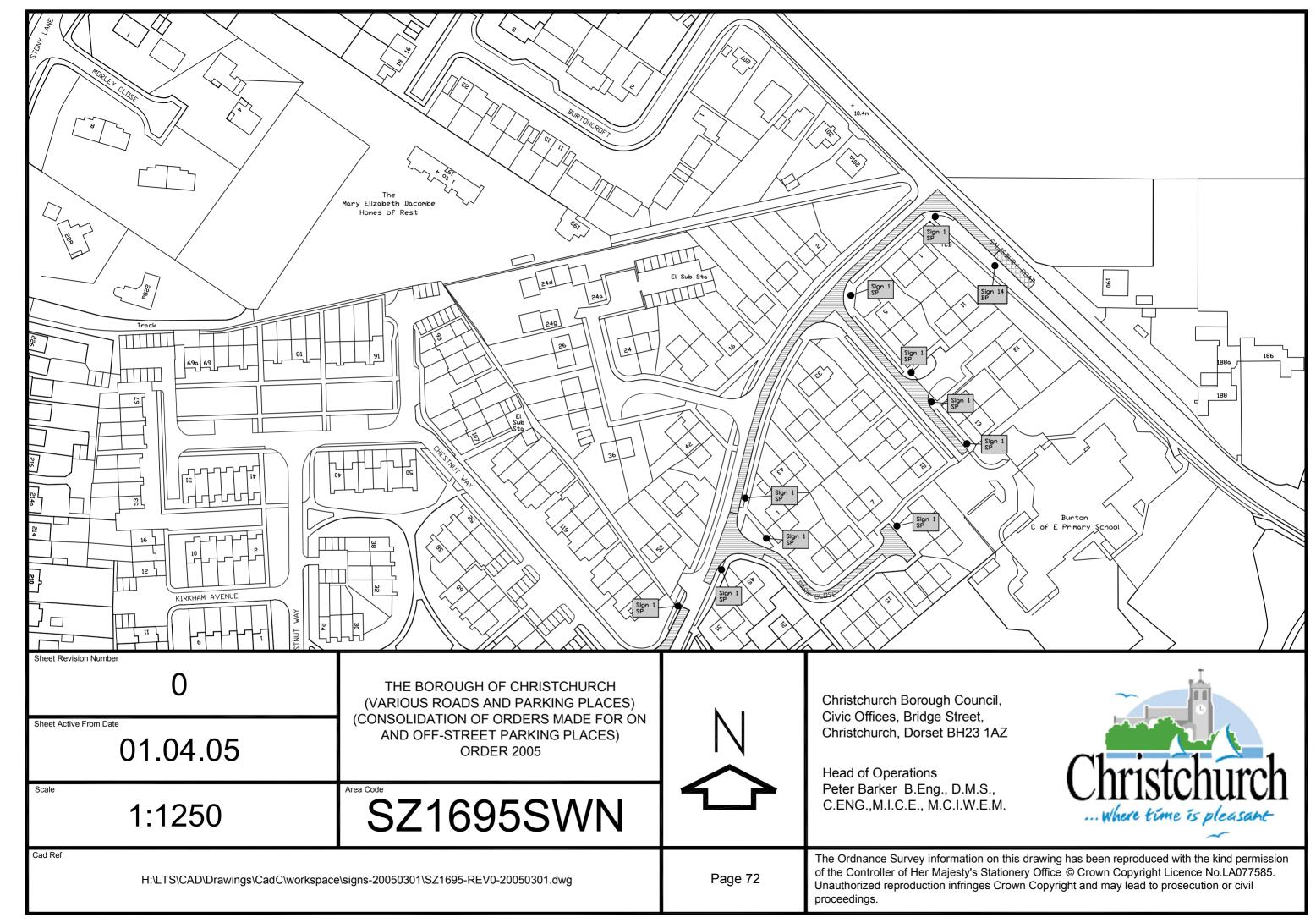


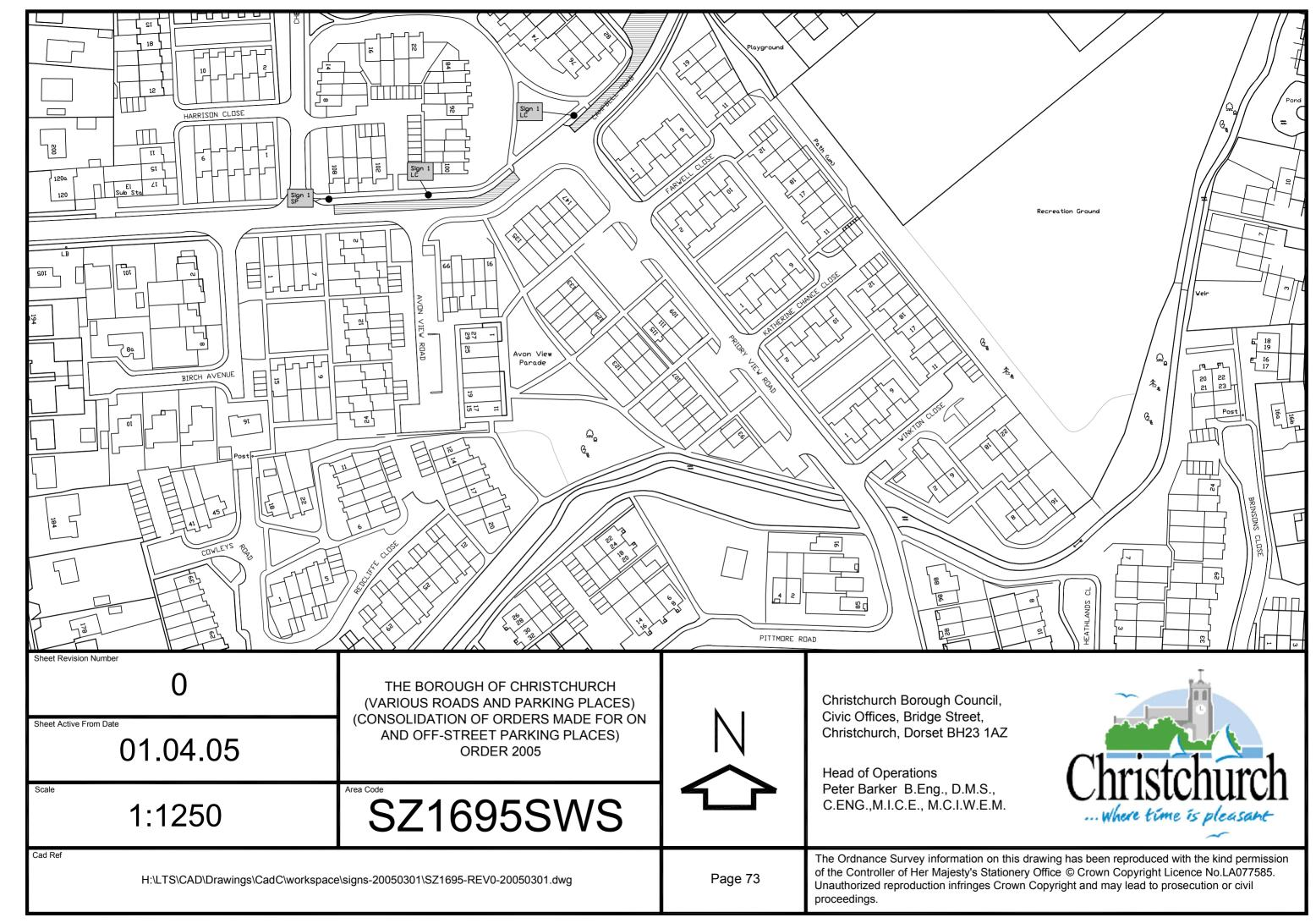


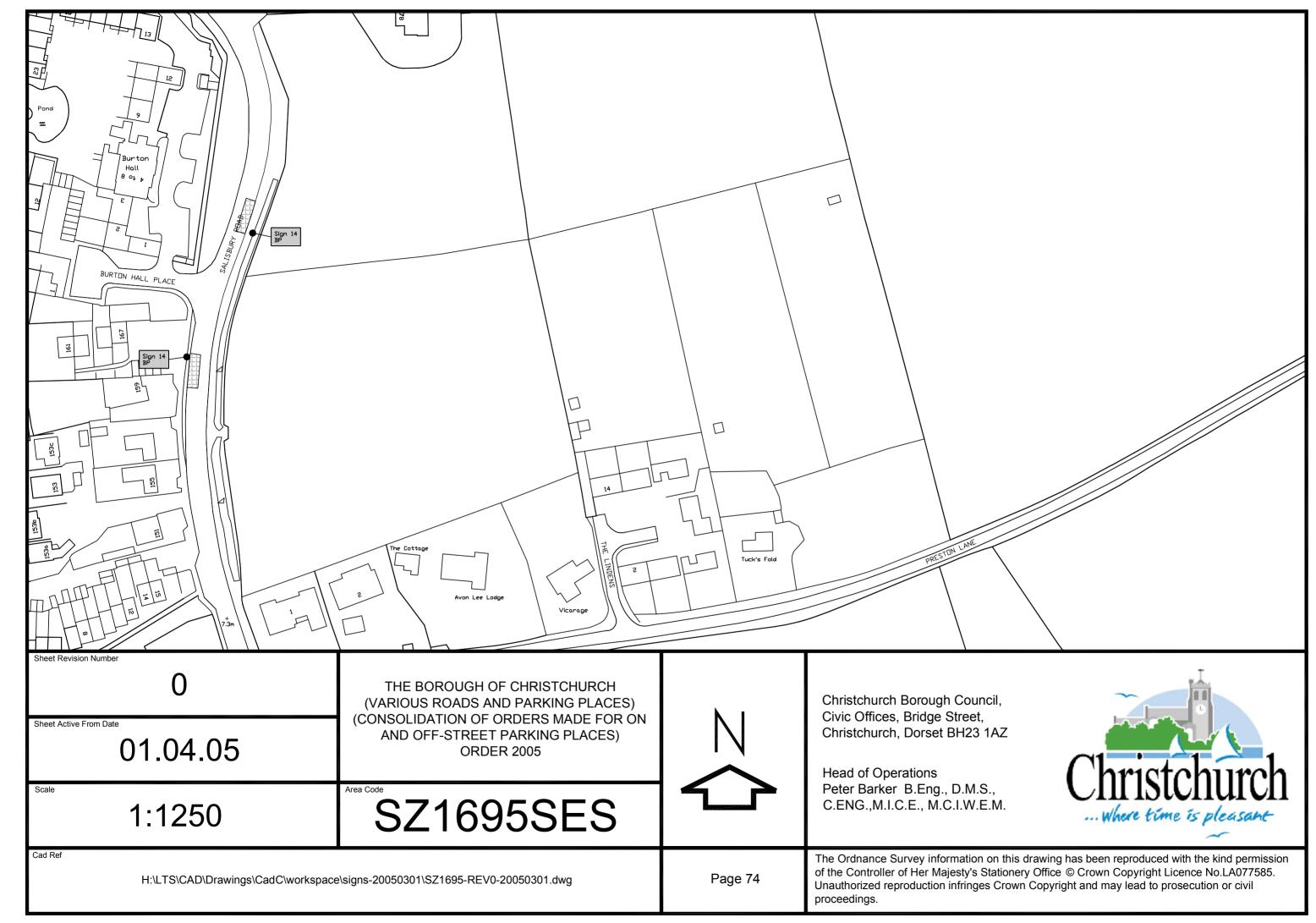


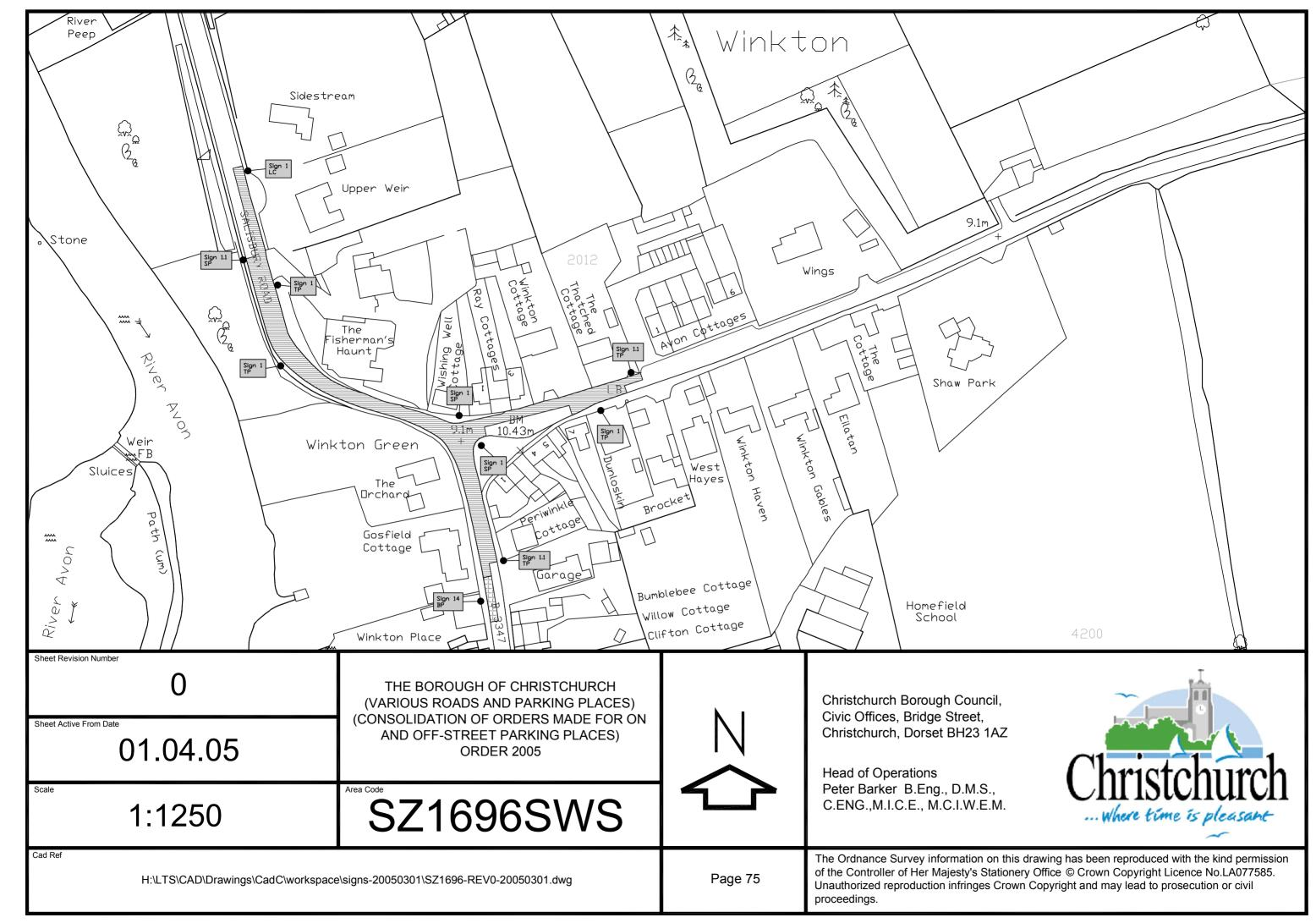


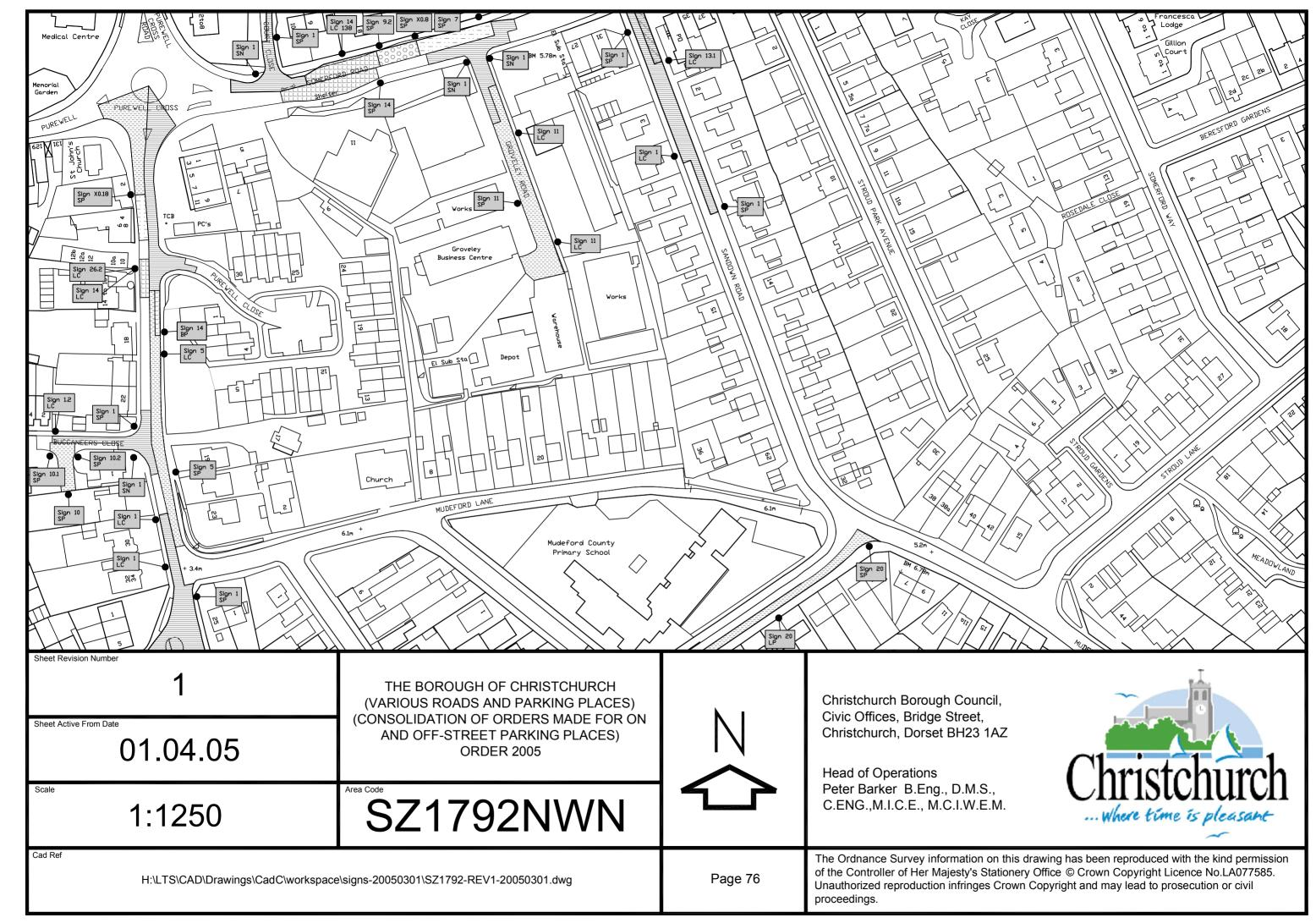


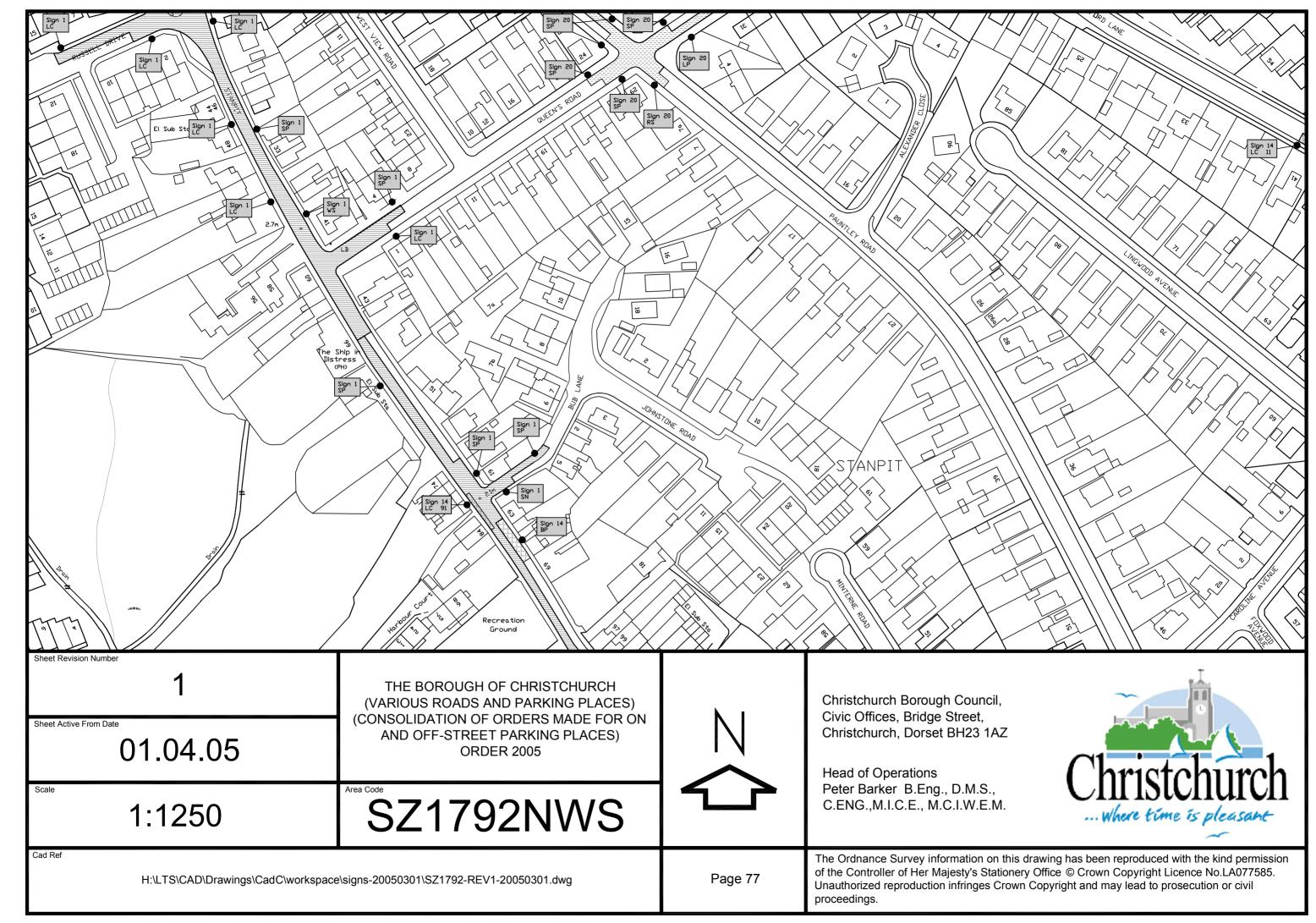


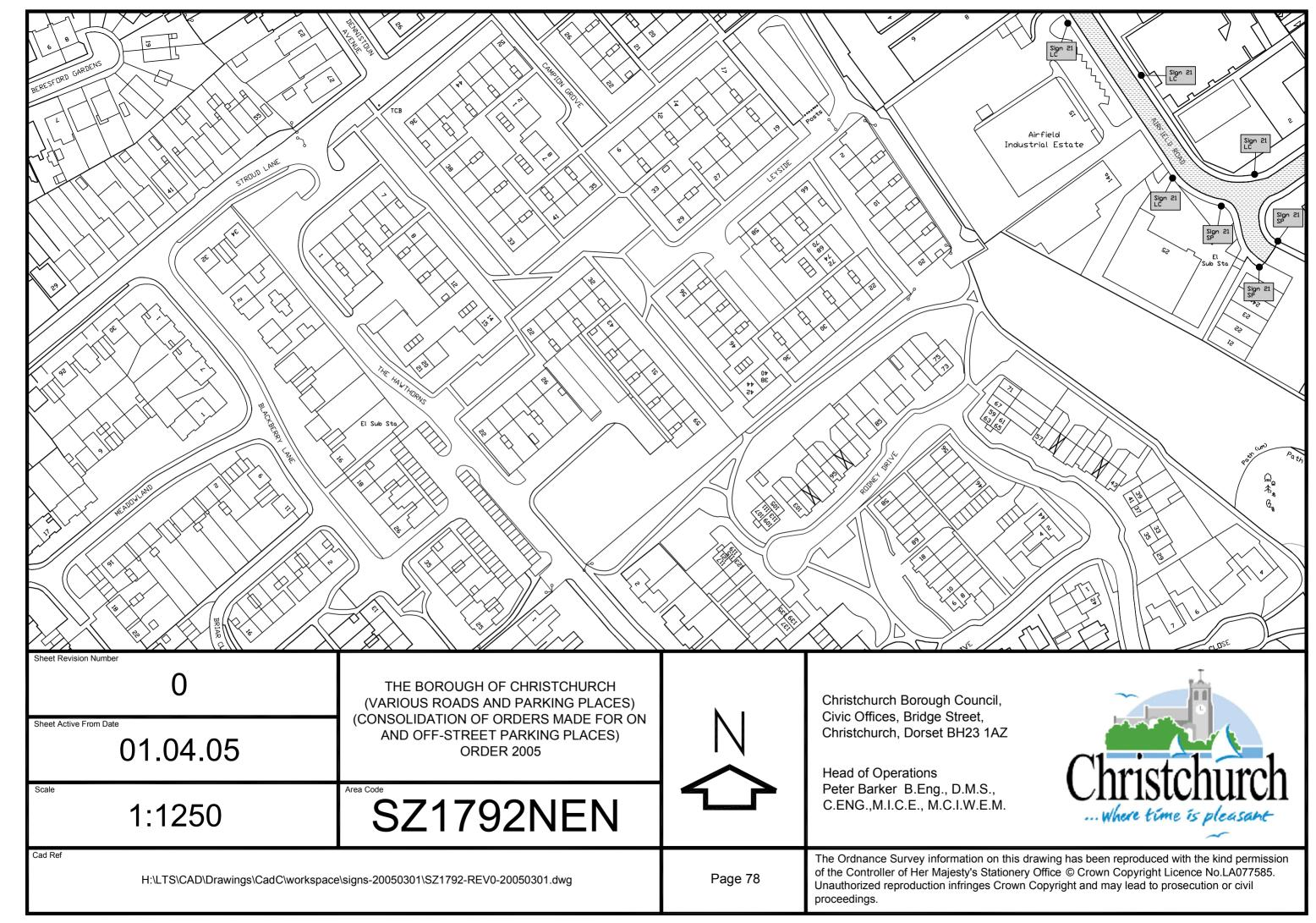


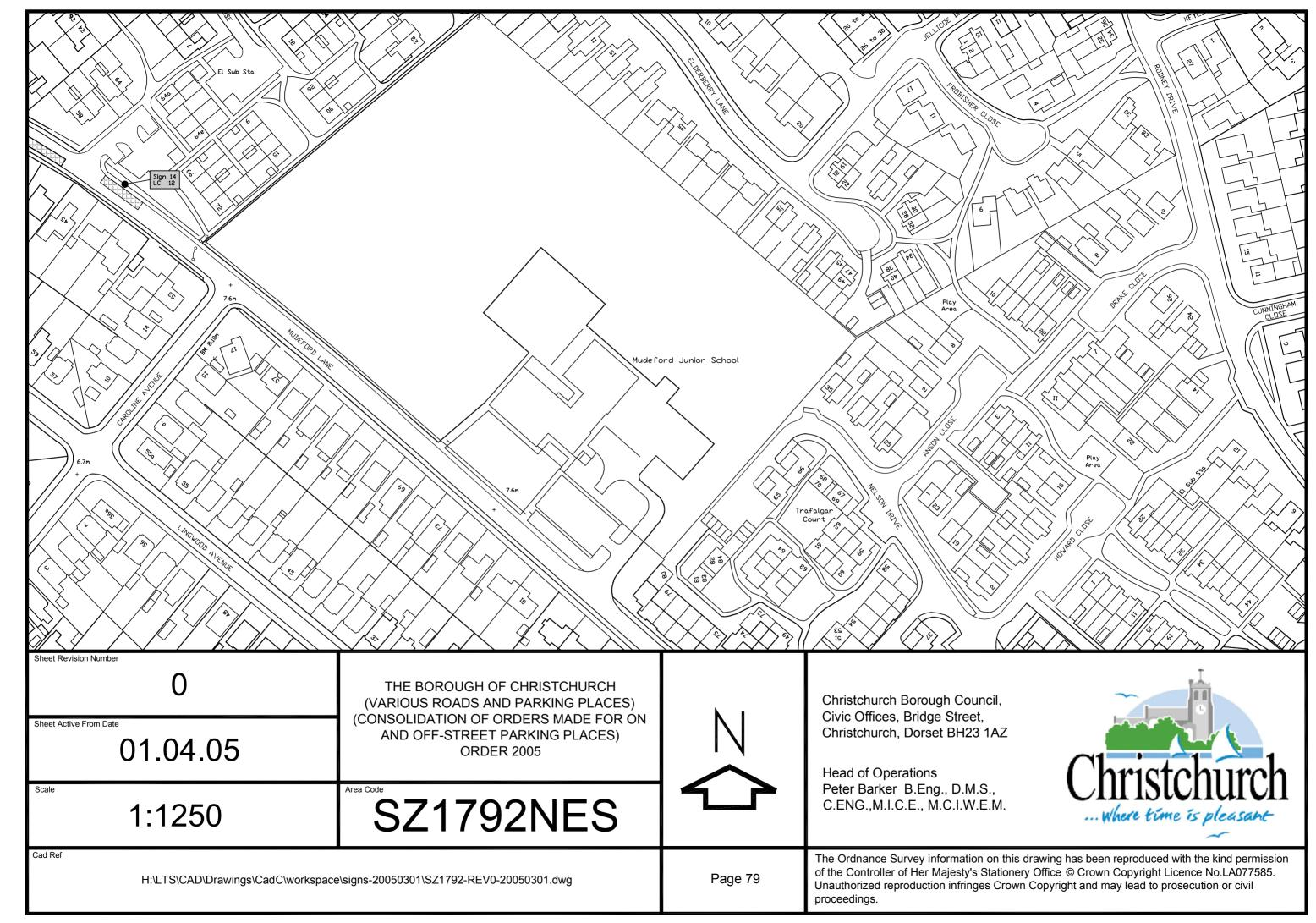


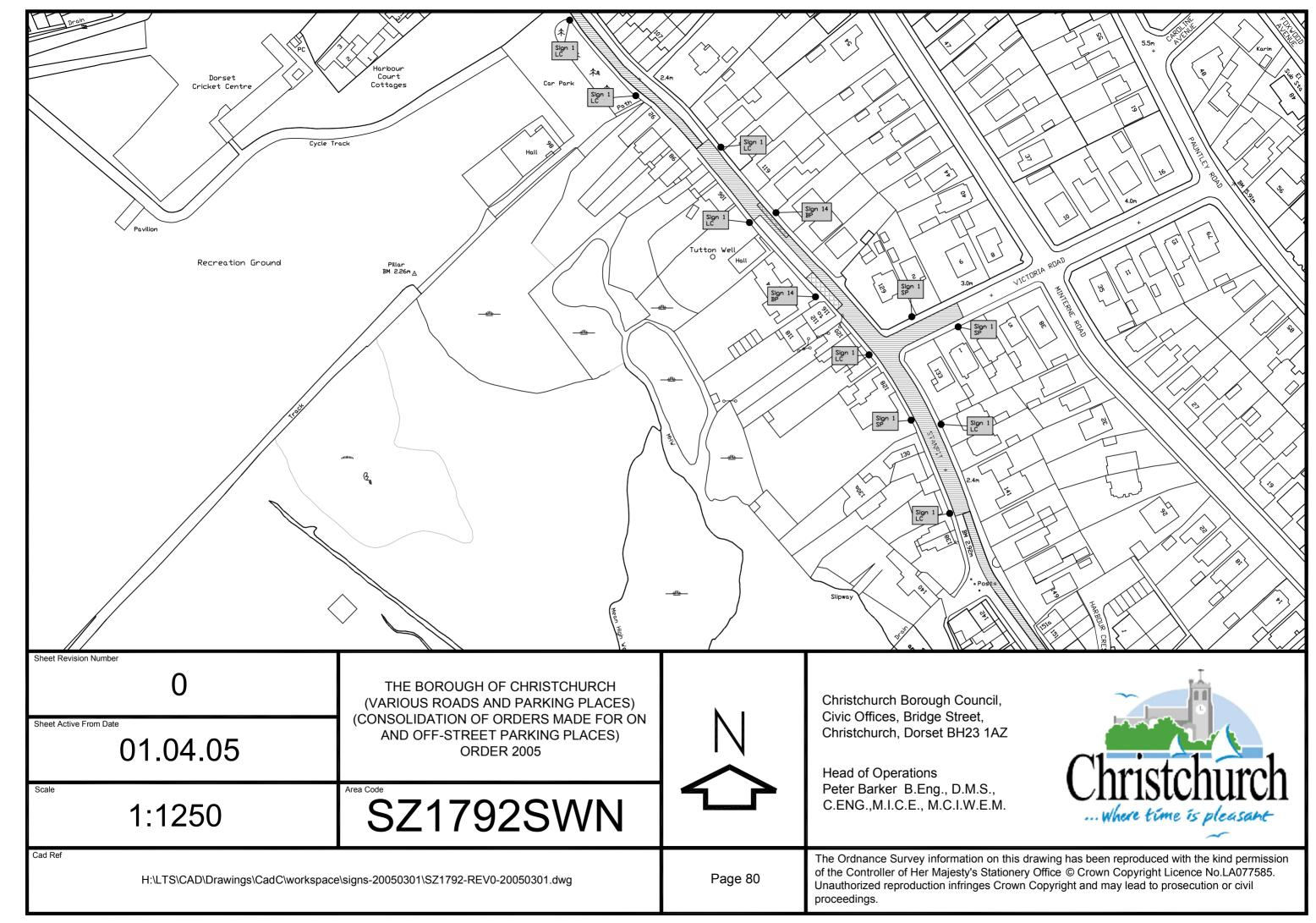


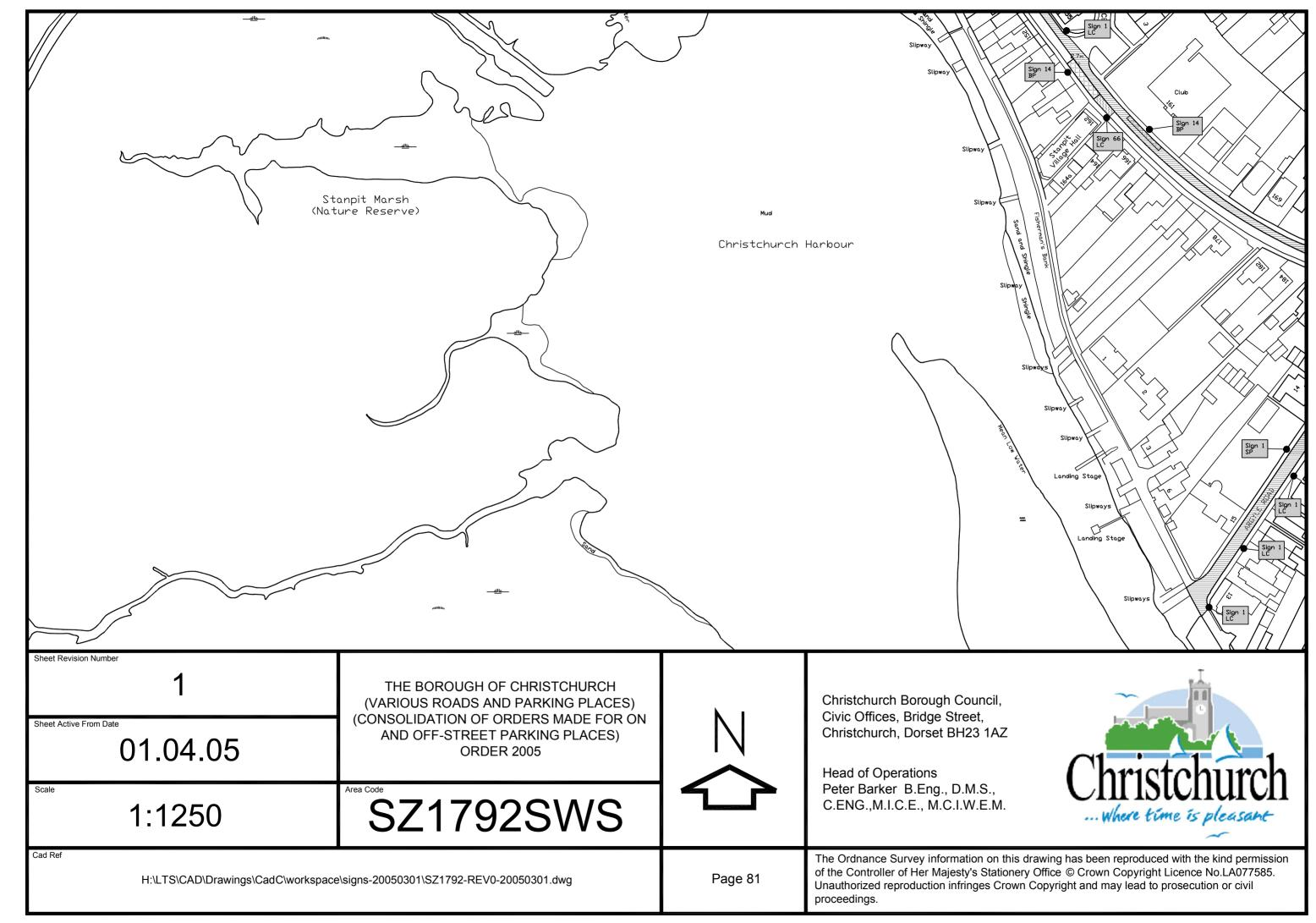


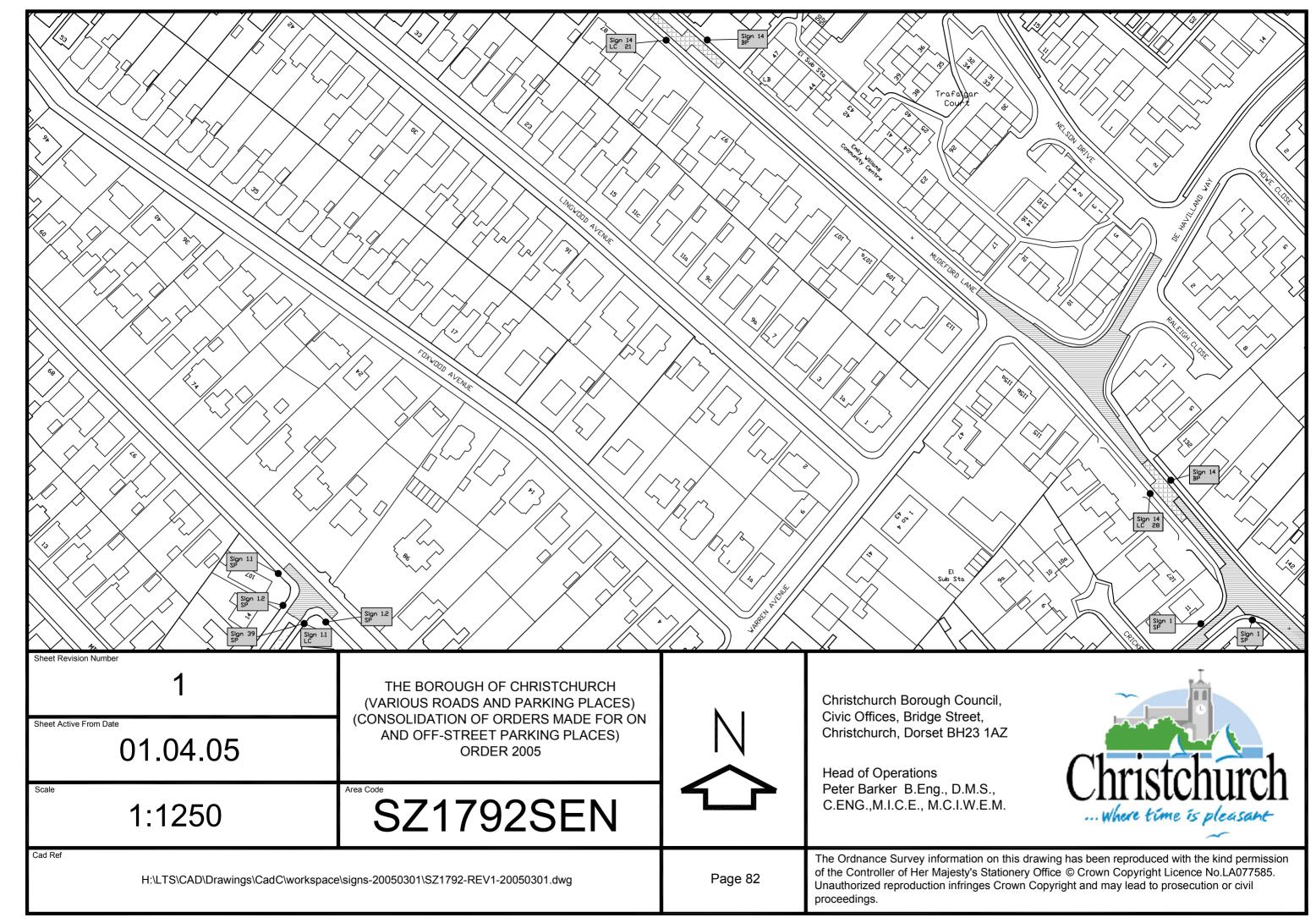


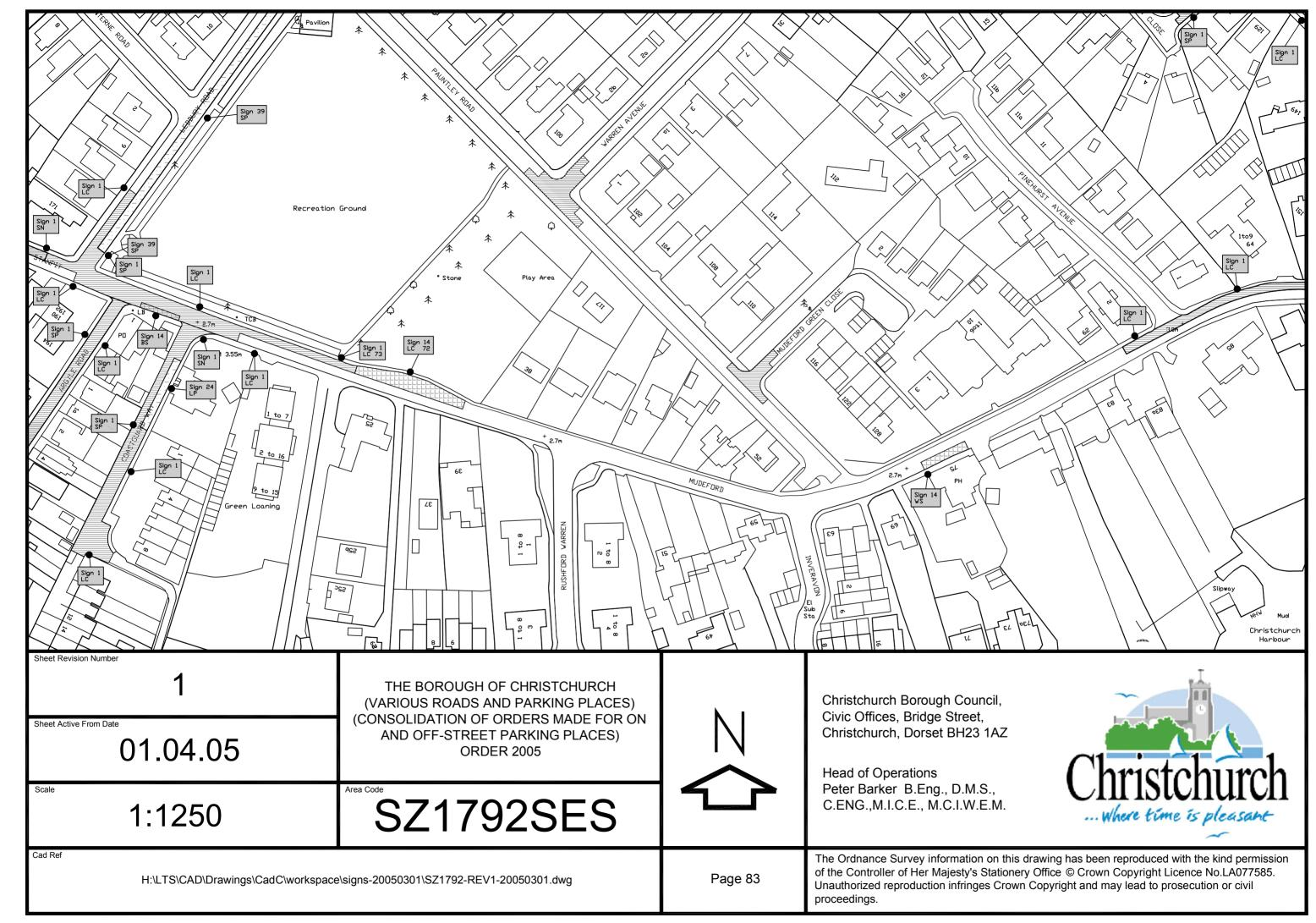


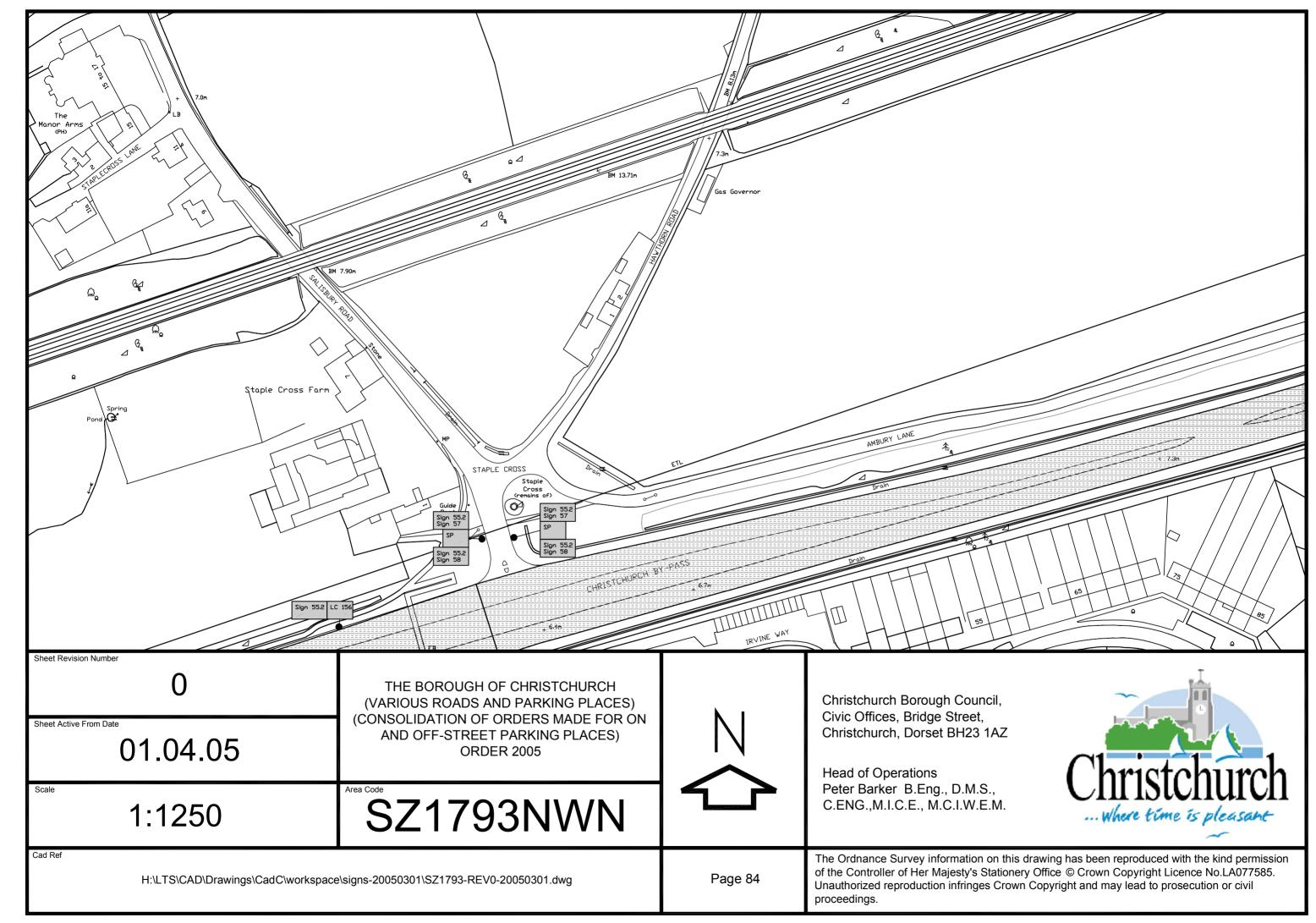


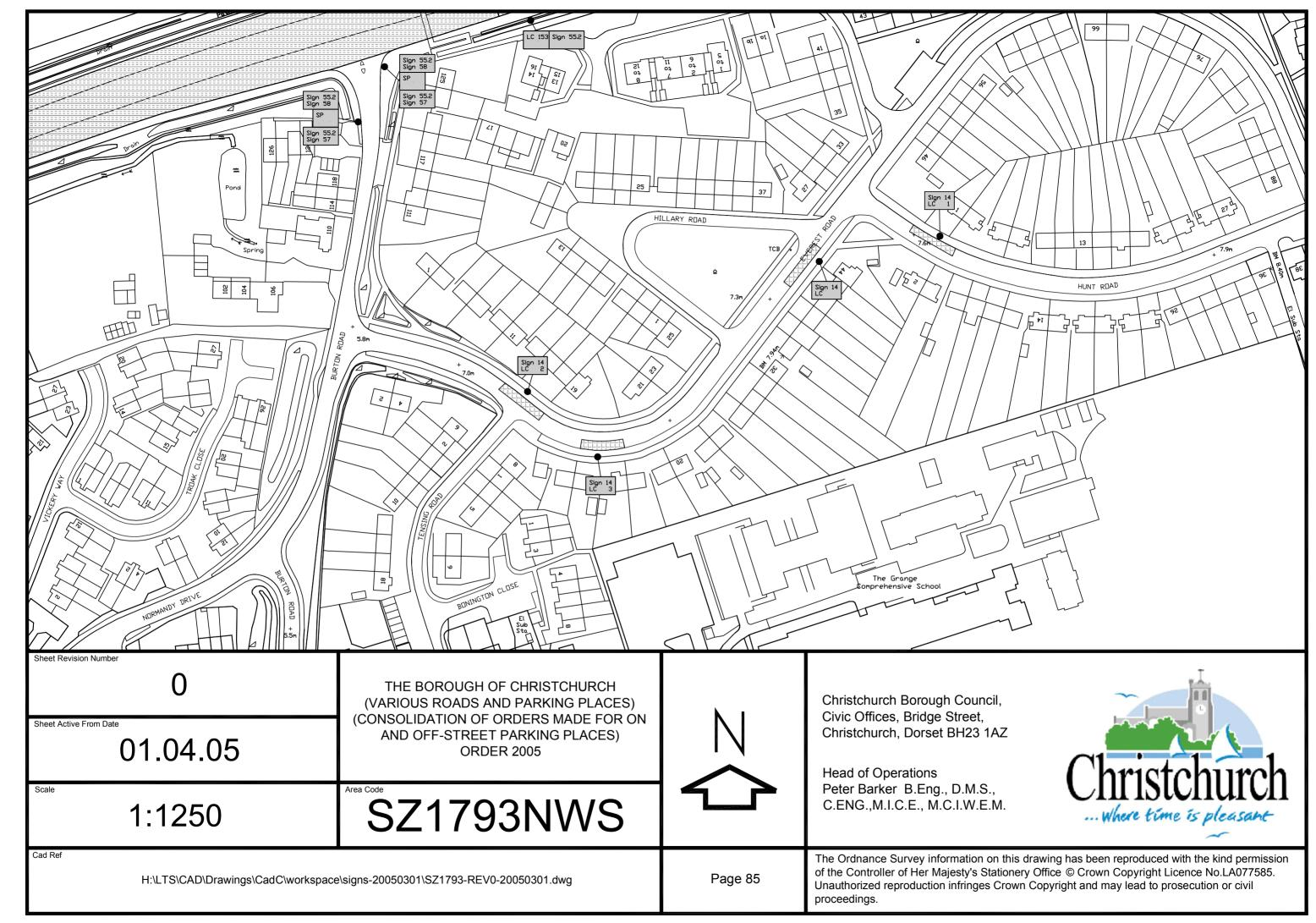


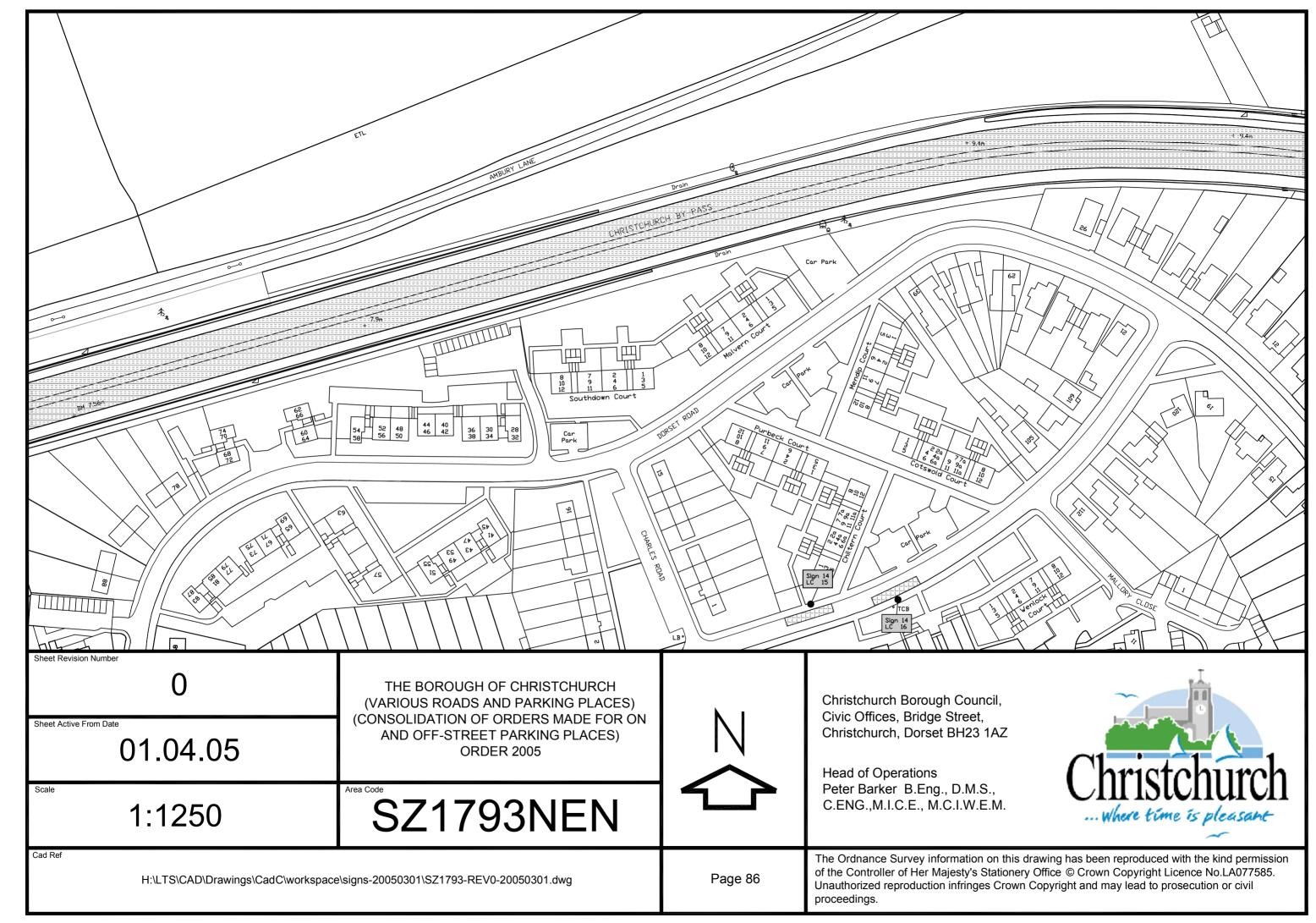


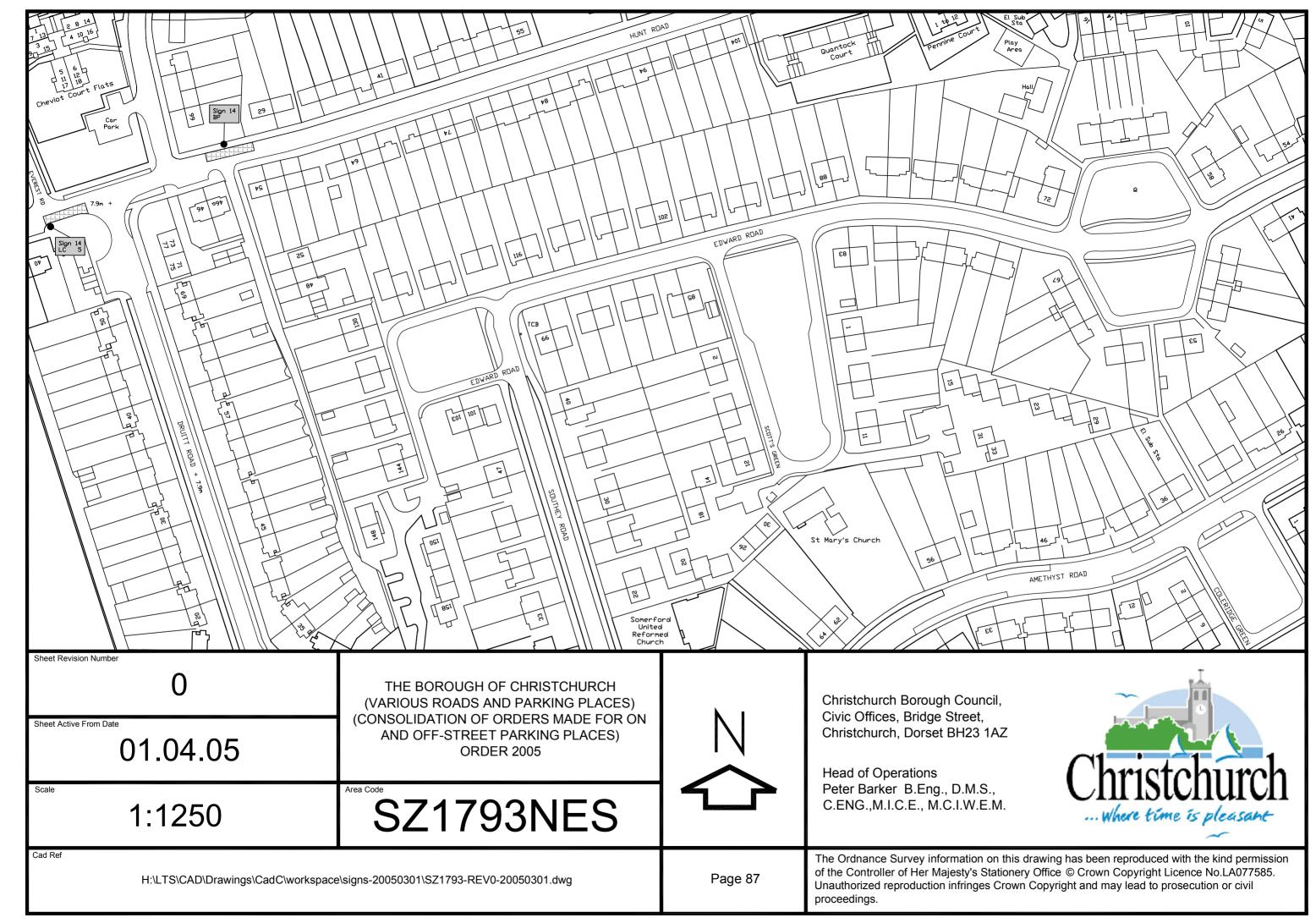


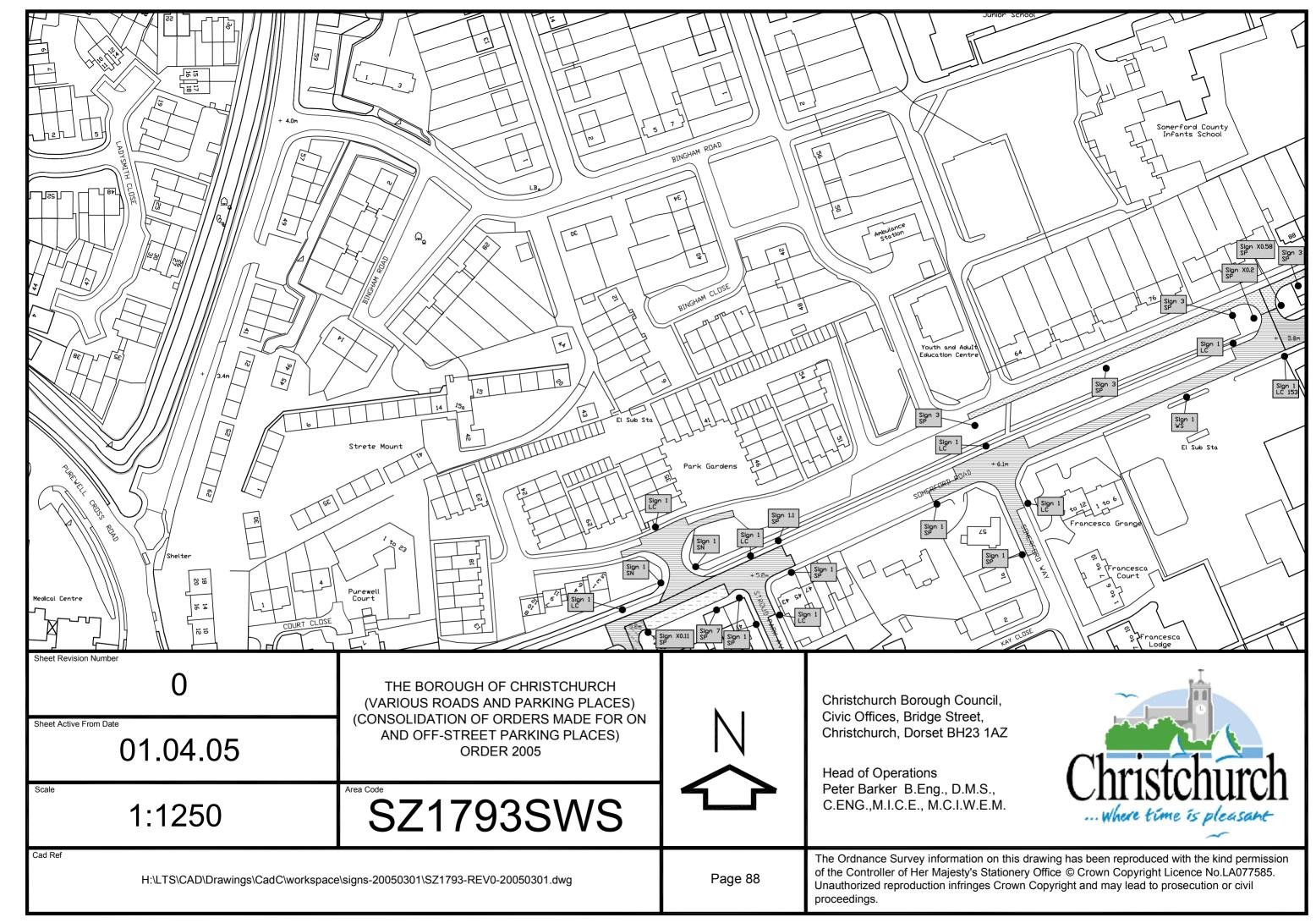


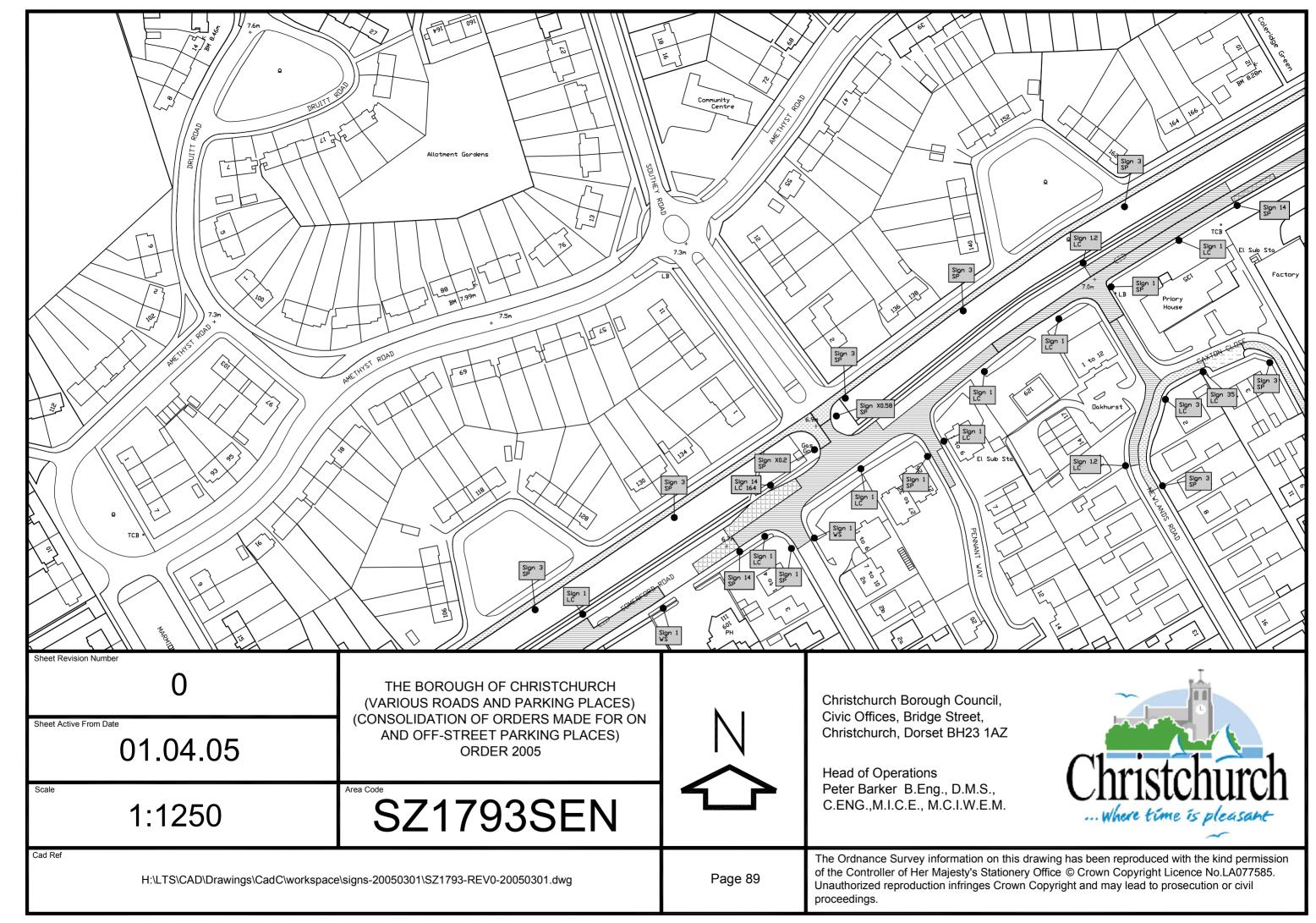


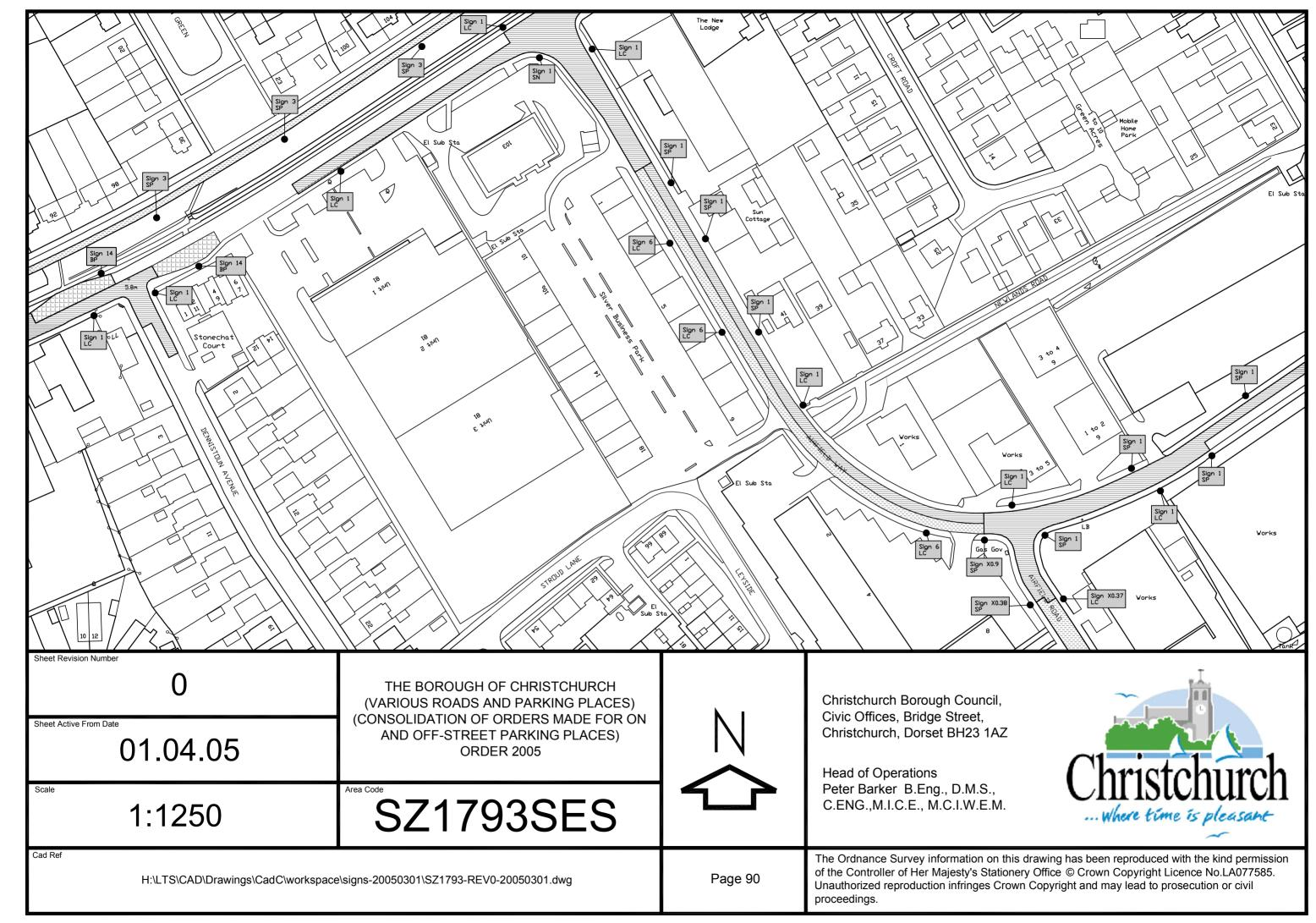


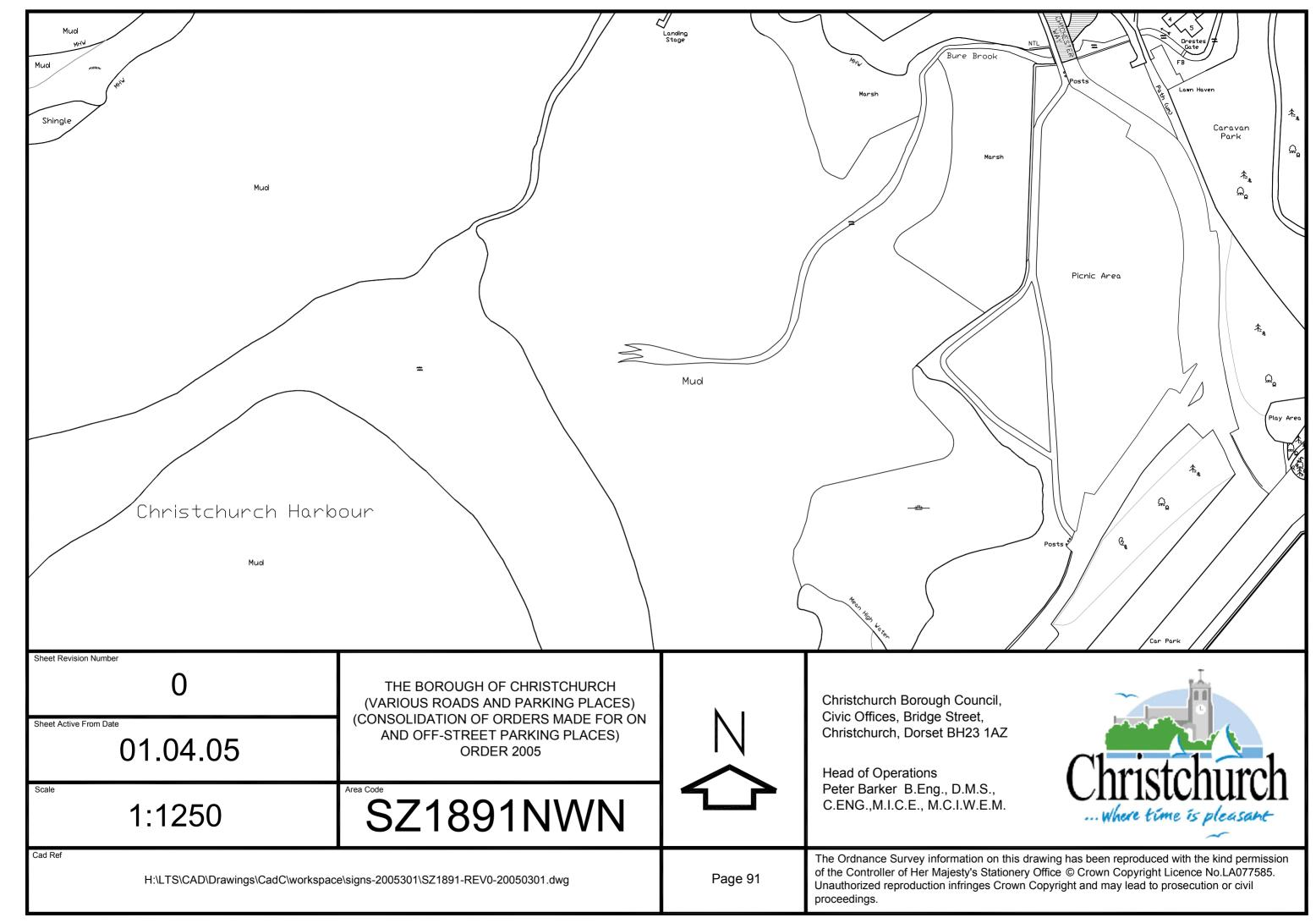


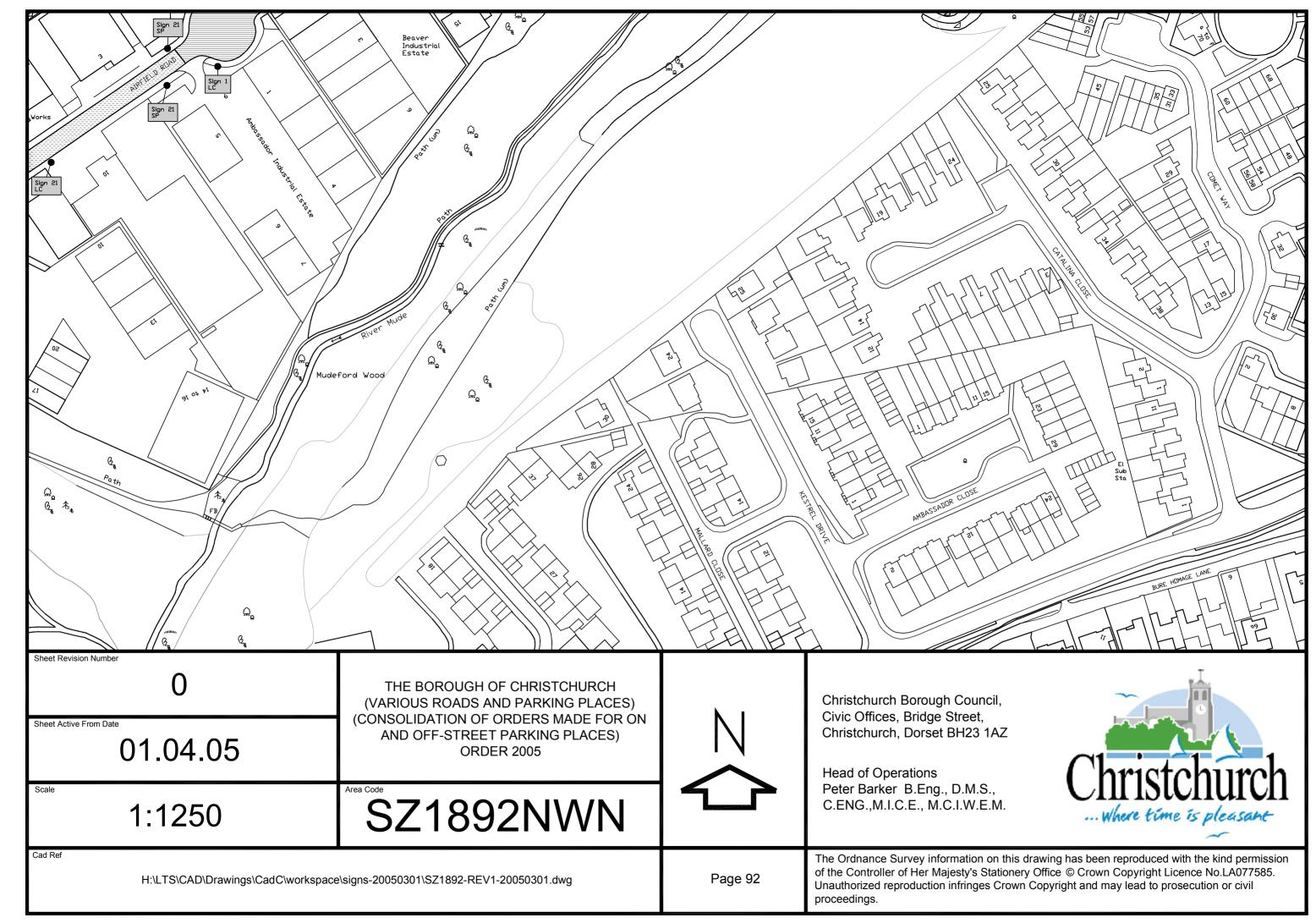


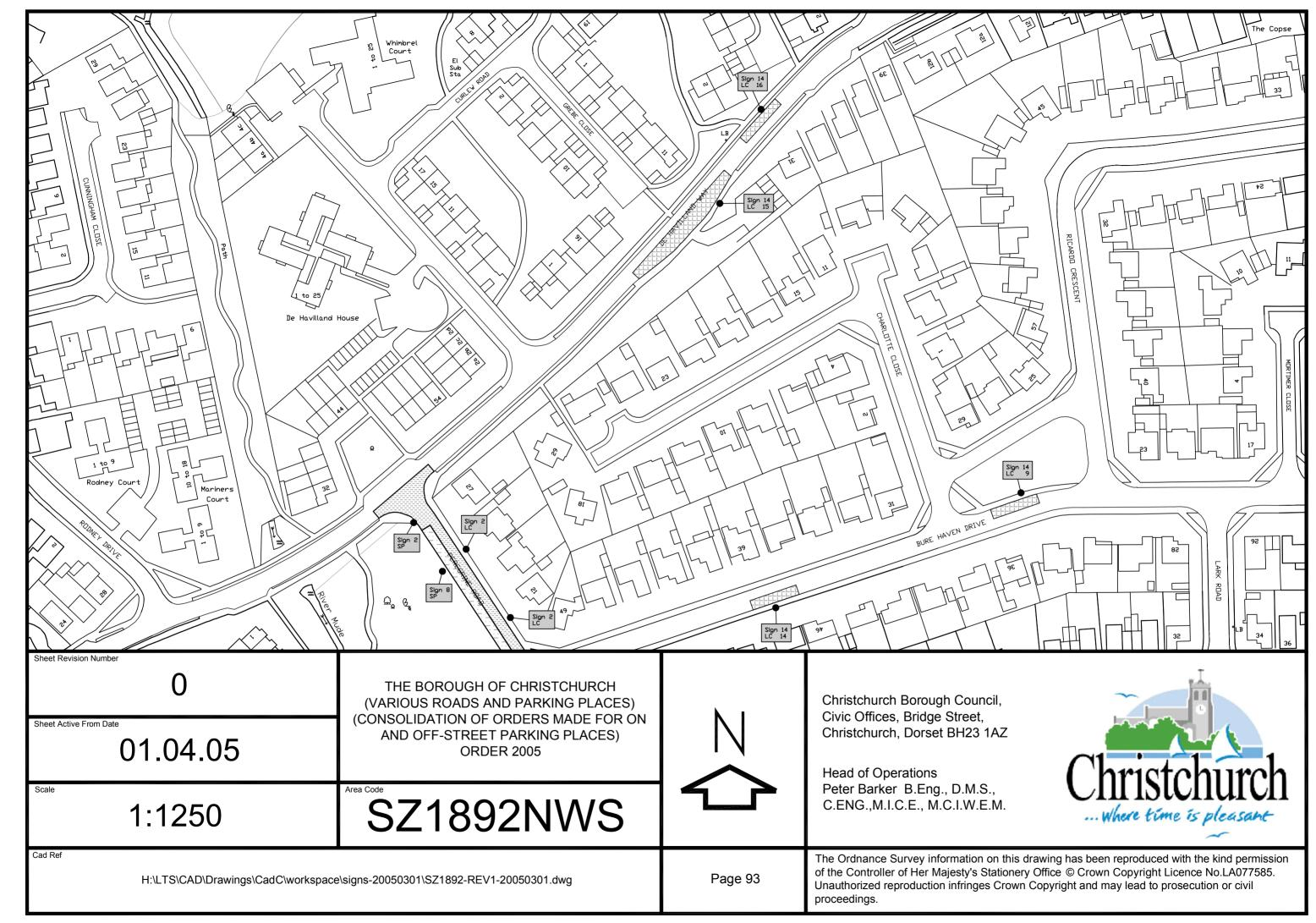


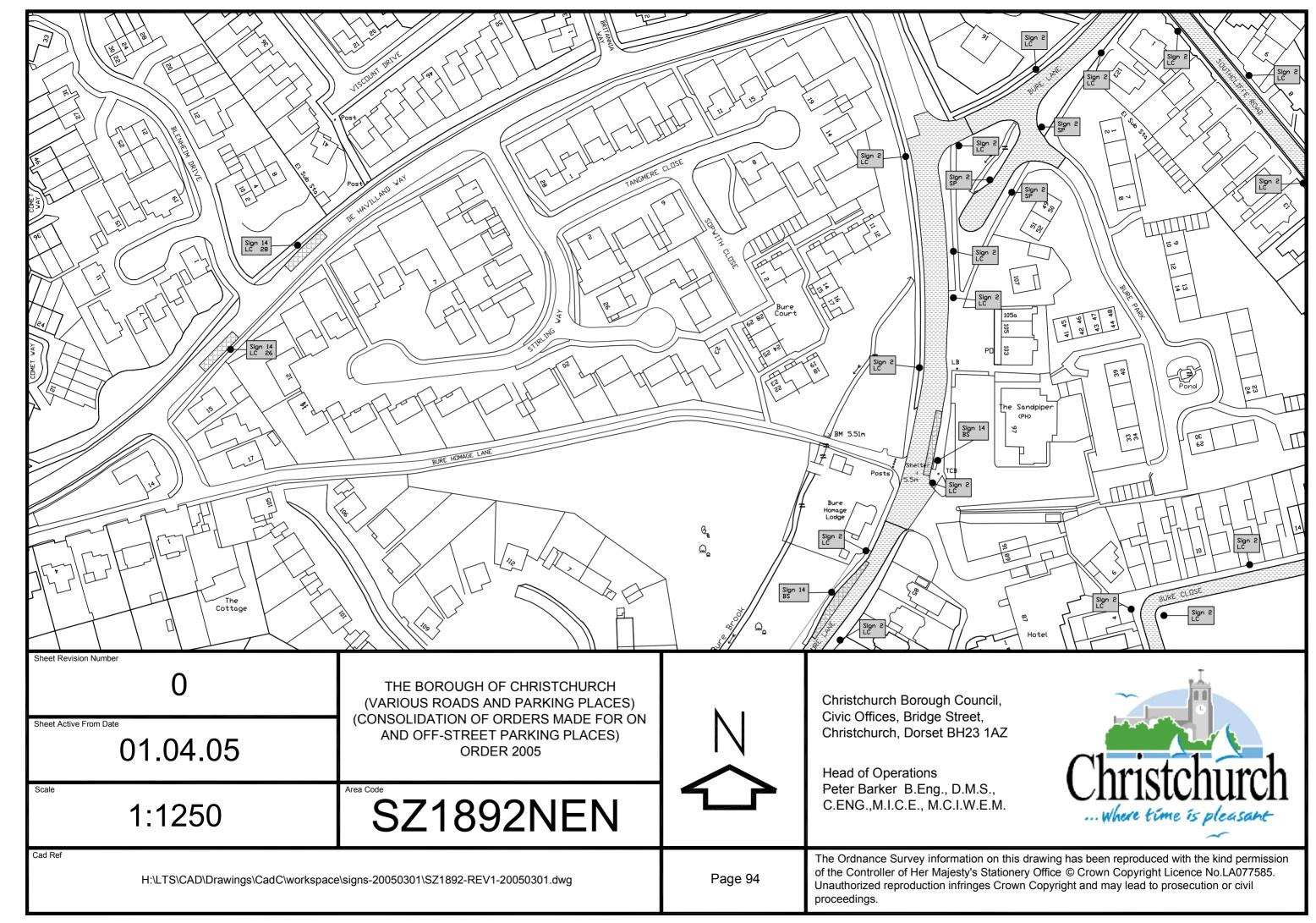


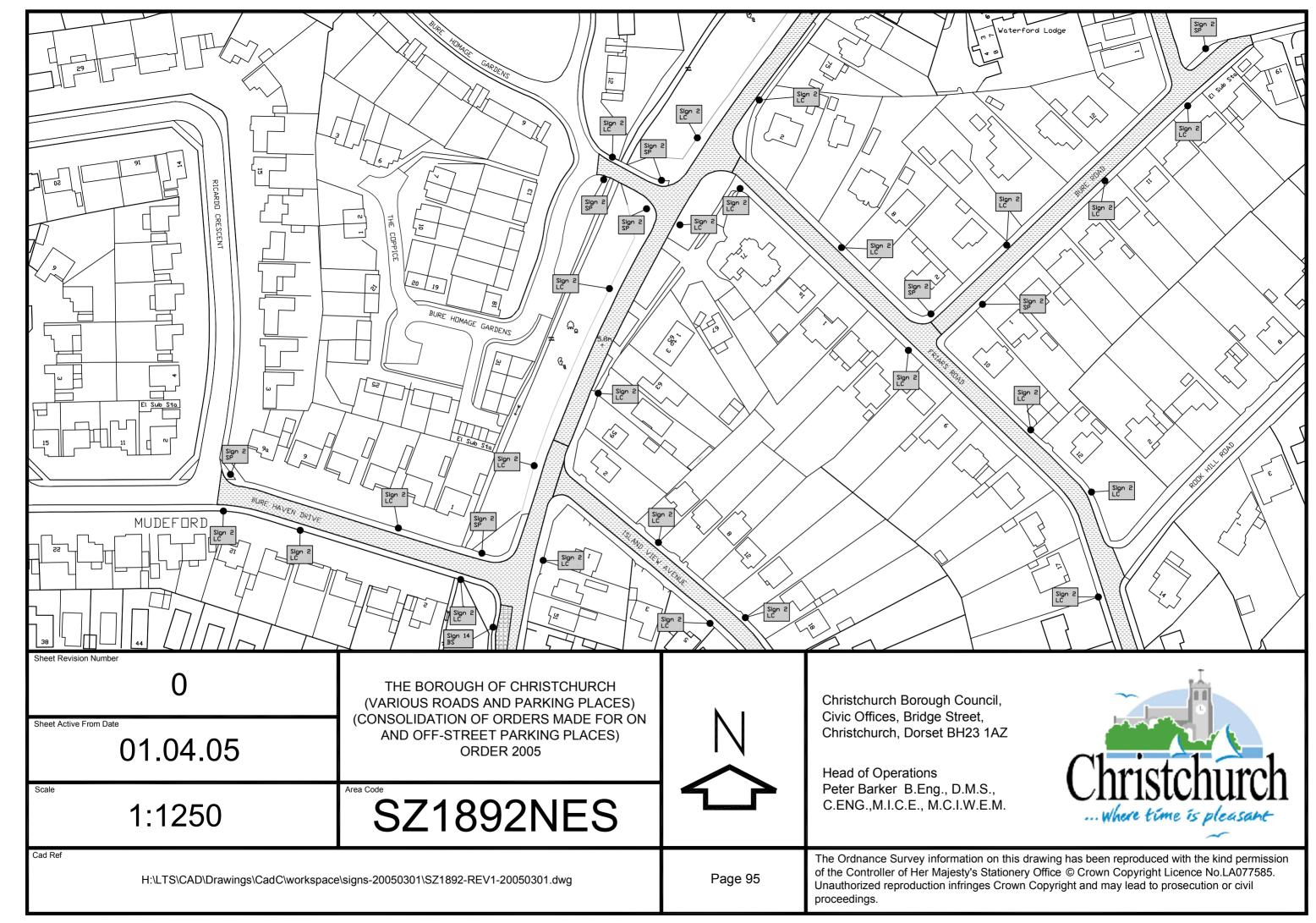


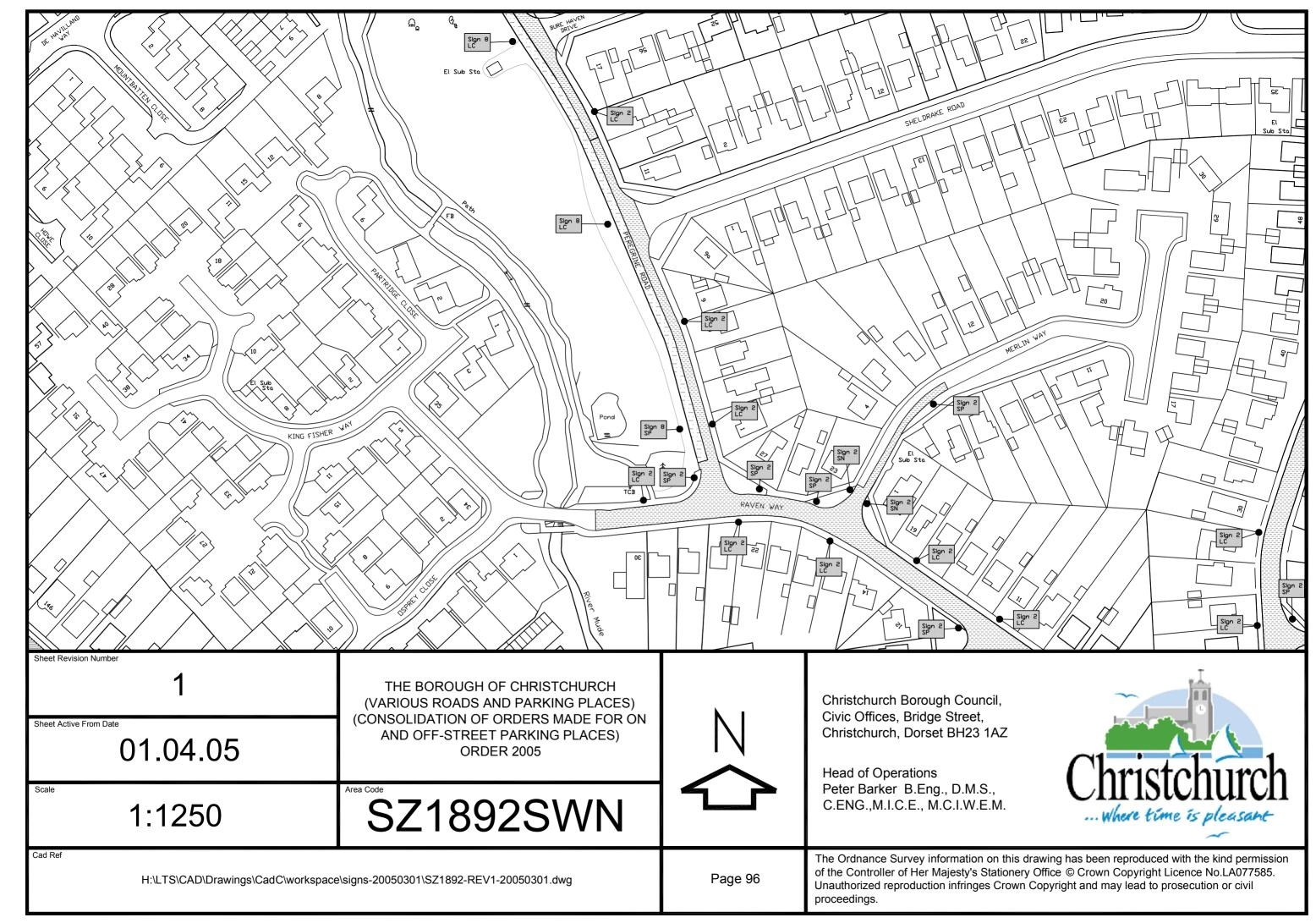


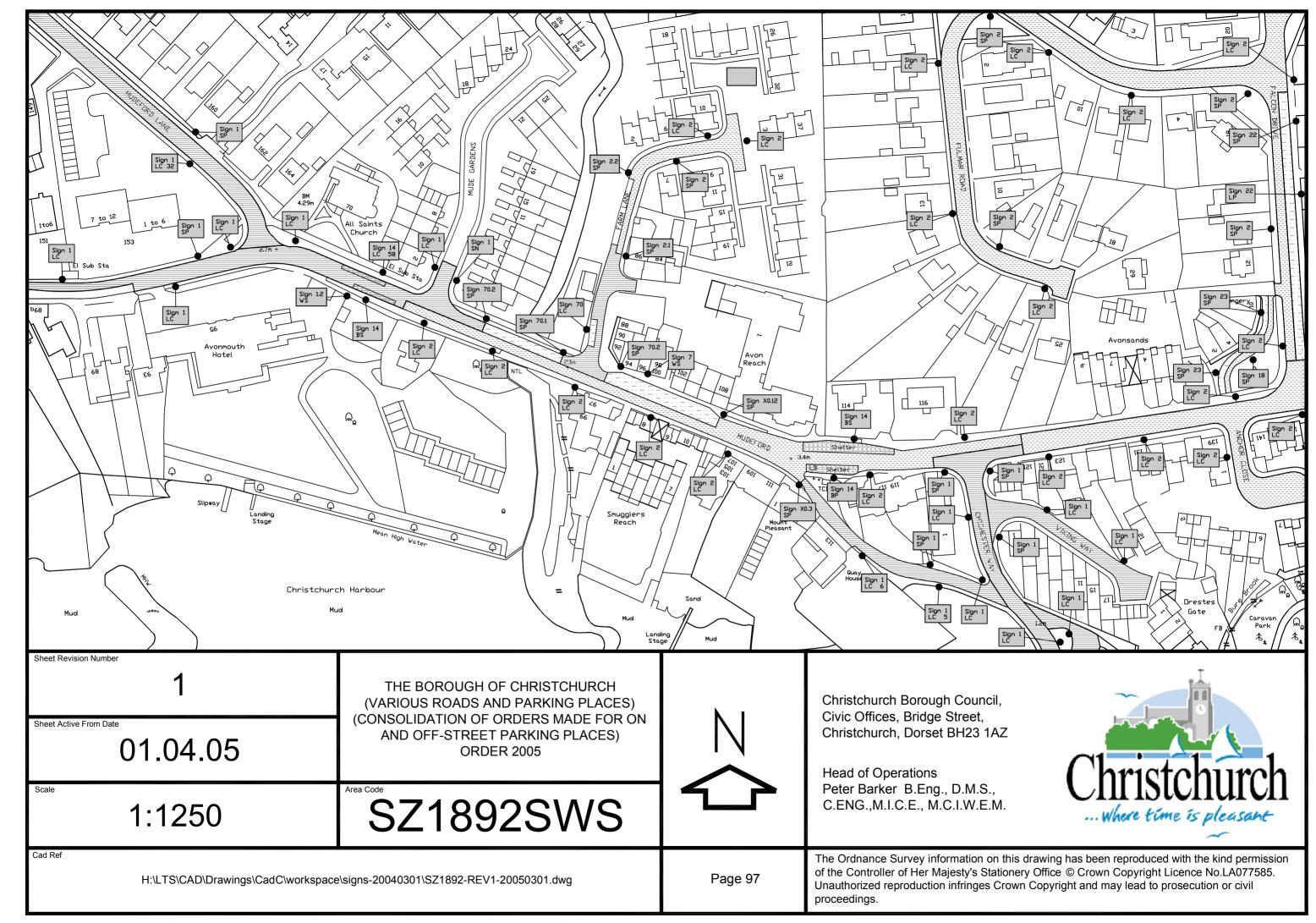


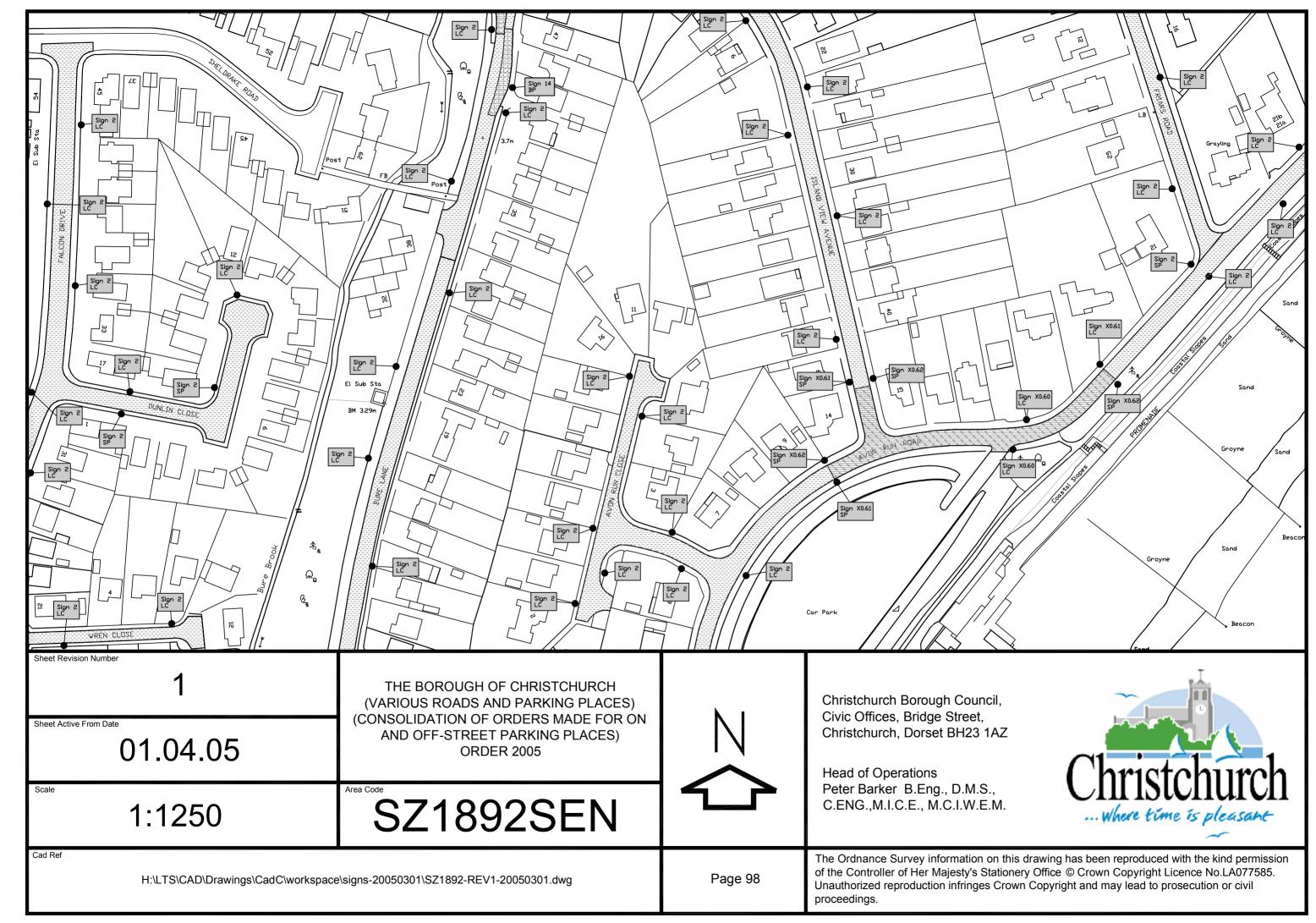


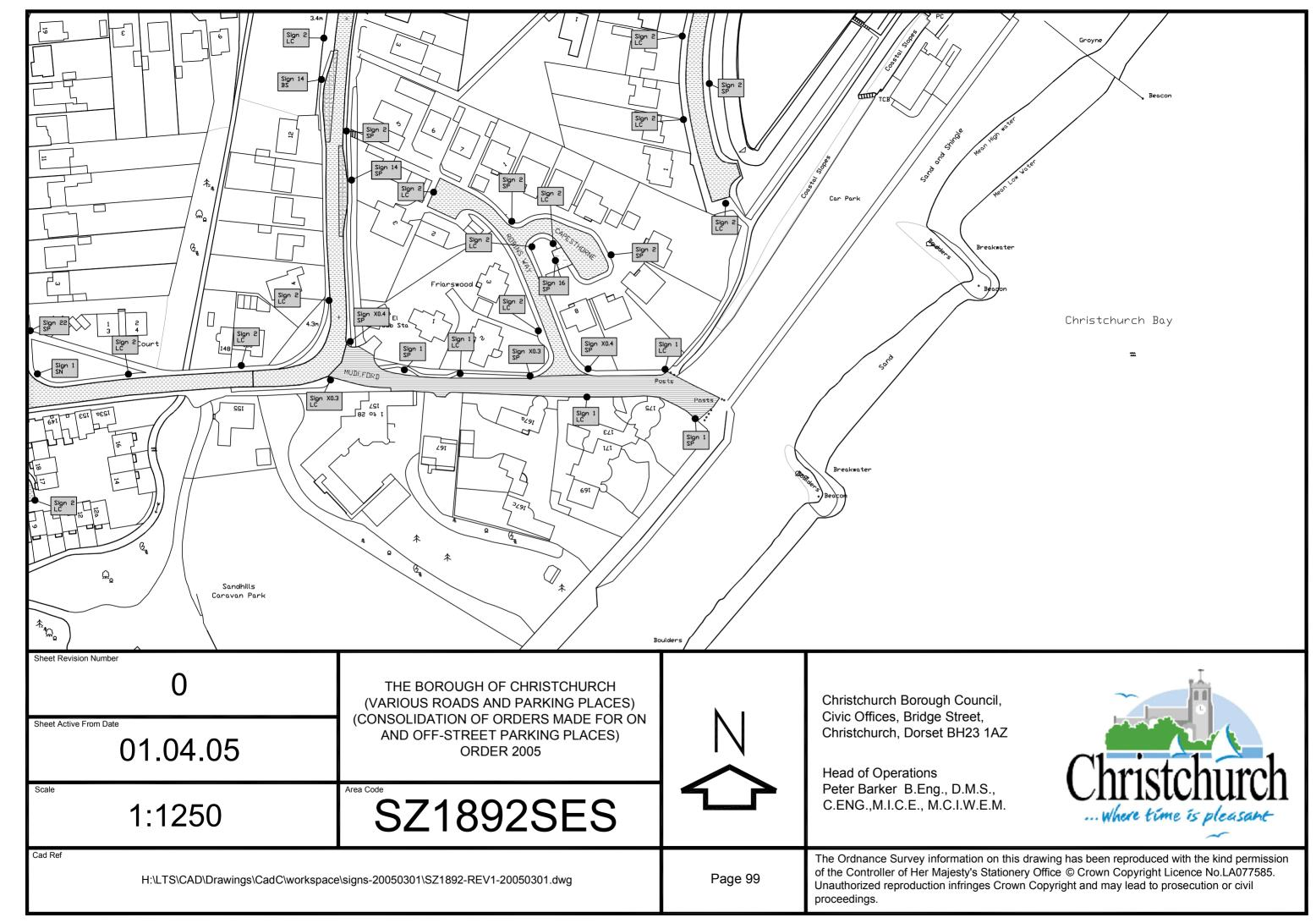


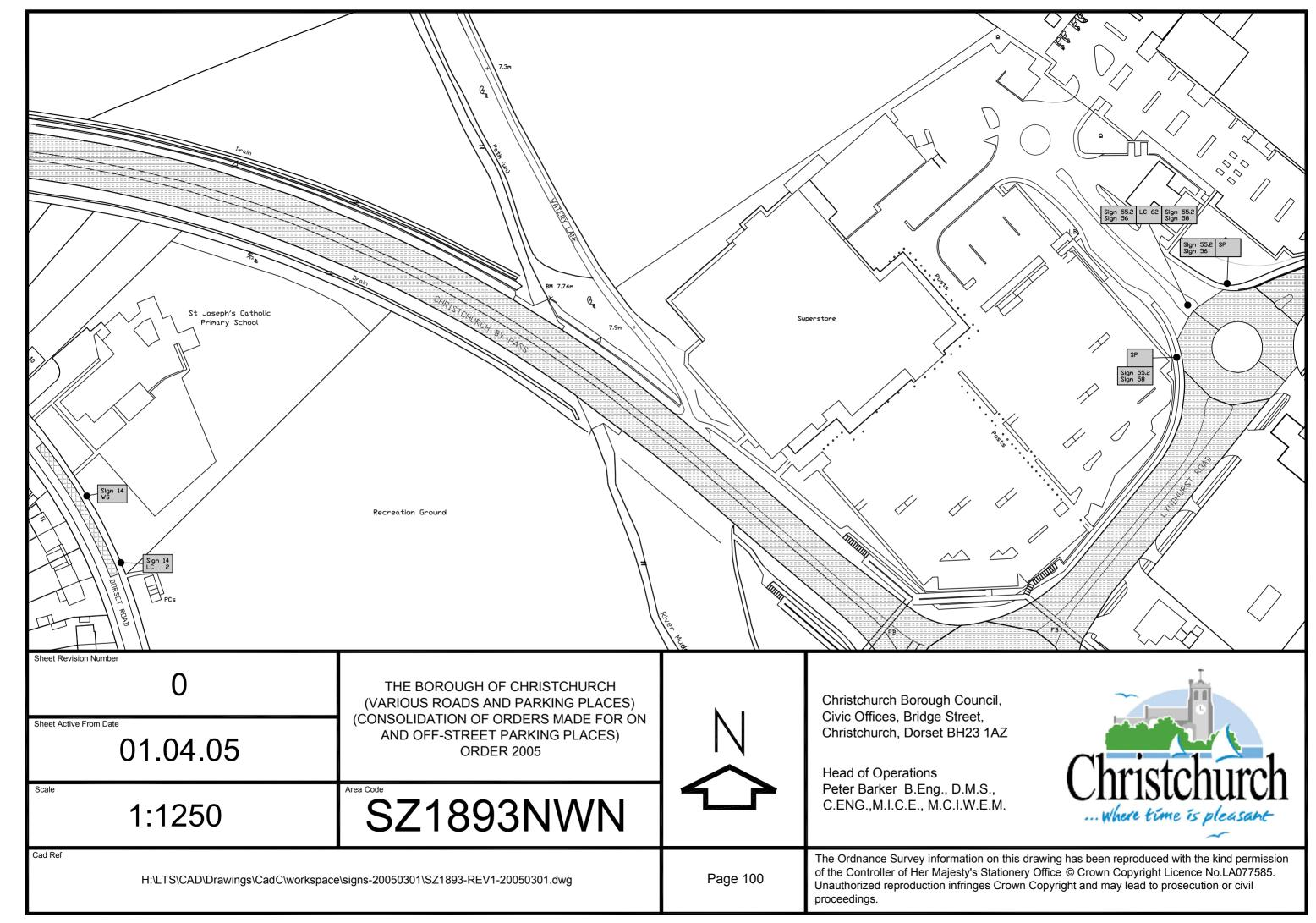


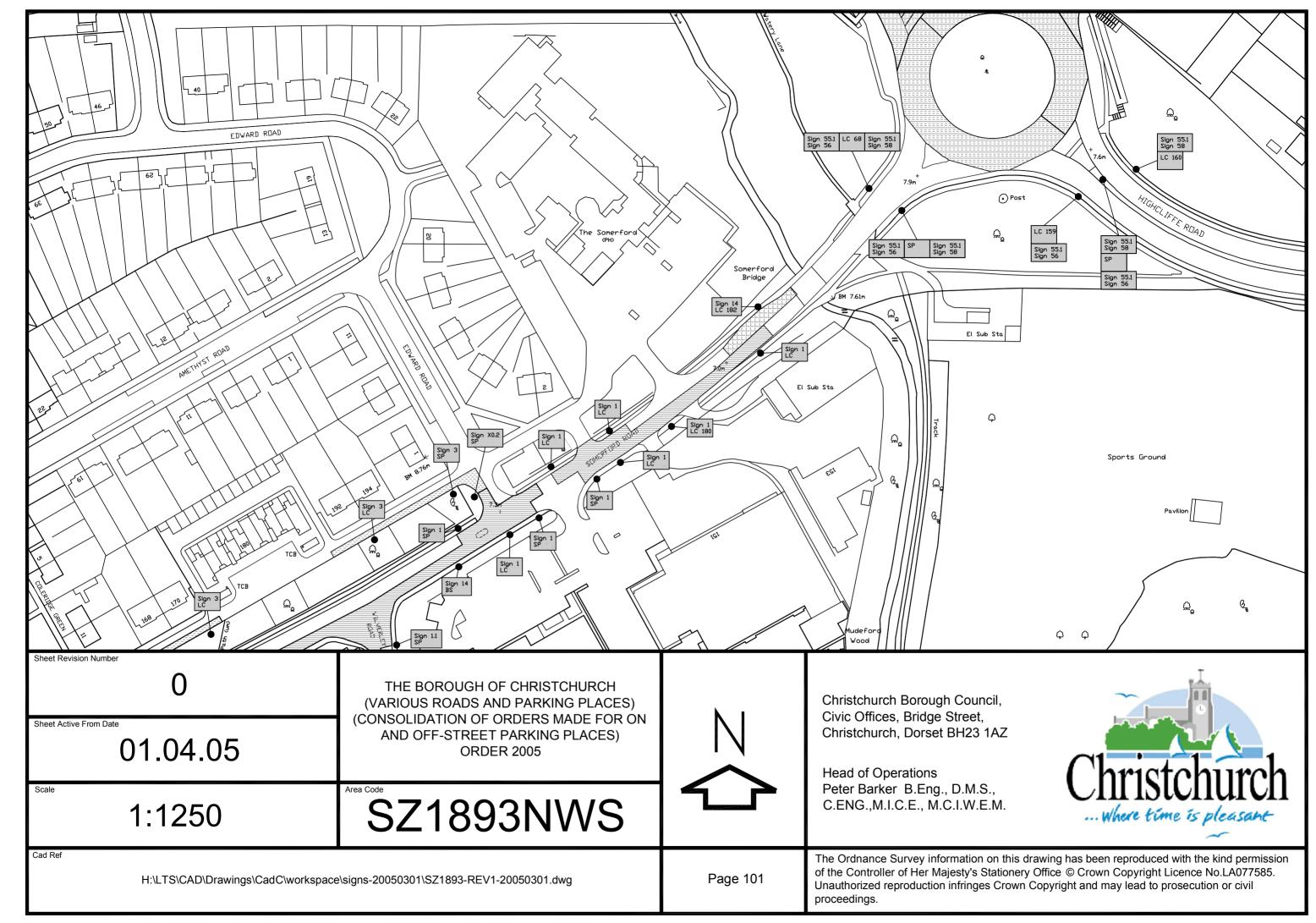


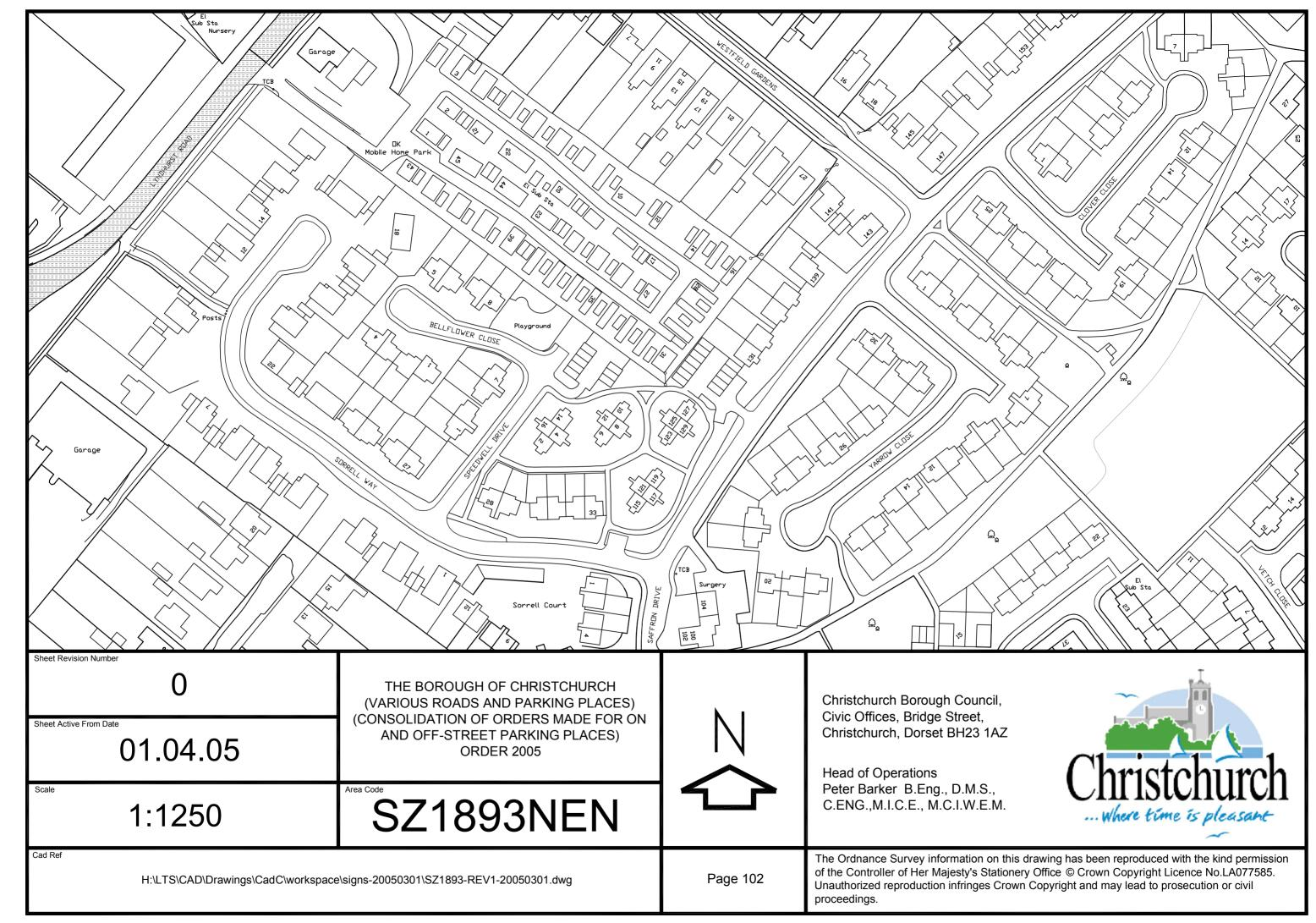


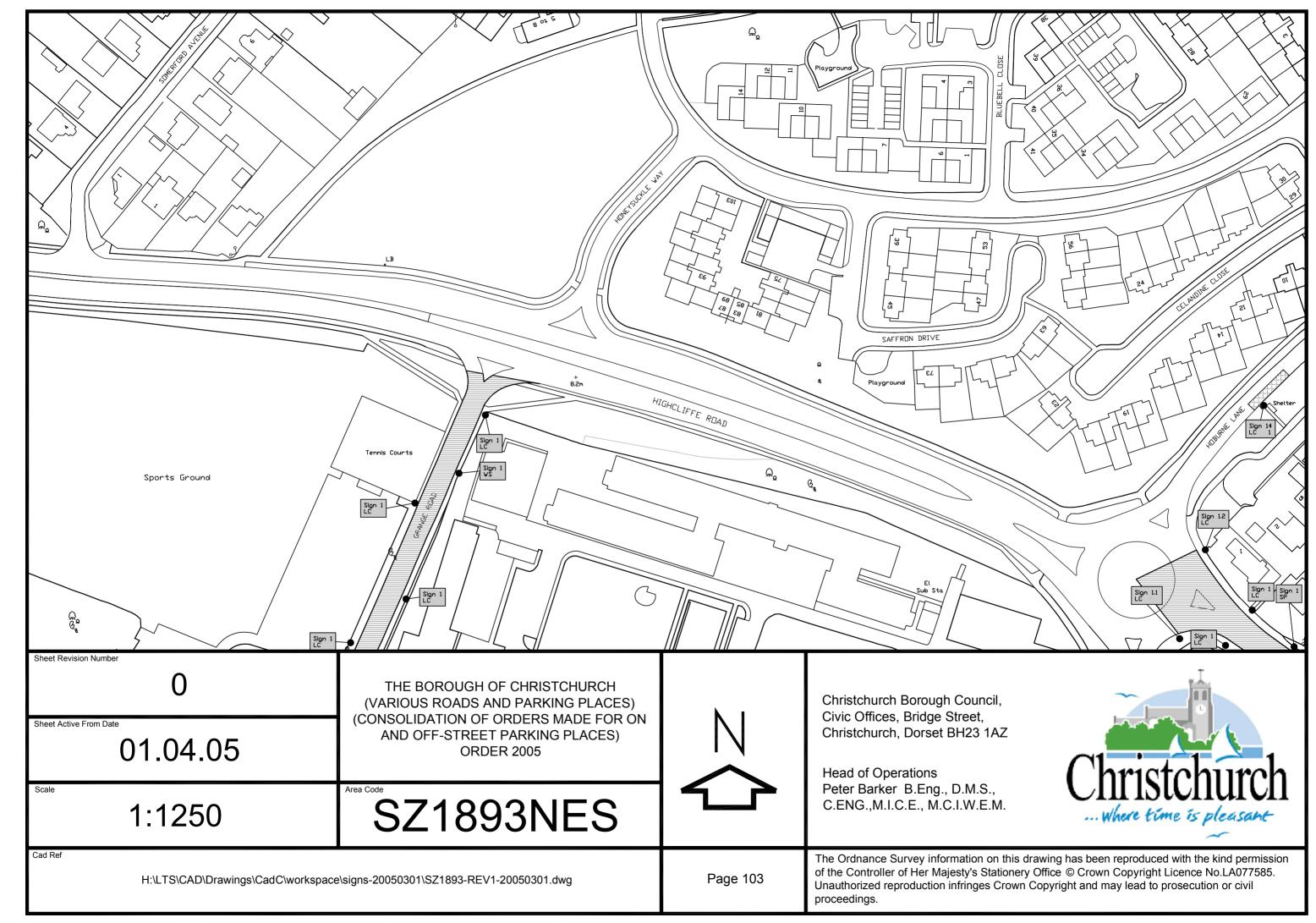


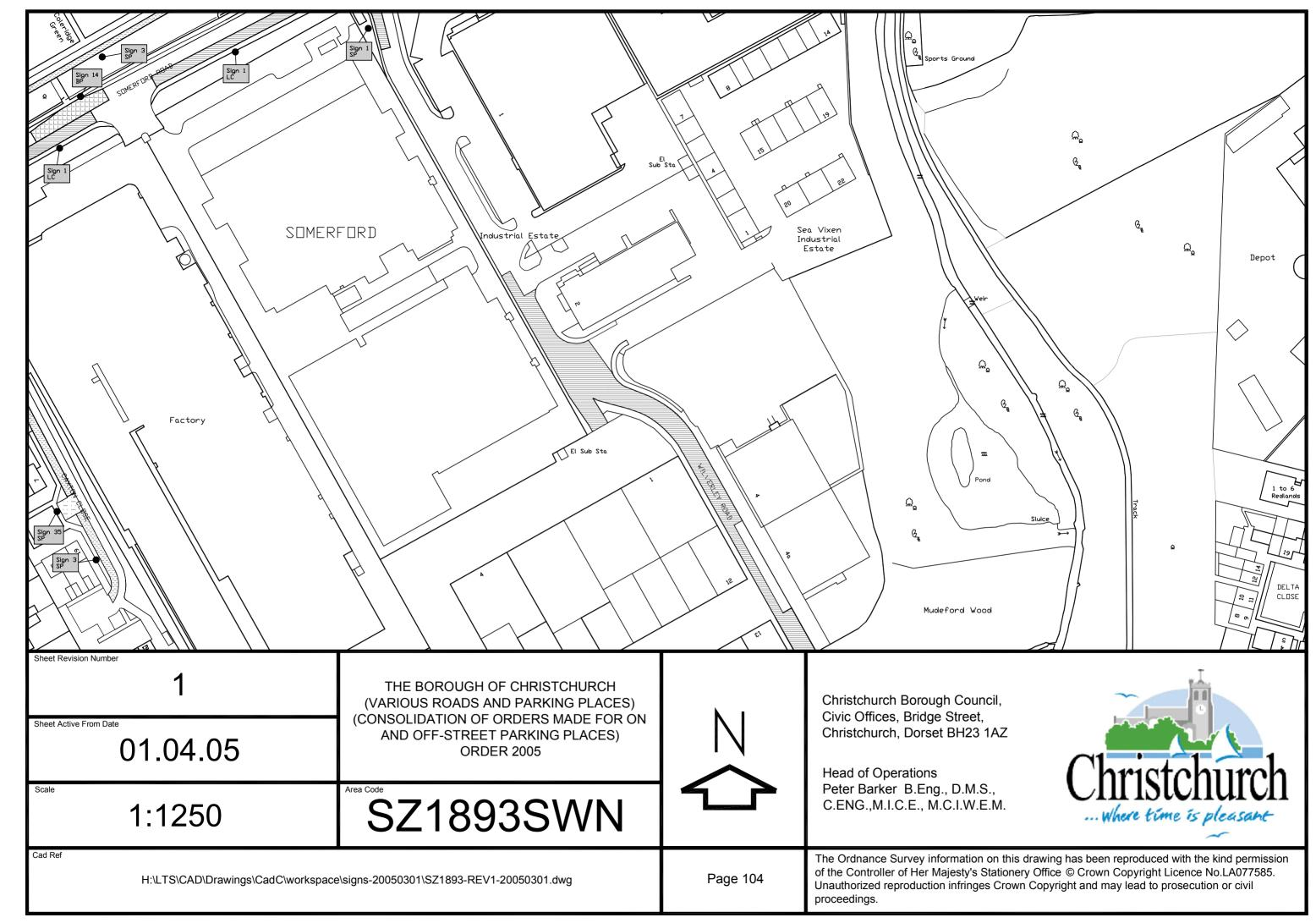


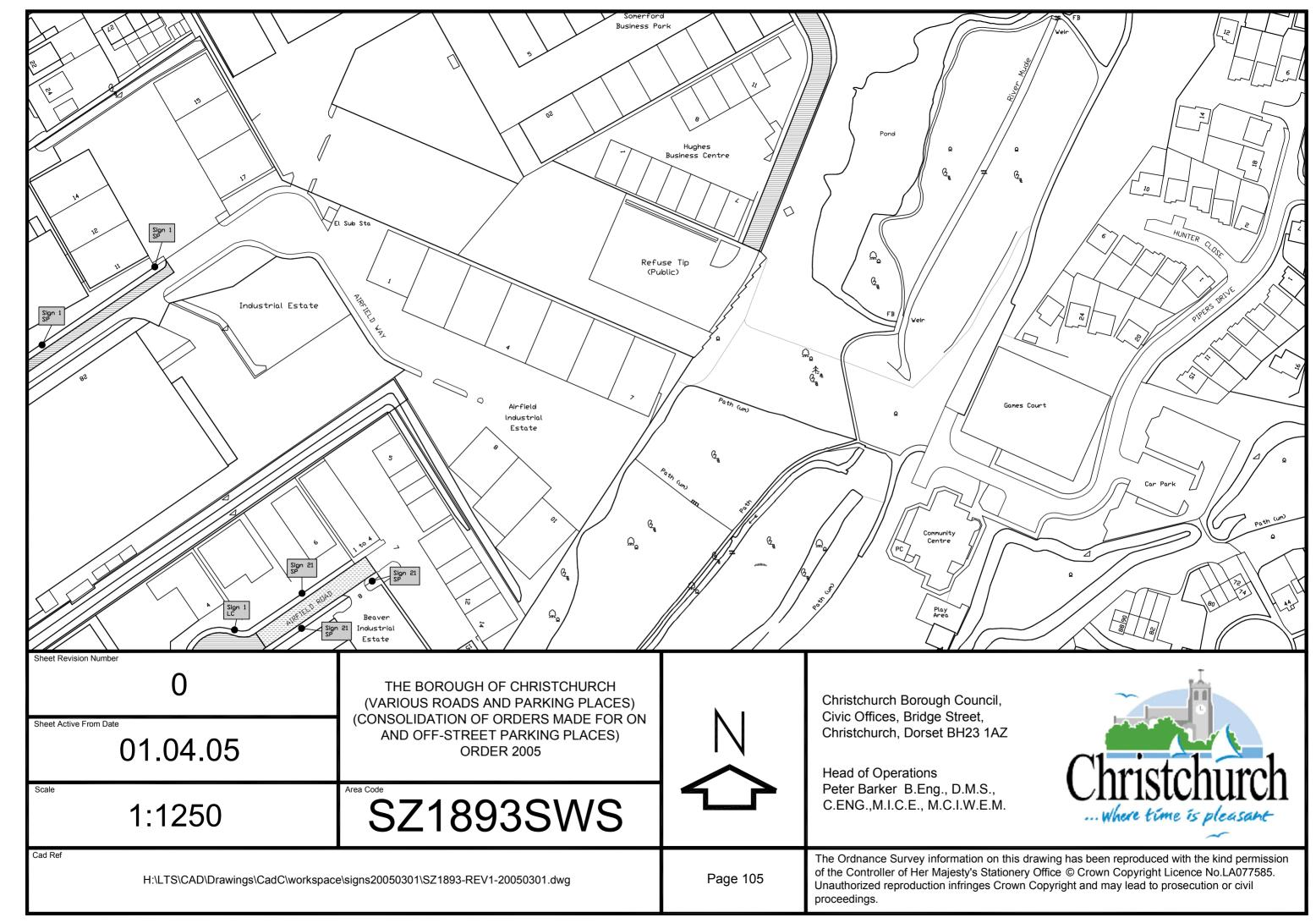


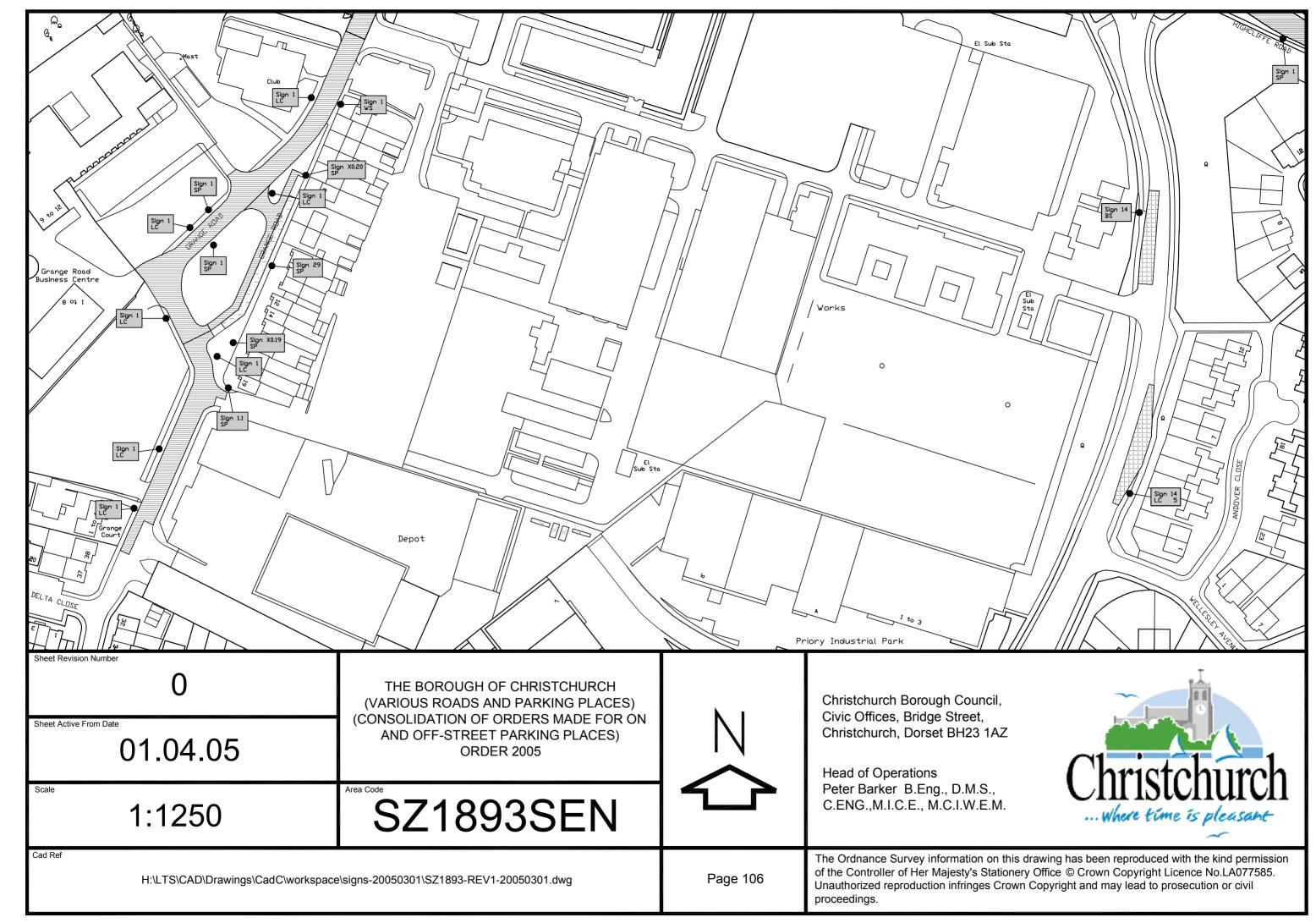


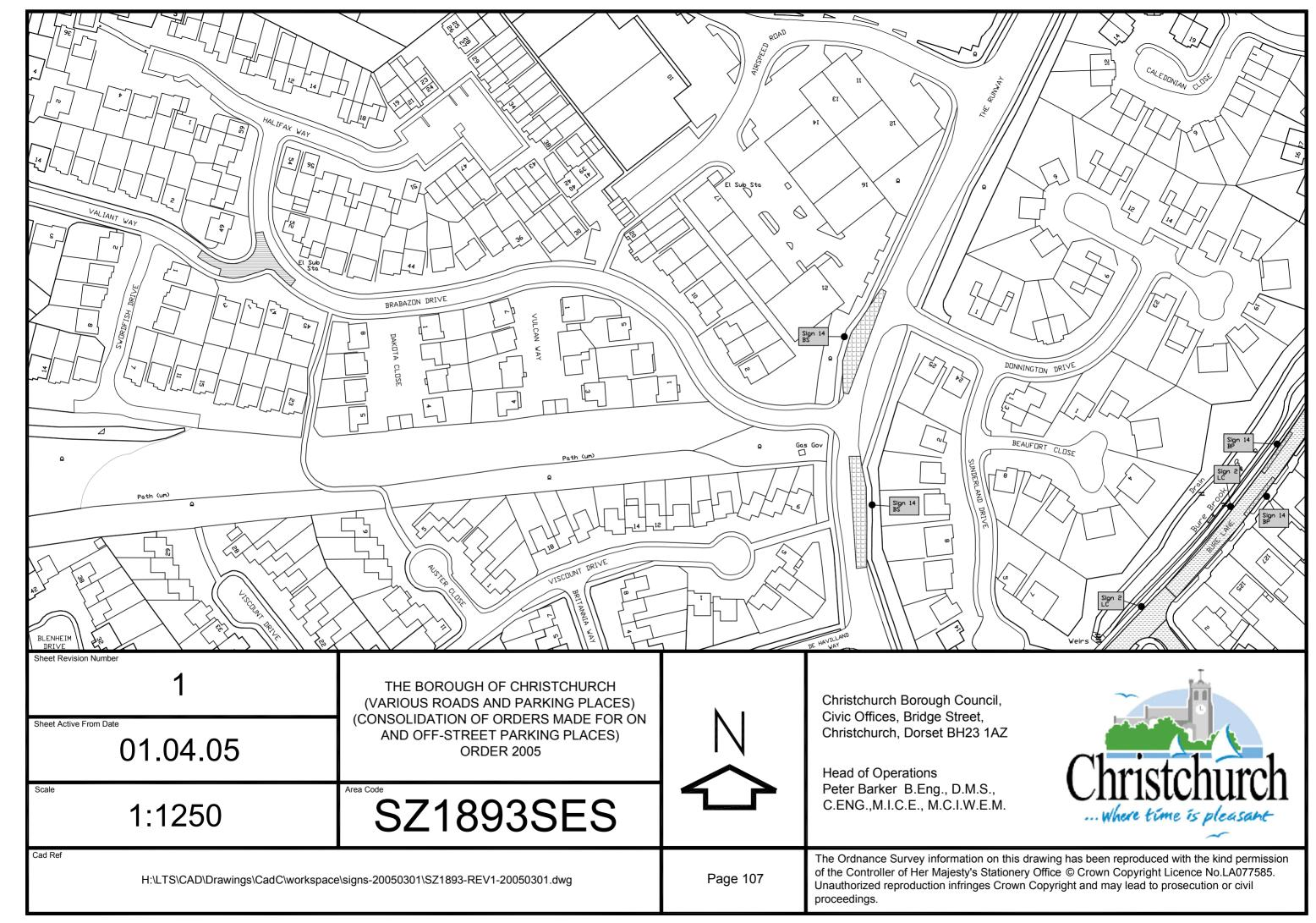


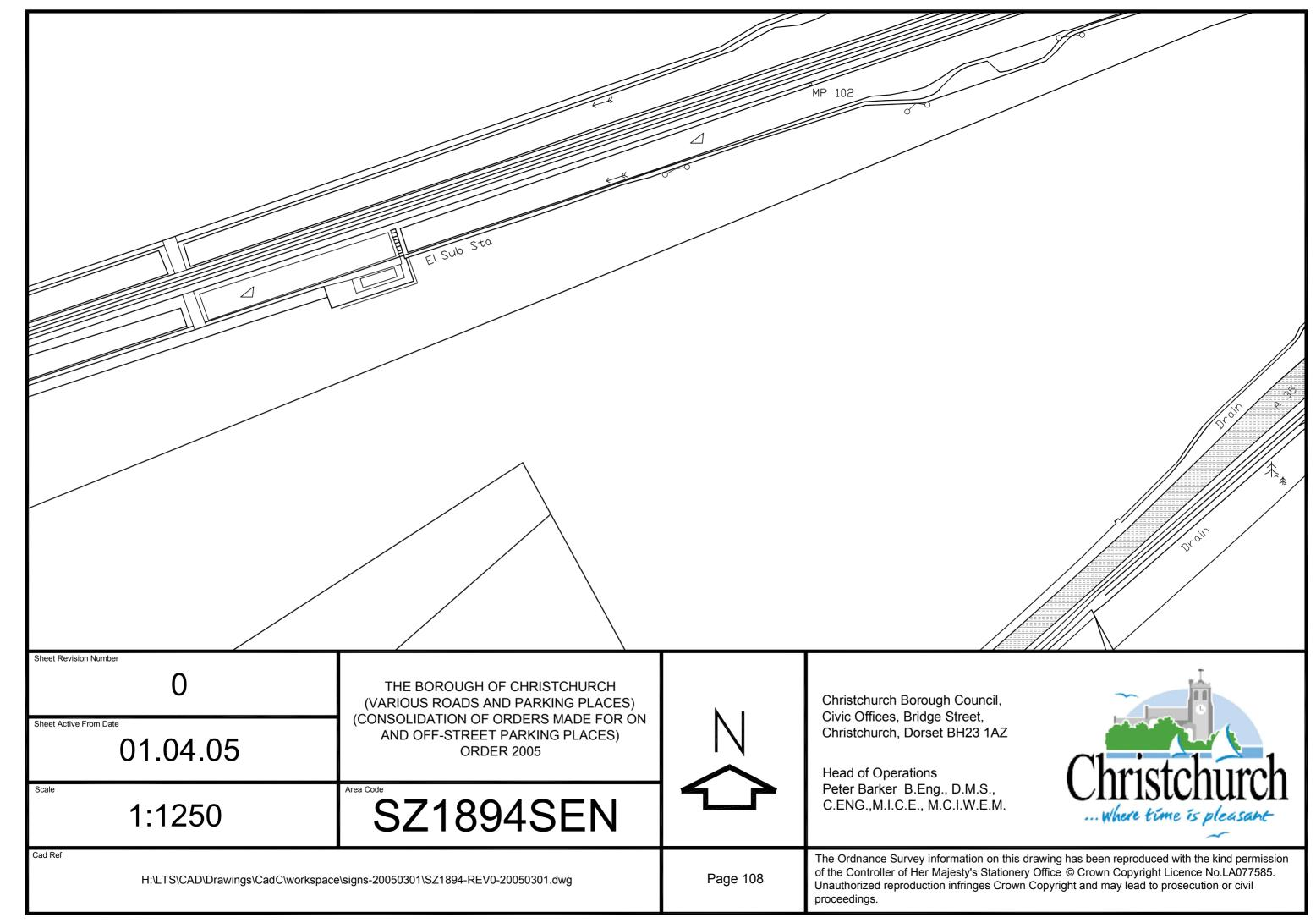


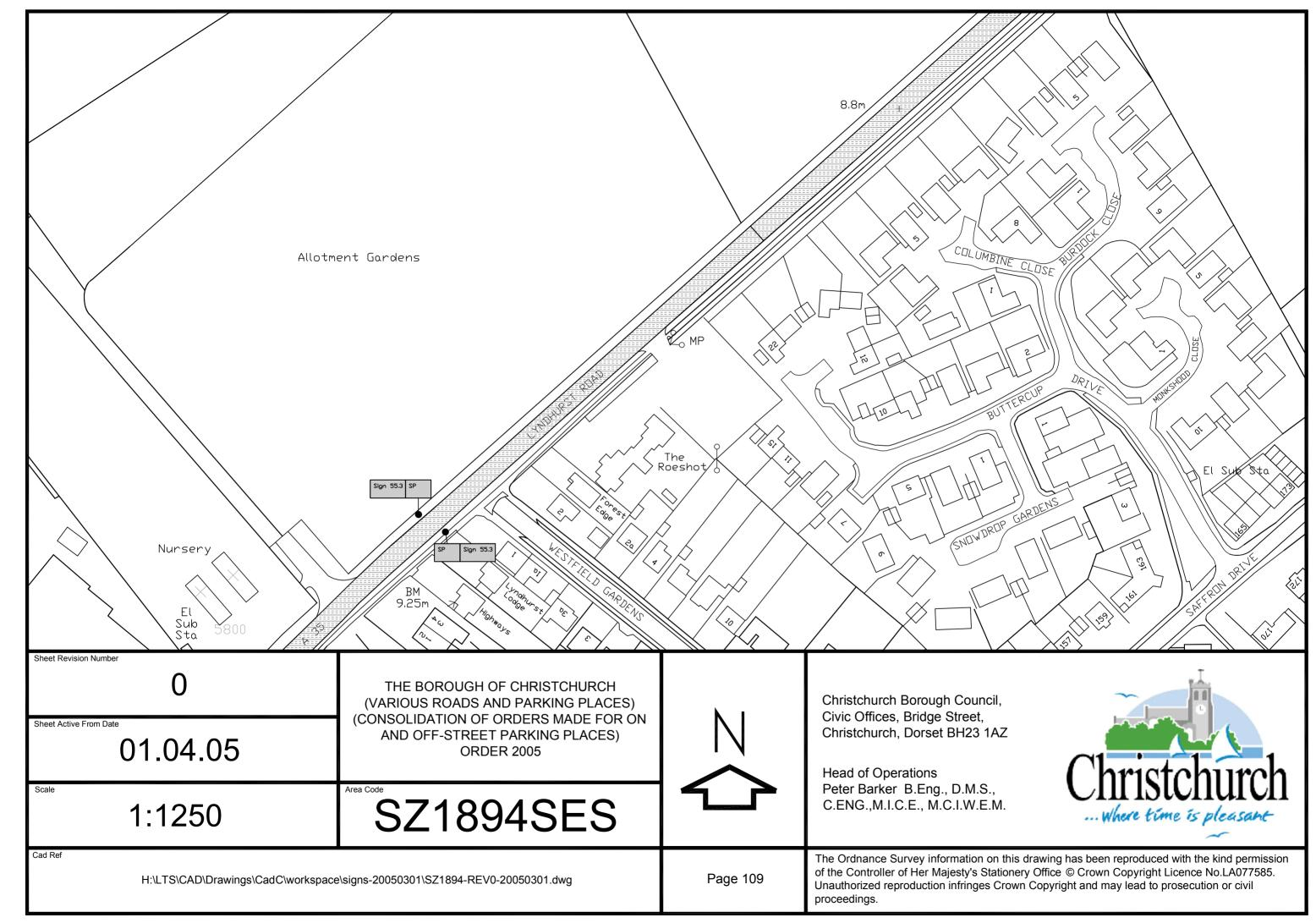


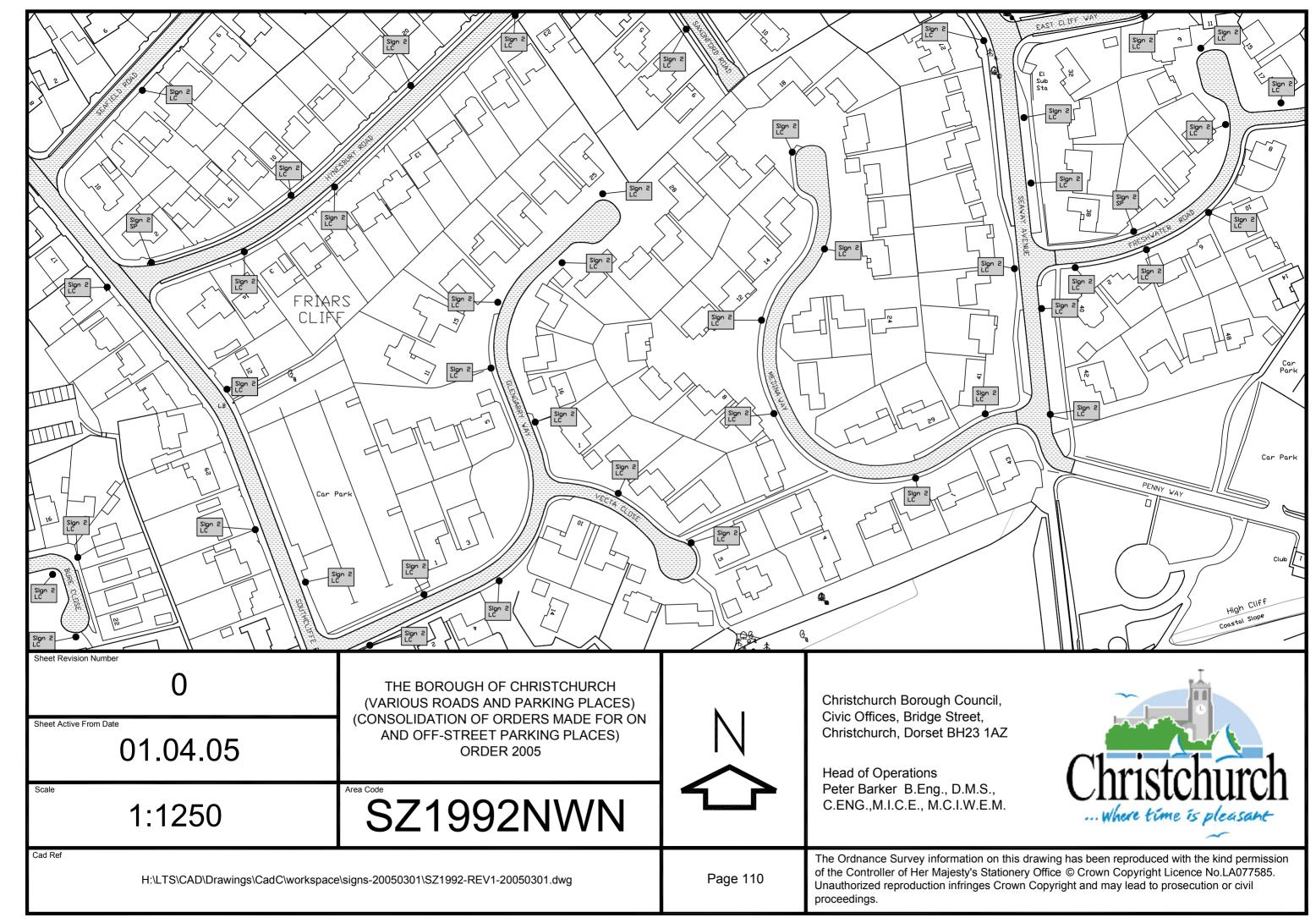


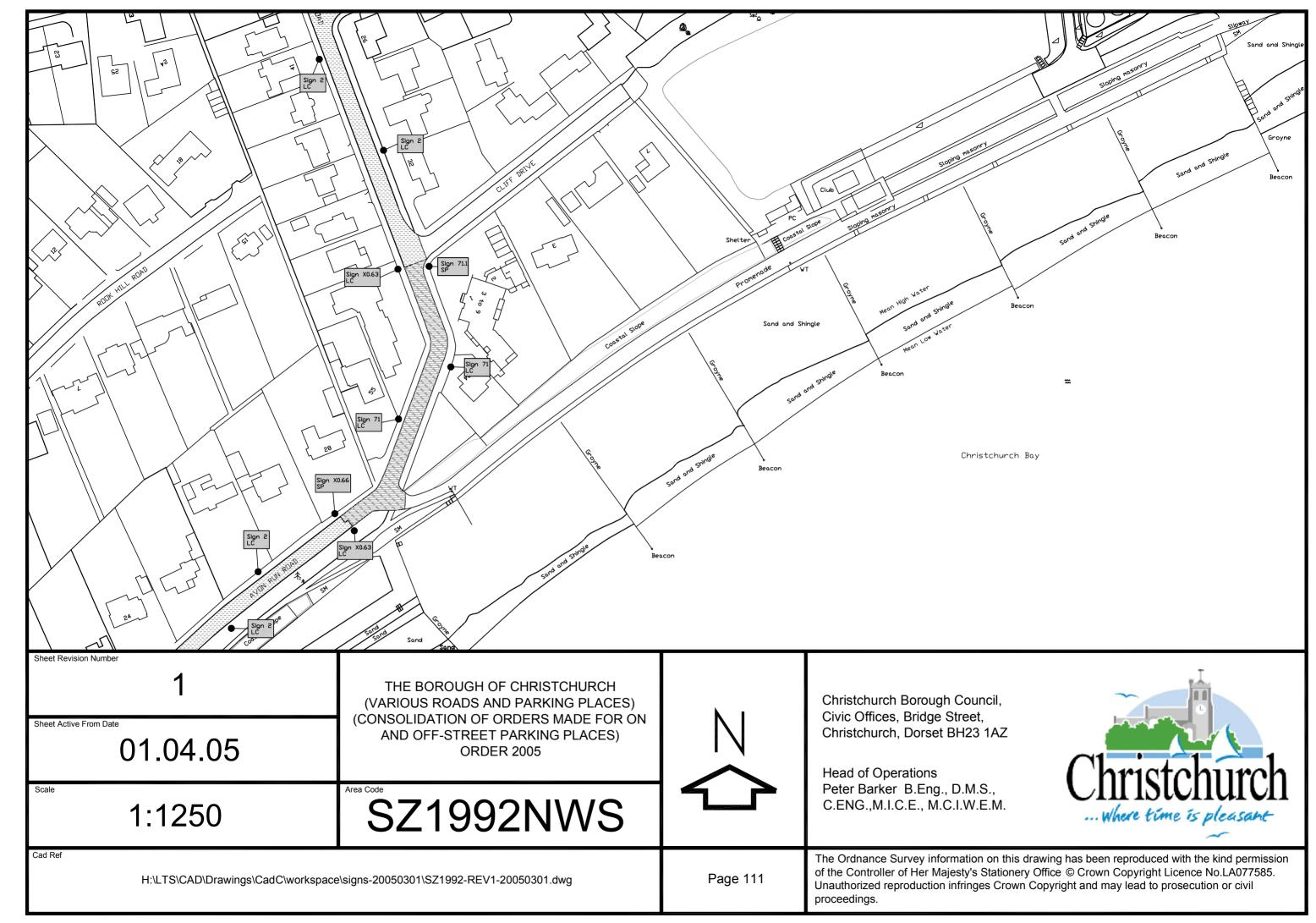


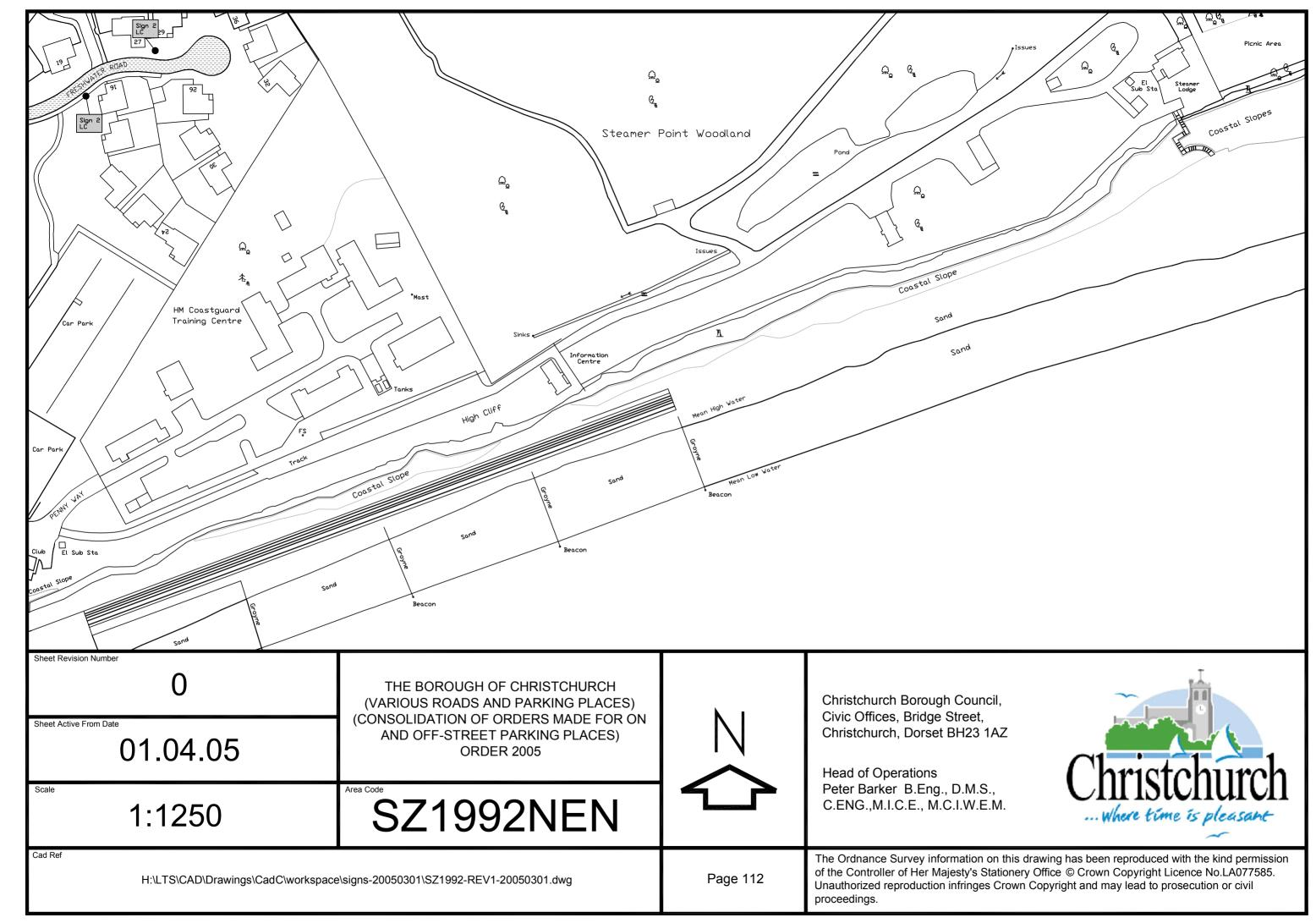


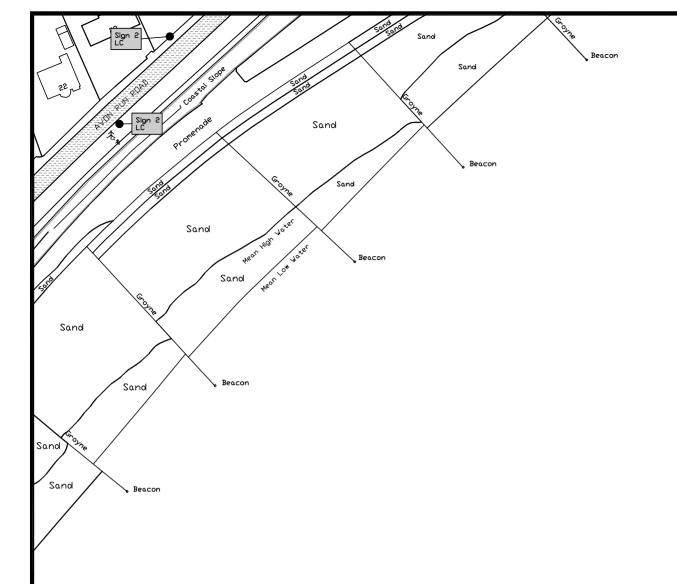












Christchurch Bay

Sheet Active From Date

O1.04.05

Scale

1:1250

THE BOROUGH OF CHRISTCHURCH (VARIOUS ROADS AND PARKING PLACES) (CONSOLIDATION OF ORDERS MADE FOR ON AND OFF-STREET PARKING PLACES) ORDER 2005

Area Code

SZ1992SWN

Cad Ref



Christchurch Borough Council, Civic Offices, Bridge Street, Christchurch, Dorset BH23 1AZ

Head of Operations
Peter Barker B.Eng., D.M.S.,
C.ENG.,M.I.C.E., M.C.I.W.E.M.



 $H: LTS \ CAD \ Drawings \ CadC \ workspace \ signs-20050301 \ SZ1992-REV1-20050301. dwg$

Page 113

The Ordnance Survey information on this drawing has been reproduced with the kind permission of the Controller of Her Majesty's Stationery Office © Crown Copyright Licence No.LA077585. Unauthorized reproduction infringes Crown Copyright and may lead to prosecution or civil proceedings.

